III. NEW BUSINESS

D. The request of Point of View Condominium (Owner), for property located at 75 Salter Street #1 whereas relief is needed to relocate the existing residential structure landward of the highwater mark which requires the following: 1) Variance from Section 10.211 and Section 10.531 to allow the following: a) a 2' front yard where 30' is required, b) a 2' side yard where 30' is required; 2) Variance from Section 10.321 to allow a lawful nonconforming structure to be extended, reconstructed or enlarged without conforming to the requirements of the ordinance; 3) Variance from Section 10.516.40 to allow a heating vent to project 1' into the required side yard. Said property is located on Assessor Map 102 Lot 32-1 and lies within the Waterfront Business (WB) and Historic District. (LU-23-83)

	Existing	Proposed	Permitted / Required	
Land Use:	Two Single Family Condominium units	1*	Primarily residential	
Lot area (sq. ft.):	11,327	11,327	20,000	min.
Lot Area per Dwelling Unit (sq. ft.):	5,663.5	5,663.5	NR	min.
Street Frontage (ft.):	67	67	100	min.
Lot depth (ft.)	>100	>100	100	min.
Front Yard (ft.):	2	2	30	min.
Left Yard (ft.):	1.8	1.8	30	min.
Right Yard (ft.):	-5.6	2	30	min.
Rear Yard (ft.):	18	18	20	min.
Height (ft.):	<35	<35	35	max.
Building Coverage (%):	26	27	30	max.
Open Space Coverage (%):	52	53.5	20	min.
<u>Parking</u>	>3	>3	3	
Estimated Age of Structure:	1991	Variance request(s) shown in red.		

Existing & Proposed Conditions

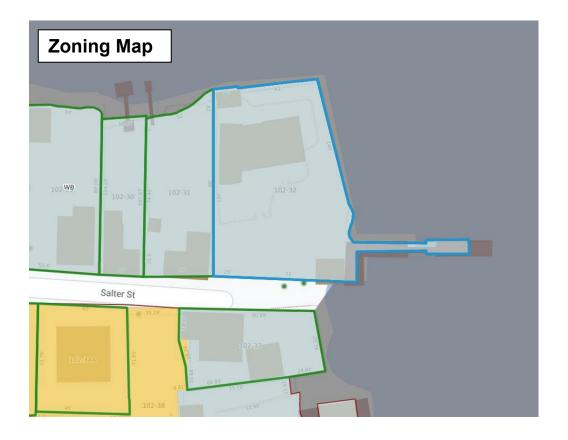
*to allow a nonconforming structure to be extended, reconstructed, or enlarged.

Other Permits/Approvals Required

- Certificate of Approval Historic District Commission
- Building Permit

Neighborhood Context





Previous Board of Adjustment Actions

<u>April 17, 1990</u> – The Board **granted** variances to allow the following: 1) development of a lot with 96' of frontage and 10,700 s.f. in area where 100' and 20,000 s.f. respectively are required; 2) the construction of a two story infill addition between the existing dwelling on lot 32 and that on lot 32A, creating one dwelling unit on a new lot having 96' frontage and being 10,700 s.f. in area; 3) two non-conforming dwellings to be combined and enlarged creating one non-conforming dwelling in a district where dwellings are not permitted increasing the extent of a non-conforming use of structure or land; 4a) a 19.2' rear yard for the infill addition where 20' was required; and 4b) 8.2', 15.5' and 17' left yards where 20' was required. The Board **denied** request 4c) to allow a proposed enclosed staircase to be constructed with a 0' front yard where 20' was required.

<u>September 18, 1990</u> – The Board **granted** a request to appeal a decision (denial) of the Historic District Commission to be heard on October 16, 1990.

<u>December 18, 1990</u> – The Board **granted** the appeal to overturn the decision made by the Historic District Commission at their July 25, 1990 meeting. (**after** a request to postpone a hearing in November and applicant working separately with HDC that ultimately issued a Certificate of Approval.)

<u>December 18, 1990</u> – As noted in a separate letter of decision, the Board **denied** a variance to allow a 14.5' x 17' addition to a single-family dwelling with a 2.3' side yard where 20' was required.

<u>December 18, 2018</u> – The Board **granted** the use of an existing structure as a dwelling unit, relocating stairs, and adding a dormer and two 19± s.f. entrance overhangs. Variances and/or Special Exceptions necessary to grant the required relief from the Zoning Ordinance including the following variances:

a) from Section 10.321 to allow a lawful nonconforming structure to be extended, reconstructed or enlarged without conforming to the requirements of the ordinance;

b) from Section 10.440, Use #1.10 to allow a single-family dwelling where the use is not allowed in this district; and variances from Section 10.311 and Section 10.531 to allow the following:

- c) a lot area of 11,327± s.f. where 20,000 s.f. is required;
- d) 67'± of continuous street frontage where 100' is required;
- e) a 4.1 '± front yard where 30' is required; and
- f) a 0'± side yard where 30' is required.

Planning Department Comments

The applicant is requesting relief necessary to relocate the existing two-story dwelling unit, as previously authorized by the Board in 2018. The building is currently located approximately 5.6 feet over the Piscataqua River and must be relocated back over the land in order to comply with a settlement with NHDES to remedy an alleged violation of RSA 482-A:26. The applicant requests that the Board re-affirm the prior grant of variances from December 2018. The applicant received a building permit within the required two year period to vest the prior

approvals and therefore staff does not believe that re-affirmation is required. The applicant requests relief from three additional requirements to move forward with the renovation and restoration of the building for residential use, as follows:

- 1) Variance from Section 10.211 and Section 10.531 to allow the following:
 - a) a 2' front yard where 30' is required,
 - b) a 2' side yard where 30' is required; and

2) Variance from Section 10.321 to allow a lawful nonconforming structure to be extended, reconstructed or enlarged without conforming to the requirements of the ordinance; and

3) Variance from Section 10.516.40 to allow a heating vent to project 1' into the required side yard.

The applicant's request for a variance from Section 10.516.40 to allow a heating vent to project 1' into the required side yard is not applicable in the Waterfront Business (WB) District and staff does not recommend any relief is needed for this request.

Variance Review Criteria

This application must meet all five of the statutory tests for a **variance** (see Section 10.233 of the Zoning Ordinance):

- 1. Granting the variance would not be contrary to the public interest.
- 2. Granting the variance would observe the spirit of the Ordinance.
- 3. Granting the variance would do substantial justice.
- 4. Granting the variance would not diminish the values of surrounding properties.
- 5. The "unnecessary hardship" test:

(a) The property has <u>special conditions</u> that distinguish it from other properties in the area. **AND**

(b) <u>Owing to these special conditions</u>, a fair and substantial relationship does not exist between the general public purposes of the Ordinance provision and the specific application of that provision to the property; and the proposed use is a reasonable one. *OR*

<u>Owing to these special conditions</u>, the property cannot be reasonably used in strict conformance with the Ordinance, and a variance is therefore necessary to enable a reasonable use of it.

10.235 Certain Representations Deemed Conditions

Representations made at public hearings or materials submitted to the Board by an applicant for a special exception or variance concerning features of proposed buildings, structures, parking or uses which are subject to regulations pursuant to Subsection 10.232 or 10.233 shall be deemed conditions upon such special exception or variance.



INSIGHT MATTERS

James J. Steinkrauss Of Counsel Attorney-At-Law jjs@rathlaw.com Please reply to: Concord Office

May 31, 2023

VIA HAND DELIVERY & ELECTRONIC MAIL

Phyllis Eldridge, Chair Portsmouth Zoning Board of Adjustment Municipal Complex 1 Junkins Avenue Portsmouth, NH 03801

RE: 57 Salter Street – Tax Map 102, Lot 32, Unit 2

Dear Chair Eldridge and Members of the Zoning Board of Adjustment:

I am writing on behalf and in support of Margot Thompson for variance relief necessary to relocate the existing two-story ± 680 square foot (s.f.) building and to allow for the use of the building as a dwelling unit, as previously authorized by the Zoning Board of Adjustment on December 18, 2018. The building is currently located approximately 5.6 feet over the Piscataqua River and must be relocated back over the land in accordance with a settlement with the New Hampshire Department of Environmental Protection ("<u>NHDES</u>") to remedy an alleged violation of RSA 482-A:26. The City of Portsmouth (the "<u>City</u>") previously applied to NHDES for an urbanized shoreland exemption to NHDES that was granted on September 2, 2022, providing the lot relief and exemption from the Shoreland Water Quality Protection Act (RSA 483-B). A copy of a letter from the NHDES dated May 15, 2023, is attached hereto in support of this application for variance relief that no additional wetlands permits or approvals are required.

Mrs. Thompson's property is the fifth (and last) house on the north side of Salter Street. It is shown on City of Portsmouth Tax Map 102 as Lot 32 and has a lot area of 11,327 s.f. It has 67 linear feet of frontage on the north side of Salter Street and is 122 feet deep.¹ In the northwest

One Capital Plaza Concord, NH 03302-1500 ▼ (603) 226-2600 ▼ (603) 226-2700 20 Trafalgar Square Suite 307 Nashua, NH 03063 ▼ (603) 889-9952 ₣ (603) 595-7489 120 Water Street 2nd Floor Boston, MA 02109 ▼ (617) 523-8080 ▼ (603) 226-2700 26 State Street Suite 9 Montpelier, VT 05602 τ (802) 552-4037 ϝ (603) 226-2700 1855 Elm Street Manchester NH 03104 τ (603) 226-2600

¹ The Tax Map indicates a lot area of 10,715 s.f. with 96 feet of frontage. The survey plan prepared by AMBIT Engineering dated November 28, 2018 identifies a lot area of \pm 11,327 s.f. and 67.0 feet of frontage on Salter Street.



corner of the lot is a 90 s.f. shed that is believed to date to the early 1800s, while in the southeast corner of the lot is a structure with a \pm 340 s.f. footprint which has plumbing and heating allowing it to be used as a year-round office. Mrs. Thompson previously requested variance relief from Article 3, Section 10.321 Expansion of Nonconforming Structure, Article 4, Section 10.440 Single Family Dwelling, Article 5, Section 10.531 Lot Area, and Article 5, Section 10.531 Continuous Street Frontage, all of which was granted by the Zoning Board of Adjustment (the "<u>Board</u>") on December 18, 2018. Mrs. Thompson applied for and the City issued Building Permit No. 35,117 on August 20, 2019, that perfected the grant of variances by the Board under Article 2, Section 10.236 for renovation and use of the year-round structure, including the variance relief. A copy of the building permit, Board meeting minutes and action sheet are attached for your review. Mrs. Thompson, to the extent required, requests similar variance relief as granted in 2018, with requests for relief from three (3) additional requirements.

To move forward with renovation and restoration of the building, Mrs. Thompson must relocate the existing building back approximately 7.6 feet so it is no longer situated over the Piscataqua River. Relocation of this existing building, in compliance with the terms of a settlement with NHDES, will allow Mrs. Thompson to complete renovations and utilize the building as a primary dwelling. Absent a grant of variance and building permit for relocation of the property, Mrs. Thompson will not be able to use it as a primary residence and will not be able to resolve their dispute with NHDES without further hardship. The residential use once the building is relocated is consistent with the relief previously sought and granted by the Zoning Board of Adjustments. Therefore, Mrs. Thompson respectfully requests the following variance relief:

1. <u>Article 5, Section 10.531, Lot Area</u>: The lot has 11,327 s.f. of lot area but, since a lot area of 20,000 s.f. is required in the Waterfront Business District, relief is sought. (Previously granted December 18, 2018).

2. <u>Article 5, Section 10.531, Continuous Street Frontage</u>: One hundred linear feet (100') of continuous frontage is required in the Waterfront Business District while this particular lot has only 67 linear feet, therefore relief is sought. (Previously granted December 18, 2018).

3. <u>Article 5, Section 10.531, Front Yard</u>: Thirty feet (30') of front yard is required in the Waterfront Business District while this particular lot has approximately two feet (\pm 2'), and approximately two feet (\pm 2') will be provided upon relocation of the building, relief is sought.



4. <u>Article 5, Section 10.531, Side Yard</u>: Thirty feet (30') of side yard is required in the Waterfront Business District while this particular lot currently has negative 5.6 feet (-5.6') existing and the side yard proposed upon relocation of the building is two feet (2'), therefore relief is sought.

5. <u>Article 5, Section 10.516.40, Projections into Required Yards</u>: While not technically applicable to the Waterfront Business District, the Ordinance allows the projections of building elements into required yards and the relocated building would project a heating vent approximately twelve inches (12") on the side of the building into the required side yard to which relief is sought above; therefore, relief is requested for placement of the side heating vent.

6. <u>Article 3, Section 10.321, Expansion of Nonconforming Structure</u>: The structure for which dwelling unit status is sought is located within the existing setback, and relocation of the building will not increase the volume over and above the work previously constructed under Building Permit 35117. To the extent relocation of the building technically expands the nonconformity, relief is sought. (Previously granted December 18, 2018).

7. <u>Article 4, Section 10.440, Single Family Dwelling</u>: Single family dwellings are not a permitted use in the Waterfront Business District, and since variance relief is necessary to convert this structure to a residential use, relief is sought. (Previously granted December 18, 2018).

<u>Property History</u>:

The property was previously owned by Roger and Susan Gagnon, who acquired the property at the easterly end of Salter Street from Roger's parents on May 21, 1971.² The property was shown on the 1979 Tax Maps as consisting of two separate lots. Lot 32 consisted of 7,450 s.f. of lot area and 71' of frontage and included a large residential structure and the smaller structure in the southeast corner of the lot, for which the variance relief sought to relocate this dwelling unit is requested. The Tax Map also identified Lot 32A consisting of 3,250 s.f. of lot area and 25' of frontage. This lot included a single-family home and the \pm 90 s.f. shed along the northwest boundary along the waterfront. The 1974 City Directory shows Roger Gagnon residing at 57

² Rockingham County Registry of Deeds (RCRD) Book 2070, Page 291.



Salter Street, while the home next door at 55 Salter was shown as being occupied by Donna Donnell. Roger Gagnon operated a wooden lobster trap manufacturing business and built and repaired fiberglass boats on this property in the 1970s. A 1980 revision of the Tax Maps shows the present configuration of the lot with two typically sized residential structures, as well as the "out-buildings" at the northwest and southeast corners of the lot.

Margot and Edward Thompson purchased the property (including both residential structures and the outbuildings) from Roger and Susan Gagnon by deed dated November 1, 1990.³ In 1990 and 1992, the Thompsons obtained approvals from the City and enlarged the more easterly structure and joined it to the structure previously listed as 55 Salter St., creating a single-family home where two separate single-family homes previously existed. Edward Thompson transferred the property to Margot Thompson by deed dated December 11, 1992.⁴

In November 2018, Mrs. Thompson submitted an application to the Board to renovate the \pm 680 s.f. building to convert it to residential use. The renovation included the relocation of stairs to the second level, the addition of a dormer and two 19 s.f. entrance overhangs, and a change of use for the building from Waterfront Business to Residential Use. On December 18, 2018, the Board approved the application for these changes including the change in use to residential, as well as the additional variance relief cited above. Building Permit No. 35117 was issued by the City on August 20, 2019 to commence the renovations of the property so that Mrs. Thompson could utilize the building as a primary residence. Mrs. Thompsons also received two wetlands permits issued by NHDES for the proposed renovations to the property in July 2019 (NHDES File No. 2019-01730) and July 2020 (NHDES File No. 2020-01252).

On September 29, 2020, Mrs. Thompson filed a Declaration of Condominium⁵ for the Point of View Condominium Association, as well as Condominium Site and Floor Plans⁶ for the property at 57 Salter Street. The Declaration and Site Plans establish two condominium units, Unit 1 consisting of the subject building noted as #75 and Unit 2 being the building noted as #57. The common areas include the docks, a portion of the driveway and roadway access, as well as access to the docks and common utility rights. As stated above, the City treats this property as one parcel with two buildings, not as two separate parcels or newly created subdivided parcels. On October 1, 2020, Mrs. Thompson sold Unit 2 of the Condominium (the larger residential

³ RCRD Book 2875, Page 707.

⁴ RCRD Book 2959, Page 811.

⁵ RCRD Book 6171, Page 992

⁶ RCRD Plan Document No. 42392.



structure and surrounding property) to Daniel and Kristin Posternak.⁷ Mrs. Thompson retained ownership of Unit 1 and ownership in common of the Condominium common property.

The subject property and building at 75 Salter Street are described as Unit 1 of the Point of View Condominium Association by Declaration of Condominium. Mrs. Thompson's conversion of Unit 1 to a home for her and her husband is part of an overarching retirement plan whereby the Thompsons would create the 2-unit condominium, sell their Unit 2 larger residence, downsize their residence into the Unit 1 structure, and use the proceeds from the sale of Unit 2 for the renovations to Unit 1 and their retirement. The Thompsons planned to live in the same neighborhood in Portsmouth where they raised three children, and have many friends and neighbors which they have cultivated over the past 40 years. The Thompsons are active fundraisers for the community and participated in local non-profits, including service on the boards of the Strawberry Banke and Portsmouth Children's Museum.

In April 2021, while in the middle of the construction renovations, the Thompsons were informed by NHDES that they were in violation of the Wetlands Act (RSA 482-A) and Shoreland Water Quality Protection Act (RSA 483-B) related to their conversion of the building to residential use. On August 20, 2021, NHDES issued an Administrative Order that stopped all work, alleging a violation of the Wetlands Act because the residence (Unit 1) was located over State waters. The Administrative Order also alleged violations of the Shoreland Protection Act because the residence was located within 50 feet of the shoreline and the two-unit condominium violated the minimum shorefront requirements.

The Thompsons filed a Notice of Appeal in September 2021 with the Wetlands Council which was accepted. In April 2022, the Thompsons petitioned the City of Portsmouth for an Urbanized Shoreland Exemption to exempt the property from the Shoreland Water Quality Protection Act's requirement for a 50-foot setback for a primary residence as well as the minimum shorefront requirements for the two-Unit Condominium. The April 2022 petition proposed allowing the Thompsons to pull the structure back 7.6 feet so it is no longer over water, eliminating any Wetlands Act violations. The City Council approved this petition and filed the application on July 11, 2022. NHDES granted the application for Urbanized Shoreland Exemption on September 2, 2022 for 57 Salter Street, Lot 32 on Tax Map 102. A copy of the exemption is attached for your review. On May 12, 2023, the Thompsons executed a settlement with NHDES to relocate the building to resolve the Wetlands Act issues and to resolve the appeal which is currently stayed pending completion of the settlement terms.

⁷ RCRD Book 6172, Page 1975.



Variance Relief Sought from the Art. 5, Section 10.531 Requirements:

Variance relief is sought from the Lot Area, Frontage, Front Yard, and Side Area requirements contained in Article 5, Section 10.531 of the Ordinance. The minimum shorefront requirements under the Shoreland Protection Act require 150 feet of frontage for each residential lot. However, the September 2, 2022 grant of Urbanized Shoreland Exemption from NHDES removed this requirement.

There are thirty-two (32) lots east of Marcy Street with frontage on Salter Street, Pray, Partridge, Walden and Holmes Court. Thirteen (13) of these lots are zoned Waterfront Business (WB) while eighteen (18) are zoned General Residence B (GRB). In the WB District, the minimum lot area requirement is 20,000 s.f., while the GRB District has a minimum lot area of 5,000 s.f. The median size lot in the neighborhood is 5,161 s.f. and the median size lot in the WB District is 6,316 s.f. The lot at 57 Salter Street, Lot 32, Tax Map 102 is \pm 11,327 s.f. and is twice the size of the median sized lot in the general neighborhood. Pursuant to the Condominium Plans (as cited above), Mrs. Thompson's Unit 1 contains approximately 2,370 s.f.

The frontage requirement in the WB District is 100 linear feet, while the frontage requirement in the GRB District is 80 linear feet. The lot at 57 Salter Street, Lot 32, Tax Map 102 has 67 linear feet of frontage.

<u>The Property Satisfies the Requirements of Art. 2, Section 10.233.20 of the Ordinance for the Board to Grant Variance Relief:</u>

(1) The granting of the variance will not be contrary to the public interest.

The relocation of the building approximately \pm 7.6' from its current location and granting variances from area, frontage, front yard, and side yard requirements for the WB District will not be contrary to public interest because Mrs. Thompson will be able to complete the renovation of the building, utilize it as her primary residence, and resolve outstanding legal dispute with NHDES. The modifications as approved by the City and NHDES will reduce any impacts to stormwater runoff to adjacent properties and roadways and not result in any change or alteration to the essential character of the neighborhood. This property previously had two full sized residential buildings and the outbuildings for over 150 years. The granting of the requested variances is not contrary to public interest.



To be contrary to public interest or injurious to public rights of others, a variance must unduly and in a marked degree conflict with the Ordinance such that it violates the "basic zoning objectives" of the Ordinance. See *Chester Rod & Gun Club v. Town of Chester*, 152 N.H. 577, 581 (2005), and *Harborside Associates v. Parade Residence Hotel*, *LLC*, 162 N.H. 508 (2011). In *Chester*, the Court found that a variance would violate the basic zoning objections if it would alter the essential character of the neighborhood or threaten the public health, safety or welfare. See *Id*. In this case, a grant of variance relief will not alter the character of the neighborhood by moving a building that has existed in the neighborhood and will not impact public health, safety or welfare. In fact, relocating the building \pm 7.6' landward removes \pm 87 s.f. of covered river waterfront area, which may reduce any impacts upon the environment from any future residential use and makes the area more accessible to the public.

(2) The granting of the variance will not be contrary to the spirit of the Ordinance.

The area, frontage, front yard and side yard requirements are designed to create appropriate spacing of structures on lots to allow adequate air and light for each dwelling and to ensure spacing for fire safety purposes. Mrs. Thompson's building has been located on the site since at least 1963 and relocating the building \pm 7.6' will not change the appearance of the building or property, and it will not be located near any other structures. The property is surrounded by water on two sides, common condominium area, and a roadway.

The building will be relocated landward in the same plane so as not to move closer to the front property line. This will provide a \pm two-foot (2') side yard setback, which is an improvement over the current negative 5.6 foot (-5.6') side yard setback. Furthermore, providing a \pm two-foot (2') side yard setback allows for the construction of a structurally sound retaining wall system that protects both the public waters and the relocated structure.

Relocation of this building and variances for the setback and frontage requirements will not be contrary to the intent or spirit of the Ordinance. This Board has previously found relief was appropriate for the lot and frontage requirements in granting the change in use as residential; therefore, allowing Mrs. Thompson to relocate the building \pm 7.6' forward and granting variances so she can complete and utilize the building as a primary structure is consistent with the intent of the Ordinance and recent changes to allow accessory dwelling units.

(3) The granting of the requested relief will do substantial justice.



Granting the variances and relief requested will allow Mrs. Thompson to utilize her property fully as a primary residence. In determining whether the requirement for substantial justice is satisfied, the standard is whether there is any loss to the individual that is not outweighed by a gain to the general public. Denying the variance relief would prevent Mrs. Thompson from creating what is essentially an accessory dwelling unit, and would be a loss for the owner with no discernible gain to the public. In addition, the denial of relief would cause further impacts to Mrs. Thompson with regards to her pending appeal before the Wetlands Council resulting in additional legal fees, possible other remedial actions to restore the property, and result in further costs and losses. There are no gains to the public that would outweigh the losses incurred to date by Mrs. Thompson, in addition to the losses they would suffer further if variance relief is denied.

(4) The granting of the requested relief will not result in the diminution in value of surrounding properties.

The granting of relief from the lot area, frontage, front yard and side yard requirements of the Ordinance will have no effect on the surrounding property values because of the size and location of the Thompson property and the limited scope of the requested relief. This lot is located at the end of a dead-end street and both the lot and building, which is the subject of this application, are surrounded on two sides by water. Prior construction of the small dormer on the south side of the structure, addition of the exterior door overhang, stairway relocation, as well as the planned relocation of the building and addition of a side vent allowing for proper heating inside the unit will enhance the attractiveness of this unit. In addition, upon relocation of the building and completion of renovations, the completed conversion of this building from office space (which would increase traffic uses) to a primary residence consistent with the majority of buildings in the neighborhood should also enhance the value of surrounding properties. Absent a variance relief, Mrs. Thompson would be forced to restore the building to its prior state and utilize it as either an office or event space which could detract from the value of surrounding properties.

(5) The literal enforcement of the provisions of the Ordinance would result in an unnecessary hardship.

Article 2, Section 10.233.30 of the Ordinance defines an "unnecessary hardship" as meeting both of the following conditions under 10.233.31, which is consistent with the variance criteria test set forth in RSA 674:33, I(b)(1):

Owing to special conditions of the property that distinguish it from other properties in the



> area, (a) no fair and substantial relationship exists between the general public purpose of the Ordinance provision and the specific application of the provision to the property; and (b) the proposed use is a reasonable one.

There are special conditions and attributes to the building and subject property that distinguish it from other properties in the area and WB District. As stated above, Unit 1 was formerly a commercial boat repair shop, later converted into an office and subsequently granted relief for conversion and use as a primary residence. The property and lot are currently located within the WB District which does not have minimum density requirements for residential uses (which are either grandfathered or allowed by variance). In this section of the densely populated South End of Portsmouth, the use of lot area, setback and frontage requirements help to encourage safety through proper spacing between buildings. The Thompson property is unique in that it is surrounded on two sides by water and there is not another principal structure within twenty feet (20') of Unit 1.

Moving the building back from over the water allows for the construction of a concrete seawall. The seawall will help protect the public waters from erosion and the potential for a catastrophic event with the building collapsing from any unstable condition beneath the current structure. The existing structure is within the 100-year flood zone, and relocating the building allows Mrs. Thompson to have a code-compliant home which is in the public interest. In this case, there is no fair and substantial relationship between the general public purposes of the Ordinance and the frontage and side setback requirements application for this property. The proposed use of this existing structure as a primary residence, once it is relocated, is both consistent with this Board's prior findings but also a reasonable one.

Relief from Use in the Waterfront Business District

Mrs. Thompson's property lies in the Waterfront Business (WB) District. While this zone is designated for marine-related uses along the waterfront, there are very limited number of locations where the permitted uses in this zone, such as Sanders Lobster Co, Inc. at 54 Pray Street. The remaining business operations in the WB District are accessed by a relatively busy roadway, have adequate parking, have a limited number of residential neighbors in close proximity, and do not require driving (or backing) up and down past a half dozen homes on very small streets to access the property for waterfront business purposes, such as Salter Street.



The uses permitted in the WB District are, at best, limited. The totality of those uses are as follows:

10.440.3.21	Primary or Secondary School
10.440.3.80	Municipally Operated Park and Related Activities
10.440.8.32	Marine Related Retail Sales
10.440.8.60	Fish Markets
10.440.12.12	Fish Boat Landings
10.440.12.13	Fish Boat Landing, I & Fish Boat Landing, II
10.440.12.21	Marinas with No Repair or Servicing or Fueling Utilities
10.440.12.22	Marinas with Repair, Servicing or Fueling Utilities (By Special Exception)
10.440.12.30	Repair of Commercial Marine Craft (By Special Exception)
10.440.12.40	Landside Support Facility for Commercial Passenger Vessels
10.440.14.22	Marine Dependent Research and Development
10.440.14.52	General Manufacturing - Marine Dependent
10.440.15.11	Utility Substations Essential to Service the Area in which they
	are Located (By Special Exception)
10.440.16.10	Wireless Telecommunications Facilities
10.440.16.11	Satellite Dishes (42 inches or less in diameter) building mounted.
10.440.16.12	Satellite Dishes (42 inches or less in diameter) ground mounted.
10.440.16.20	Satellite Dishes (exceeding 42 inches in diameter) building mounted. (By Special Exception)
10.440.16.	Satellite Dishes (exceeding 42 inches in diameter) ground
	mounted. (By Special Exception)
10.440.16.30	WHIP Antennas Not More than 30' in Height
10.440.18.10	Construction Trailers
10.440.18.21	Temporary Structures Up to 30 Days
10.440.18.22	Temporary Structures Up 31 to 90 Days (By Special Exception)
10.440.18.31	Manufactured Housing up to 180 Days
10.440.18.32	Manufactured Housing more than 180 Days (By Special Exception)
10.440.19.10	Accessory use to a permitted principal use, but not including outdoor storage.
10.440.19.30	Concession & Services Located within the Principal Building
10.440.20.10	Indoor Storage of Motor Vehicles as Accessory Use
10.440.20.20	Outdoor Storage of Registered Motor Vehicles



INSIGHT MATTERS

Chair Eldridge and Members of the Zoning Board of Adjustment May 31, 2023

10.440.20.31	Outdoor Storage of Boats – no more than one motorboat or
	sailboat longer than 12 feet.
10.440.20.31	Outdoor Storage of Boats – any number of motorboats or
	sailboats up to 12 feet, or hand-powered craft (canoe and
	kayaks) without length restrictions.
10.440.20.40	Outdoor Storage of Lobster Traps
10.440.20.62	Outdoor Storage of Marine Dependent Machinery or Equipment
	(By Specia Exception)

In *Belanger v. City of Nashua*, 121 N.H. 389, 393 (1981), the N.H. Supreme Court dealt with a zoning concept relevant to this case. In *Belanger*, a neighborhood in Nashua was zoned exclusively for residential purposes but, over the years, the neighborhood had gone through "substantial changes from the time it was originally zoned for single residences" and the Court ruled that the ZBA's denial of a real estate office was unreasonable.⁸ The Court additionally noted that municipalities have an obligation to have their Zoning Ordinances reflect current characteristics of the neighborhood.⁹

Salter Street has changed over the last 30 or 40 years. There has been tremendous residential investment on the entire street, and there is not a single permitted waterfront business use that would be appropriate anywhere on Salter Street.

The incompatibility of residential and permitted waterfront business uses was highlighted in a 1975 zoning case involving the very property which is the subject of this application: *Roger Gagnon v. City of Portsmouth*, Equity No. 1817-75. At the time, Mr. Gagnon was manufacturing lobster traps and building and repairing fiberglass fishing boats on the very property which is the subject of this application. The noise, smells, and traffic overwhelmed the neighborhood. Every large truck making deliveries of supplies and every fisherman's pick-up truck acquiring supplies had to drive down (and in many instances back up) the entire length of Salter Street. In that case, the Court issued an injunction against various activities that were disrupting the peace and quiet of the neighborhood. In short, the zoning was not compatible with the land use patterns on this street.

Mrs. Thompson seeks relief to allow an additional small dwelling unit (680 s.f.) on a very large lot that is consistent with the predominant land use in this entire area. The Board granting

⁸ See *Belanger* at 393.

⁹ See *Id*.



variance relief would be consistent with Article 2, Section 10.233.20 of the Ordinance because: (1) would not diminish the value of surrounding properties; (2) would not be contrary to the public interest; (3) will do substantial justice; (4) would not be contrary to the spirit and intent of the Ordinance; and certainly (5) the literal enforcement of the provisions of this Ordinance would result in unnecessary hardship. As discussed above, there is no fair and substantial relationship between the general public purpose of the Ordinance and the specific application of the waterfront provisions to this property.

The Board has the power to grant variance relief is given to municipal zoning boards and boards of adjustment to prevent an unreasonable "taking" of a landowner's rights when the land use regulation, as applied to a particular property, creates an unnecessary hardship for the owner. Here, the public purpose or benefit in denying the variance would not outweigh the existing loss and anticipated future losses that denial of relief would cause to the Thompsons.

The requirements for zoning relief are satisfied and Mrs. Thompson respectfully requests that the Board grant variance relief for use of the building as a single-family dwelling.

I will be a primary contact on this application and can be reached at (603) 410-4314 or via email at jjs@rathlaw.com. Another primary contact is Eric Weinrieb, P.E. with Altus Engineer, LLC, who can be reached at (603) 433-2335 or via email at eweinrieb@altus-eng.com. Attorney Lauren Kilmister with Rath, Young and Pignatelli is also an authorized representative for this project and can be reached at (603) 410-4348 or via email at lck@rathlaw.com. A list of enclosed documents, including all plans filed in 11 x 17 format which have also been uploaded online.

Thank you for your time and consideration.

Sincerely,

the

James J. Steinkrauss

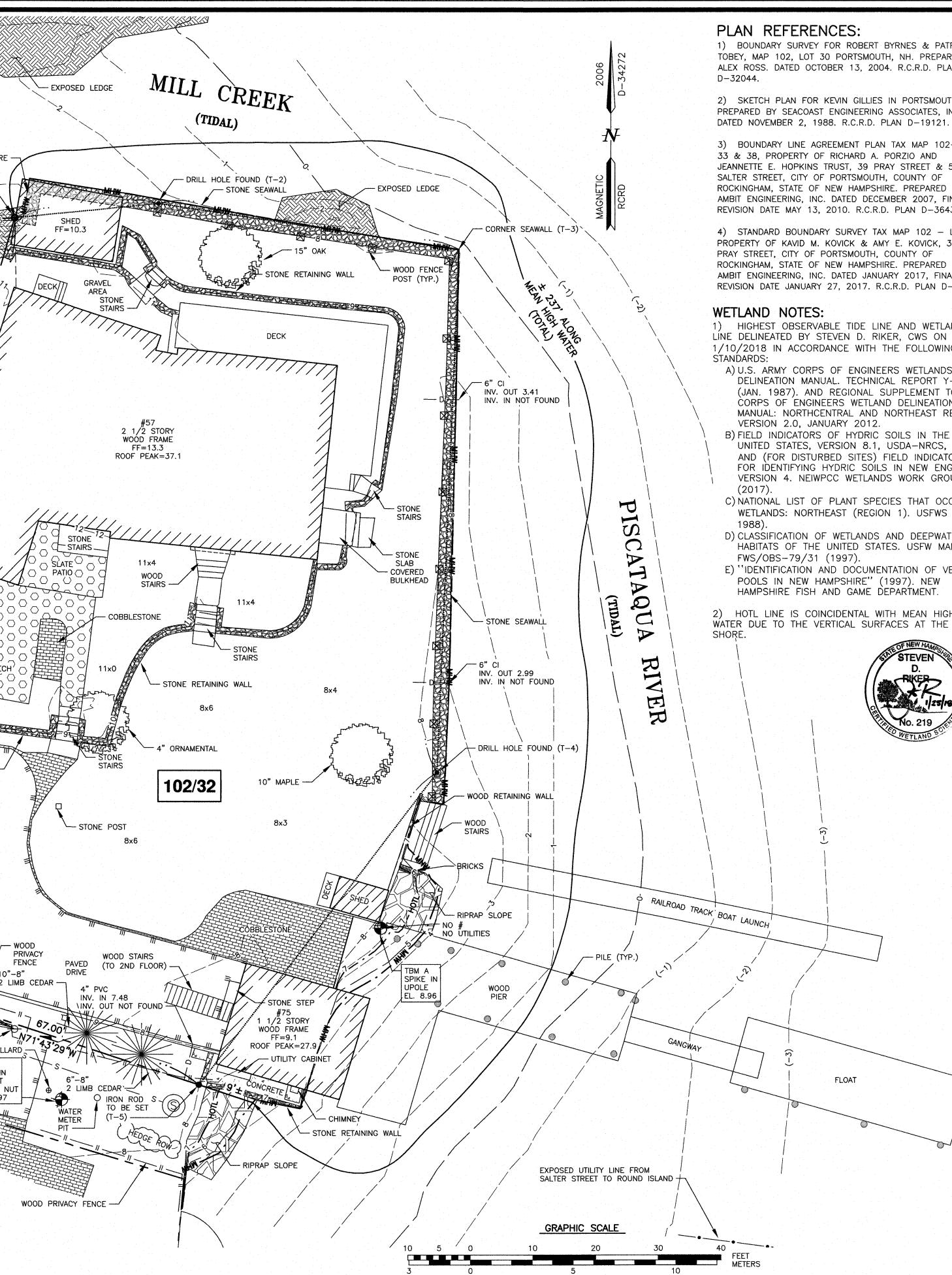


Cc: Margot Thompson (*via electronic mail*) Edward Thompson (*via electronic mail*) Eric Weinrieb, P.E., Altus Engineering, LLC (*via electronic mail*) Lauren C. Kilmister, Esq., Rath, Young, and Pignatelli, P.C. (*via electronic mail*)

Enclosure List:

- 1. Existing Conditions Survey (Ambit Engineering)
- 2. Board of Adjustment Overall Plan (Altus Engineering) (Sheet 1 of 2)
- 3. Board of Adjustment Area of Detail Condominium Unit 1 Detailed Site Plan (Altus Engineering) (Sheet 2 of 2)
- 4. Architectural Plans and Renderings 75 Salter Street (Somma Studios) (Sheets 1-4)
- 5. Landscape Architectural Plans "Area of Detail Condominium Unit 1" (Terra Firma Landscaping) (Sheet 1 of 1)
- 6. Site Photographs
- 7. Letter of Authorization from Owner
- 8. Letter of Authorization from Point of View Condominium
- 9. Email from Abutter and Owner of Unit 2 of the Condominium
- 10. City of Portsmouth Tax Map 102
- 11. Zoning Board of Adjustment Meeting Minutes December 18, 2018
- 12. Zoning Board of Adjustment Action Sheet December 18, 2018
- 13. Building Permit No. 35,177
- 14. City of Portsmouth Zoning Map
- 15. Evidence of Municipal Utilities
- 16. Lots in the Waterfront Business District
- 17. NHDES Letter dated May 15, 2023.
- 18. Application Fee (paid online)

PORTSMOUTH AVAL BASE EYE BOLT IN LEDGE DOCK FOR ABUTTING DOCK -SITE PX---Pierces∖ 'Island, Little Sisland 1" IRON PIPE STONE SEAWALL FOUND, UP 13" BELOW STRUCTURE Park DRILL HOLE TO BE SET (T-1) -EXPOSED LEDGE-3-Shapleigh EYE BOLT IN LEDGE Island FOR ABUTTING DOCK 52 _ady Isle LOCATION MAP SCALE 1"=1,000' LEGEND: EXISTING N/F NOW OR FORMERLY RP RECORD OF PROBATE RCRD ROCKINGHAM COUNTY REGISTRY OF DEEDS $\begin{pmatrix} 11\\ 21 \end{pmatrix}$ MAP 11 / LOT 21 RAILROAD SPIKE FOUND/SET DRR SPK FND RR SPK SET O IR FND IRON ROD FOUND/SET • IR SET O IP FND IRON PIPE FOUND/SET • IP SET DRILL HOLE FOUND/SET OH FND **O**DH SET • NHHB FND NHDOT BOUND FOUND TOWN BOUND FOUND TB FND BOUND w/ DRILL HOLE BND w/DH BND w/DH 102 31 SHRUB (TYP.) ST BND w/DH STONE BOUND w/DRILL HOLE ST BND w/DH ----- HOTL ----HIGHEST OBSERVABLE TIDE LINE N/F -------WETLAND LINE MARCIA C. MacCORMACK 53 SALTER STREET -----OVERHEAD ELECTRIC/WIRES PORTSMOUTH, NH 03801 CONTOUR 2267/262 COBBLESTONE 97x3 SPOT ELEVATION EDGE OF PAVEMENT (EP) WOODS / TREE LINE \sim WOOD RETAINING WALL ø ø---• UTILITY POLE (w/ GUY) +⊙+ SLATE LATTICE WORK -PATIO HYDRANT GWE METER (GAS, WATER, ELECTRIC) 2"ø FENCE POST ' RFFCH AC AIR CONDITIONER UNIT SIGNS -0-0-0-0-MAG NAIL SET IN A-1 EDGE OF WETLAND FLAGGING 2" IRON PIPE 9t SWAMP / MARSH CMP CORRUGATED METAL PIPE 17 POLYVINYL CHLORIDE PIPE STONE RETAINING REINFORCED CONCRETE PIPE ELEVATION WALL ----EP EDGE OF PAVEMENT FF FINISHED FLOOR - STONE EDGING INV INVERT #53 TBM TEMPORARY BENCHMARK TYP. TYPICAL L SA LANDSCAPED AREA PAVED DRIVE SEE NOTE 10 -4SO RASH ENCLOSURE TIE LINES FOR CLOSURE-RAILROAD SPIKE WOOD TO BE SET NOT BOUNDARY LINES RETAINING WALL ----SALTER STREET LINE SEGMENT BEARING DISTANCE STONE -23.07' 10"--8" T-1 TO T-2 N84°15'47"E 48.56' T-2 TO T-3 S81°21'44"E T-3 TO T-4 S02*22'38"W 83.80' T-4 TO T-5 | S37'13'44"W 62.71' PSNH 6T NETT 26/3 450 BOLLARD w/CONDUIT w/SIGNS -TBM B X CUT IN HYDRANT BONNET NUT EL. 10.97 CERTIFY THAT THIS PLAN WAS PREPARED UNDER MY DIRECT #56 SUPERVISION, THAT IT IS THE RESULT OF A FIELD SURVEY BY THIS OFFICE AND HAS AN ACCURACY OF THE CLOSED TRAVERSE THAT EXCEEDS THE PRECISION OF 1:15,000 CERTIFY THAT THIS SURVEY PLAT IS NOT A SUBDIVISION PURSUANT 1000 V N/E TO THIS TITLE AND THAT THE LINES OF STREETS AND WAYS SHOWN RICHARD A. PORZIO PAUL ARE THOSE OF PUBLIC OR PRIVATE STREETS OR WAYS ALREADY 56 SALTER STREET ESTABLISHED AND THAT NO NEW WAYS ARE SHOWN. PORTSMOUTH, NH 03801 4844/80 D-36438 1252018 DATE PAUL A. DOBBERSTEIN, LLS #1000



1) BOUNDARY SURVEY FOR ROBERT BYRNES & PATRICIA TOBEY, MAP 102, LOT 30 PORTSMOUTH, NH. PREPARED BY ALEX ROSS. DATED OCTOBER 13, 2004. R.C.R.D. PLAN

2) SKETCH PLAN FOR KEVIN GILLIES IN PORTSMOUTH, NH. PREPARED BY SEACOAST ENGINEERING ASSOCIATES, INC. DATED NOVEMBER 2, 1988. R.C.R.D. PLAN D-19121.

3) BOUNDARY LINE AGREEMENT PLAN TAX MAP 102-LOTS 33 & 38. PROPERTY OF RICHARD A. PORZIO AND JEANNETTE E. HOPKINS TRUST, 39 PRAY STREET & 56 SALTER STREET, CITY OF PORTSMOUTH, COUNTY OF ROCKINGHAM, STATE OF NEW HAMPSHIRE. PREPARED BY AMBIT ENGINEERING, INC. DATED DECEMBER 2007, FINAL REVISION DATE MAY 13, 2010. R.C.R.D. PLAN D-36438.

4) STANDARD BOUNDARY SURVEY TAX MAP 102 - LOT 38, PROPERTY OF KAVID M. KOVICK & AMY E. KOVICK, 39 PRAY STREET, CITY OF PORTSMOUTH, COUNTY OF ROCKINGHAM, STATE OF NEW HAMPSHIRE. PREPARED BY AMBIT ENGINEERING, INC. DATED JANUARY 2017, FINAL REVISION DATE JANUARY 27, 2017. R.C.R.D. PLAN D-39970.

1) HIGHEST OBSERVABLE TIDE LINE AND WETLAND LINE DELINEATED BY STEVEN D. RIKER, CWS ON 1/10/2018 IN ACCORDANCE WITH THE FOLLOWING

A) U.S. ARMY CORPS OF ENGINEERS WETLANDS DELINEATION MANUAL. TECHNICAL REPORT Y-87-1 (JAN. 1987). AND REGIONAL SUPPLEMENT TO THE CORPS OF ENGINEERS WETLAND DELINEATION MANUAL: NORTHCENTRAL AND NORTHEAST REGION, VERSION 2.0, JANUARY 2012.

B) FIELD INDICATORS OF HYDRIC SOILS IN THE UNITED STATES, VERSION 8.1, USDA-NRCS, 2017 AND (FOR DISTURBED SITES) FIELD INDICATORS FOR IDENTIFYING HYDRIC SOILS IN NEW ENGLAND, VERSION 4. NEIWPCC WETLANDS WORK GROUP

C) NATIONAL LIST OF PLANT SPECIES THAT OCCUR IN WETLANDS: NORTHEAST (REGION 1). USFWS (MAY

D) CLASSIFICATION OF WETLANDS AND DEEPWATER HABITATS OF THE UNITED STATES. USFW MANUAL FWS/OBS-79/31 (1997).

E) "IDENTIFICATION AND DOCUMENTATION OF VERNAL POOLS IN NEW HAMPSHIRE" (1997). NEW HAMPSHIRE FISH AND GAME DEPARTMENT.

2) HOTL LINE IS COINCIDENTAL WITH MEAN HIGH

FLOAT



AMBIT ENGINEERING, INC.

Civil Engineers & Land Surveyors 200 Griffin Road - Unit 3 Portsmouth, N.H. 03801-7114 Tel (603) 430-9282 Fax (603) 436-2315

NOTES: 1) PARCEL IS SHOWN ON THE CITY OF PORTSMOUTH, NH ASSESSOR'S MAP 102 AS LOT 32.

- 2) OWNER OF RECORD:
- MARGOT L. THOMPSON 57 SALTER STREET
- PORTSMOUTH, NH 03801
- 2959/811

3) PARCEL IS IN A SPECIAL FLOOD HAZARD AREA (ZONE AE, EL. 9) AS SHOWN ON FIRM PANEL 33015C0278E. EFFECTIVE DATE MAY 17, 2005.

4) EXISTING LOT AREA: (TO MEAN HIGH WATER) 11,327 S.F. ± 0.2600 ACRE ±

5) PARCEL IS LOCATED IN (GRB) GENERAL RESIDENCE B AND THE HISTORIC DISTRICT.

DIMENSIONAL REQUIREMENTS: MIN. LOT AREA: 5,000 SQ. FT. FRONTAGE: 80 FT. SETBACKS:

FRONT 5 FT. SIDE 10 FT. REAR 25 FT. MAXIMUM STRUCTURE HEIGHT: 35 FT. MAXIMUM STRUCTURE COVERAGE: 30% MINIMUM OPEN SPACE: 25%

7) THE PURPOSE OF THIS PLAN IS TO SHOW THE RESULTS OF A STANDARD BOUNDARY AND TOPOGRAPHIC SURVEY OF TAX MAP 102 LOT 32.

8) VERTICAL DATUM IS MEAN SEA LEVEL NGVD 1929. BASIS OF VERTICAL DATUM IS REDUNDANT RTN GPS OBSERVATIONS (±0.2').

9) MEAN HIGH WATER (MHW) LINE AS SHOWN IS BASED ON NOAA TIDE STATION 8419870 - SEAVEY ISLAND, PORTSMOUTH HARBOR. MHW LINE IS AT ELEVATION 4.59.

10) PARCEL IS SUBJECT TO AND BENEFITS FROM "A RIGHT TO USE, IN COMMON WITH SAID SCHLEGEL THE GATEWAY ON SALTER STREET, WHICH GATEWAY IS PARTLY ON EITHER SIDE OF SAID STRAIGHTENED BOUNDARY LINE." LAND OF SCHLEGEL IS NOW LAND OF MacCORMACK. SEE RCRD 676/123.

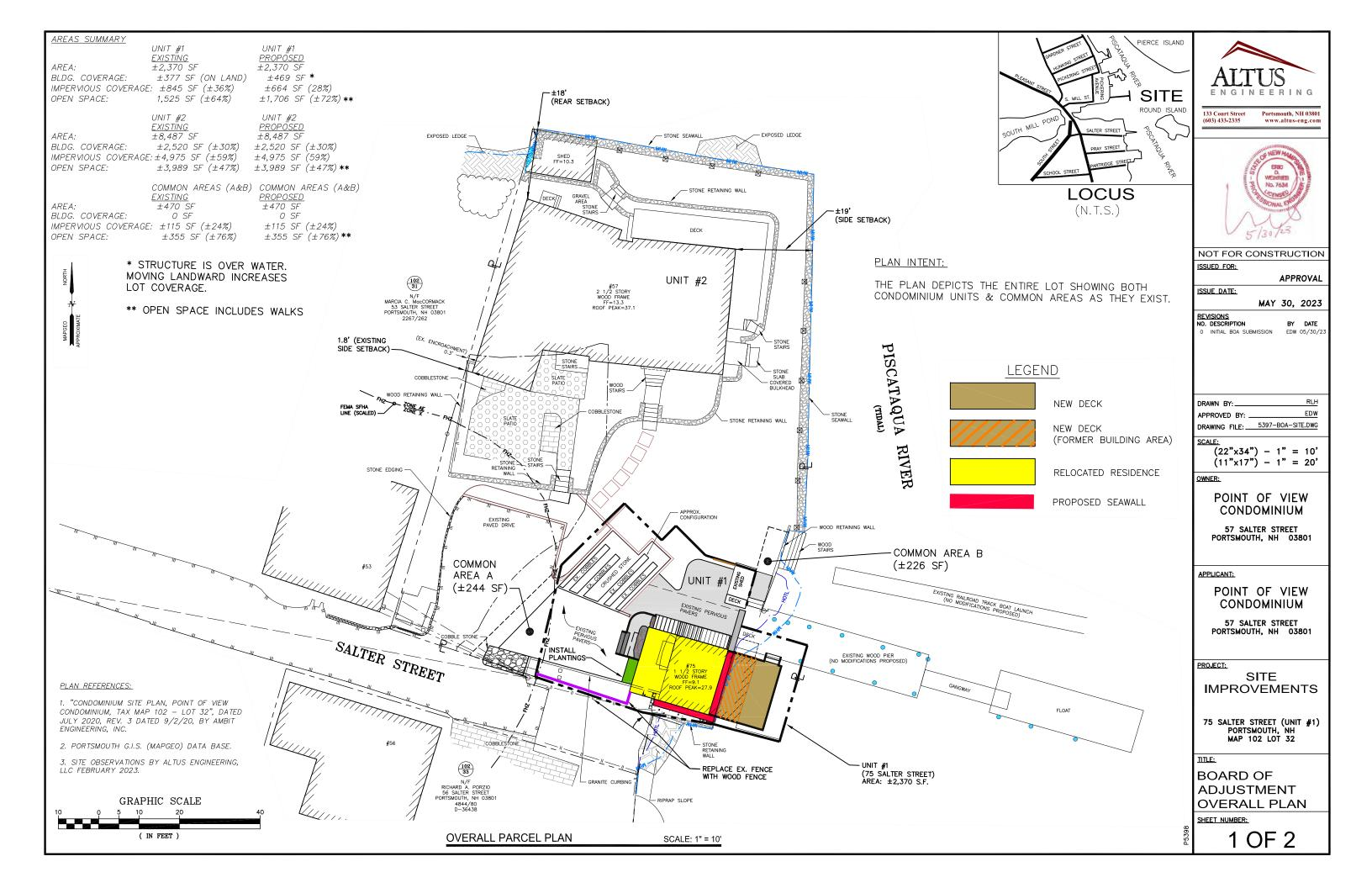
11) LOT IS ENTIRELY WITHIN THE 100' TIDAL BUFFER ZONE.

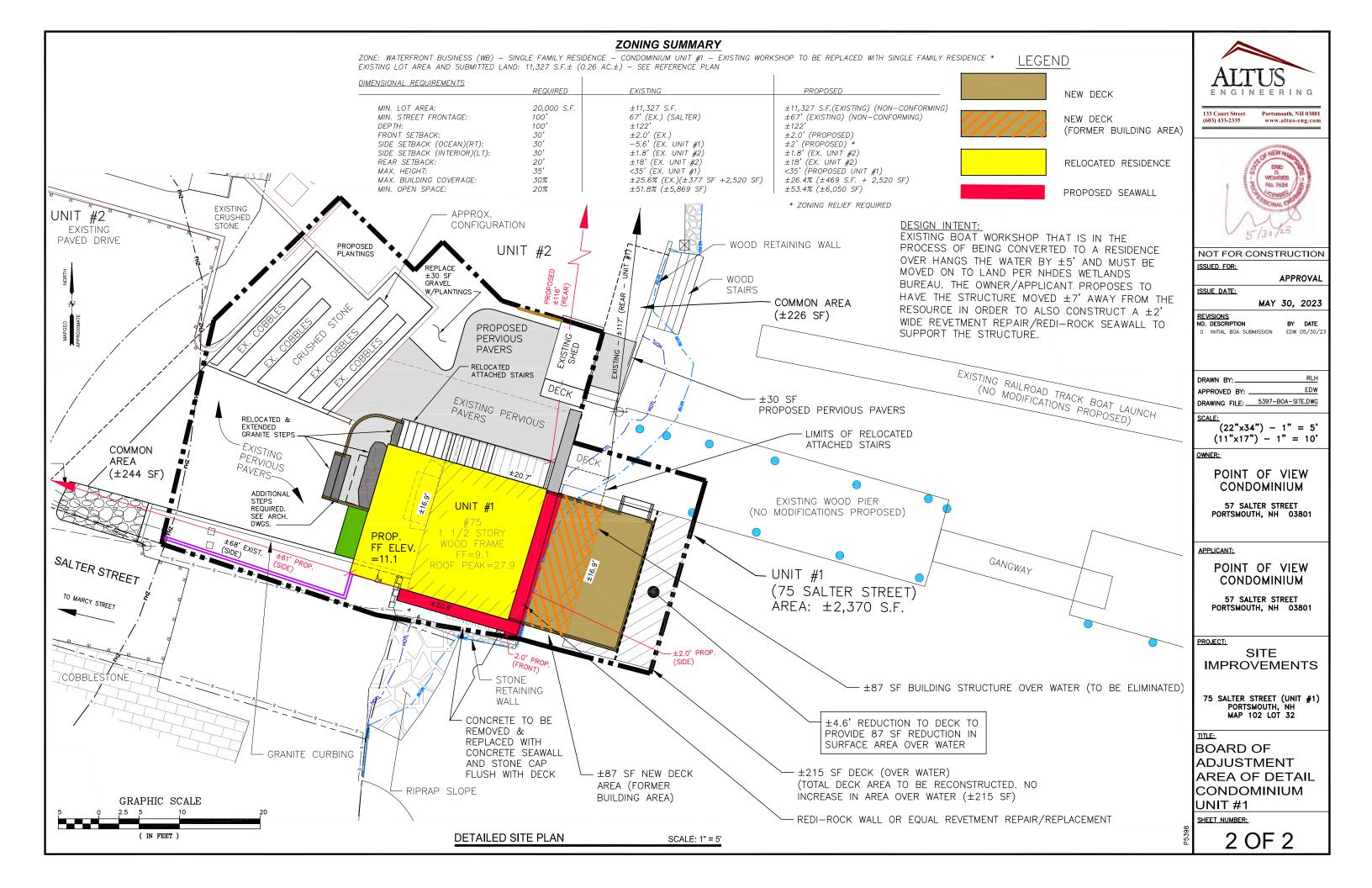
	REVISIONS	
NO.	DESCRIPTION	DATE
0	ISSUED FOR COMMENT	1/25/18
:		

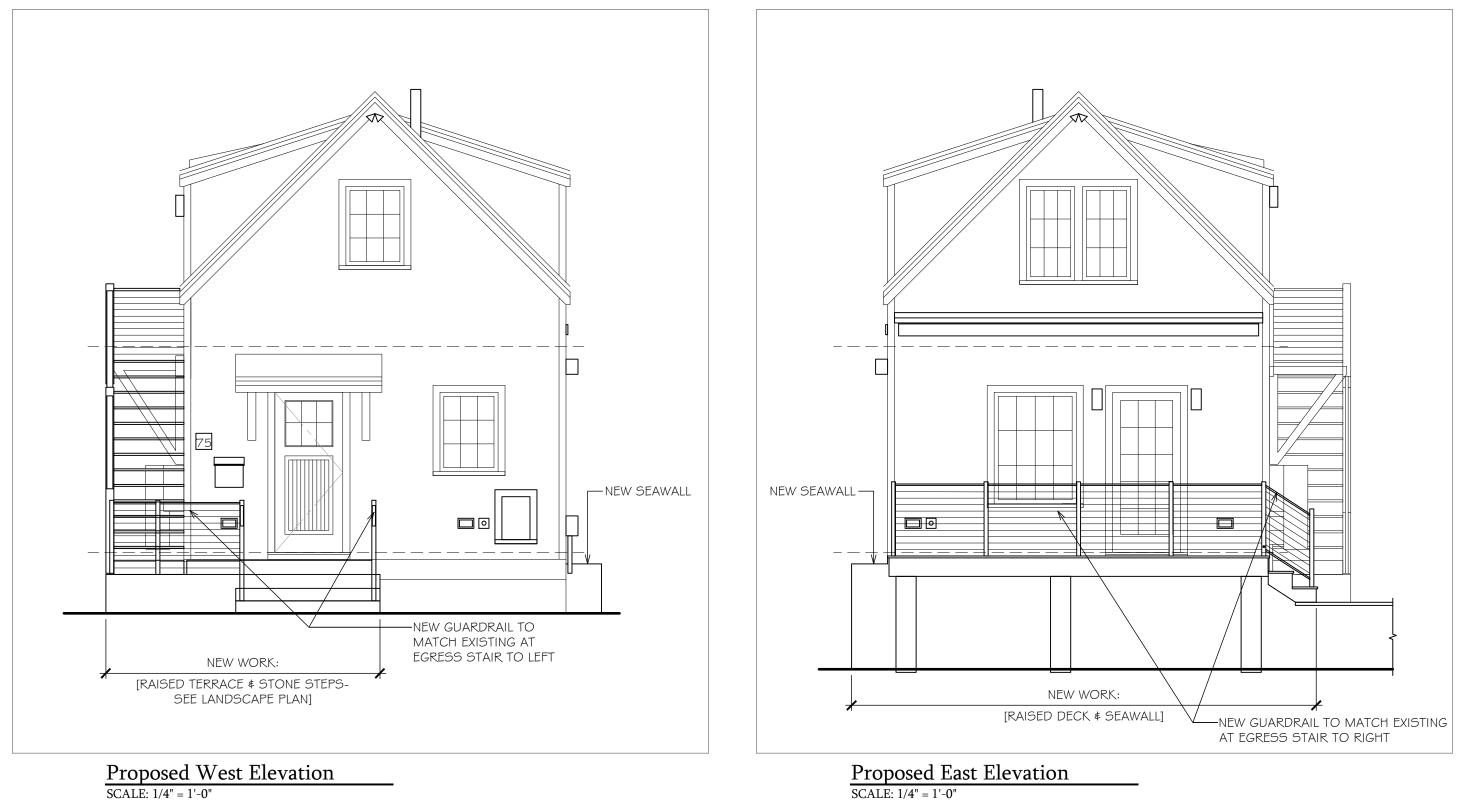
STANDARD BOUNDARY AND TOPOGRAPHIC SURVEY TAX MAP 102 - LOT 32 OWNER MARGOT L. THOMPSON 57 SALTER STREET CITY OF PORTSMOUTH COUNTY OF ROCKINGHAM STATE OF NEW HAMPSHIRE SCALE 1"=10' JANUARY 2018

FB 332 PG 31

2858





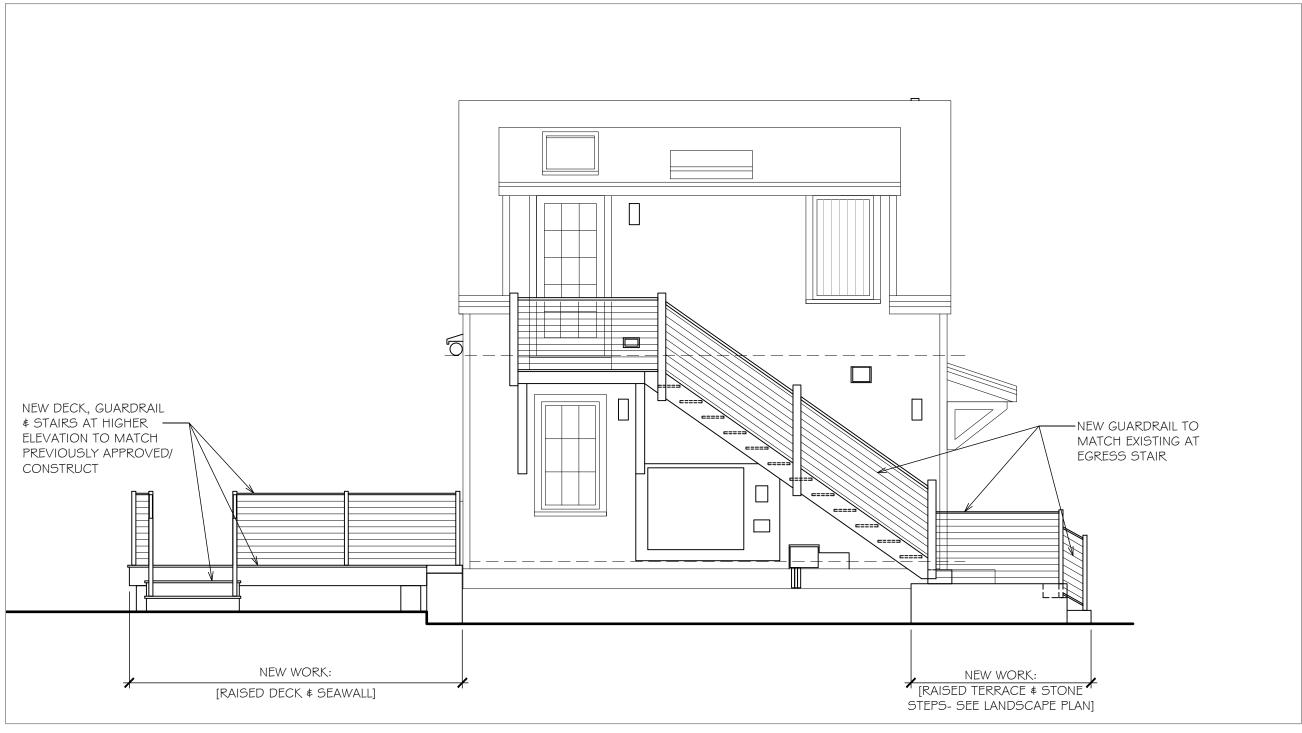


75 Salter Street, Portsmouth, New Hampshire

SOMMA Studios 603/766.3760



SCALE: AS NOTED 6.21.23 ARCH. SHT. 1



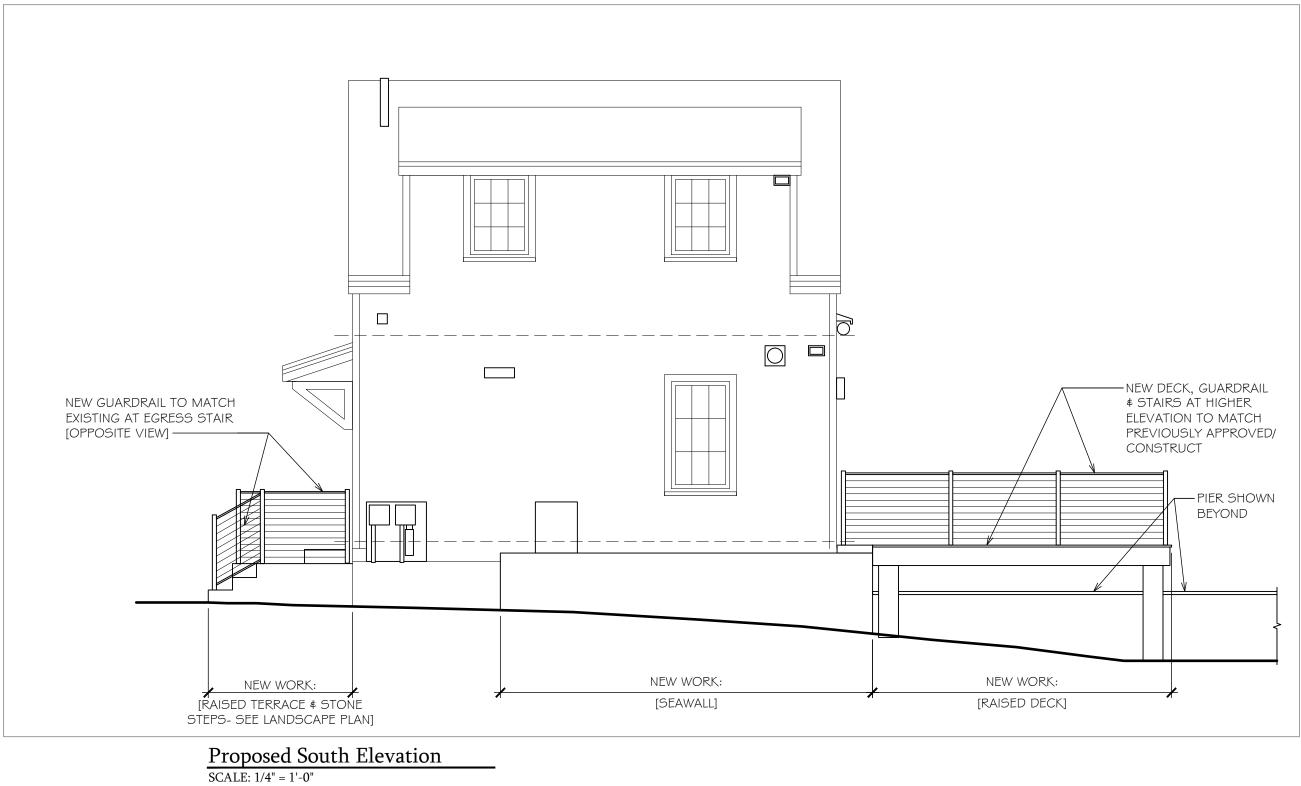
Proposed North Elevation SCALE: 1/4" = 1'-0"

75 Salter Street, Portsmouth, New Hampshire

SOMMA Studios 603/766.3760



SCALE: AS NOTED 6.21.23 ARCH. SHT. 2



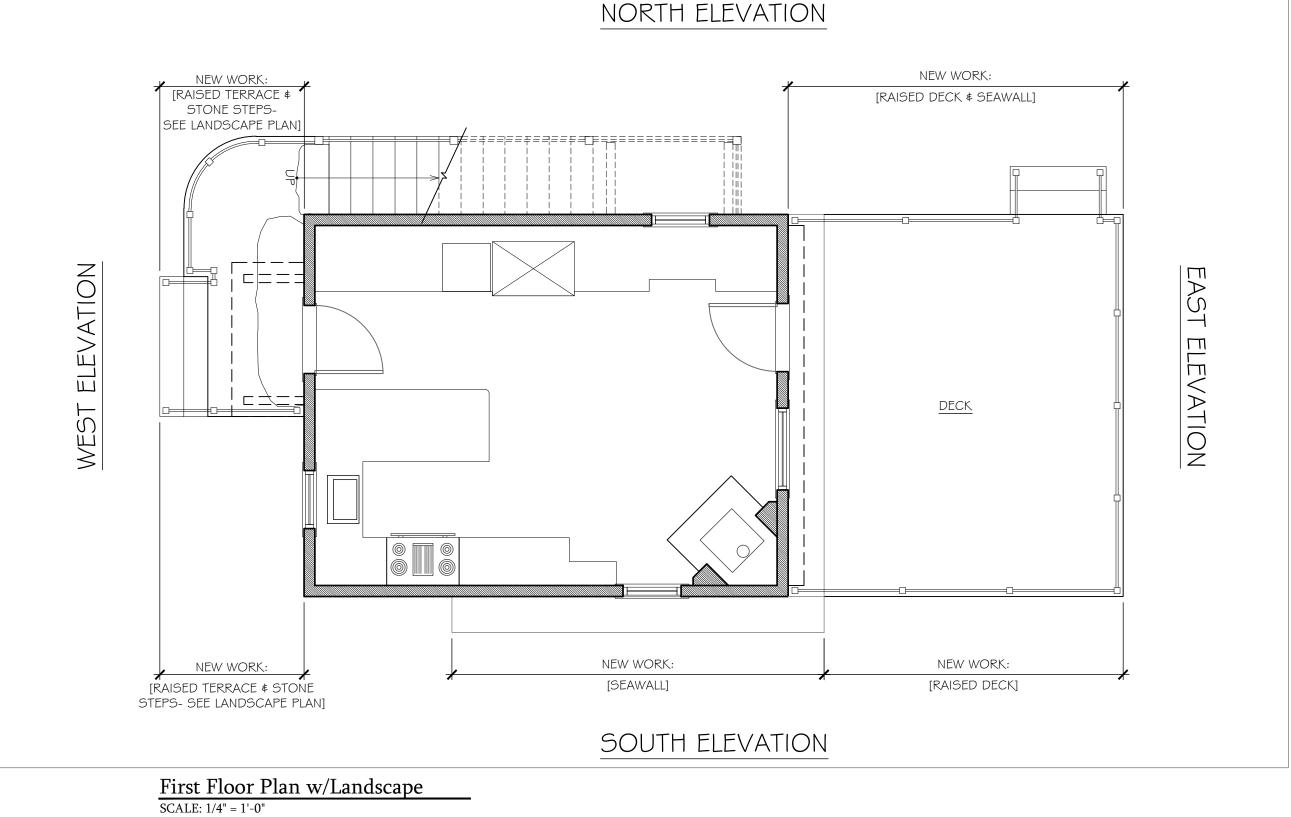
75 Salter Street, Portsmouth, New Hampshire

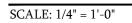
SOMMA Studios 603/766.3760



SCALE: AS NOTED 6.21.23 ARCH. SHT. 3

NORTH ELEVATION





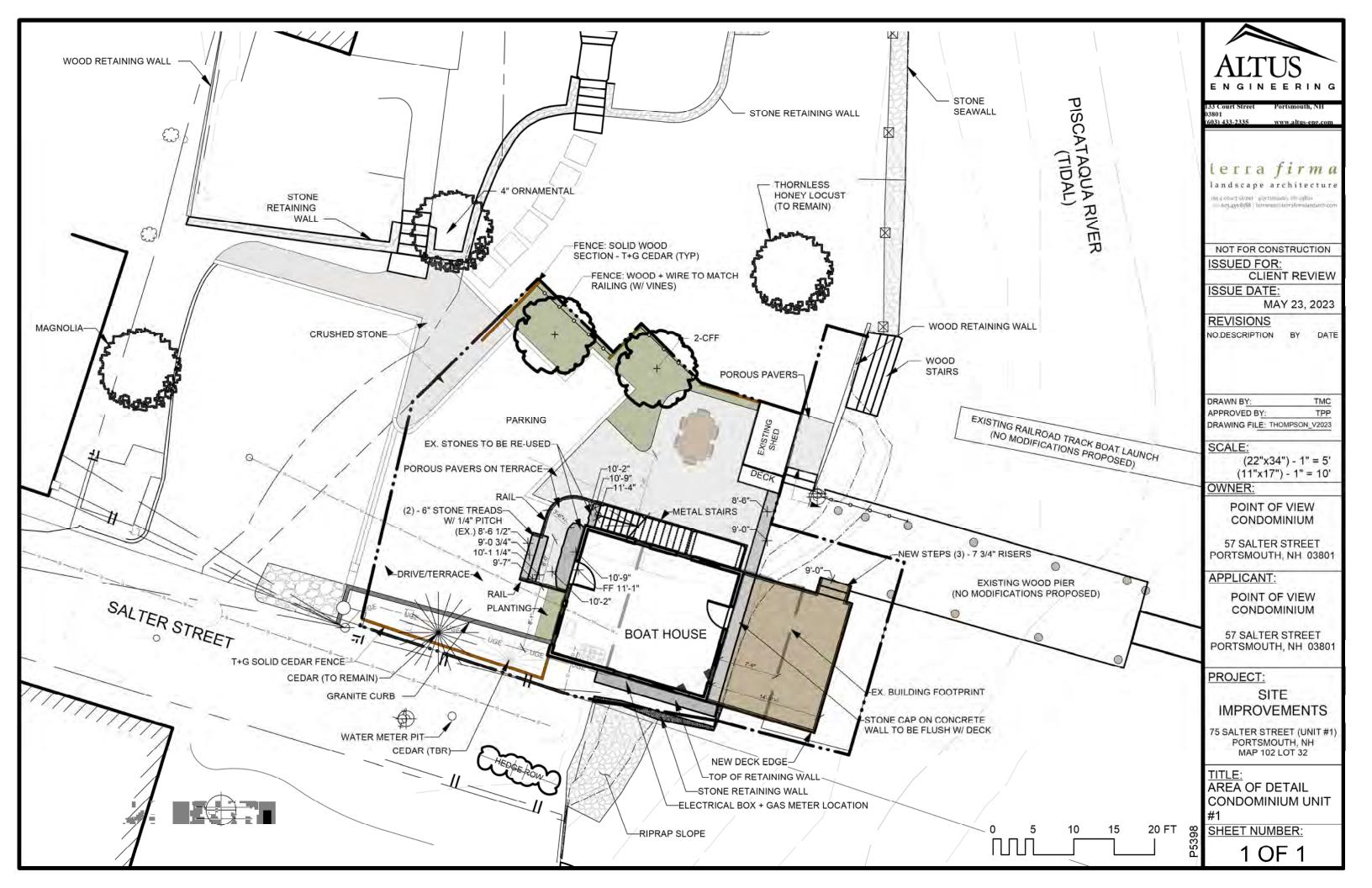
75 Salter Street, Portsmouth, New Hampshire

SOMMA Studios 603/766.3760



SCALE: AS NOTED 6.21.23

ARCH. SHT. 4





Photograph #1:

Looking east at the existing front entry area. May 30, 2023



Photograph #2:

Looking south at the existing building to be relocated. May 30, 2023



Photograph #3:

Looking west at the building & deck to be relocated landward. May 30, 2023



Photograph #4:

Looking north at the building to be relocated landward. May 30, 2023

Margot Thompson 75 Salter Street Portsmouth, NH 03801 (603) 475-2764

May 24, 2023

Zoning Board of Adjustment City of Portsmouth 1 Junkins Avenue, 3rd Floor Portsmouth, NH 03801

RE: Authorization to File – Application for Zoning Variances 57 Salter Street, Tax Map #102, Lot #32

To Whom it May Concern,

As owner of Unit 1 (75 Salter Street) located at 57 Salter Street, Tax Map #102, Lot #32, I hereby authorize James J. Steinkrauss, Attorney and Lauren C. Kilmister, Attorney with Rath, Young & Pignatelli, PC and Eric D. Weinrieb of Altus Engineering to either jointly or individually file a zoning variance application for 57 Salter Street, Unit 1 with the Portsmouth Zoning Board of Adjustment. I anticipate that the application will be filed by May 31, 2023 for consideration by the Board on June 20, 2023.

Thank you for your attention to this matter.

Sincerely,

argot L. Manpson Margot L. Thompson

Cc: Edward Thompson (via electronic mail) – <u>ept1955@aol.com</u>
 Eric D. Weinrieb, P.E., Altus Engineering (via electronic mail) – <u>eweinrieb@altus-eng.com</u>
 James J. Steinkrauss, Esq., Rath, Young & Pignatelli, P.C. (via electronic mail) – <u>jjs@rathlaw.com</u>
 Lauren C. Kilmister, Esq., Rath, Young & Pignatelli, P.C. (via electronic mail) – <u>lck@rathlaw.com</u>

Point of View Condominium Association 57 Salter Street Portsmouth, NH 03801

May 23, 2023

Zoning Board of Adjustment City of Portsmouth 1 Junkins Avenue, 3rd Floor Portsmouth, NH 03801

> RE: Authorization to File – Application for Zoning Variances 57 Salter Street, Tax Map #102, Lot #32

To Whom it May Concern,

As Trustee of the Point of View Condominium Association ("Association") consisting of Units 1 and 2 located at 57 Salter Street, Tax Map #102, Lot #32, the Association authorizes James J. Steinkrauss, Attorney and Lauren C. Kilmister, Attorney with Rath, Young & Pignatelli, PC and Eric D. Weinrieb of Altus Engineering to either jointly or individually file a zoning variance application for 57 Salter Street, Unit 1 with the Portsmouth Zoning Board of Adjustment. We anticipate that the application will be filed by May 31, 2023 for consideration by the Board on June 20, 2023.

Thank you for your attention to this matter.

Sincerely,

P. Nors

Edward Thompson, Trustee Point of View Condominium Association

Cc: Eric D. Weinrieb, P.E., Altus Engineering (via electronic mail) – <u>eweinrieb@altus-eng.com</u> James J. Steinkrauss, Esq., Rath, Young & Pignatelli, P.C. (via electronic mail) – <u>jis@rathlaw.com</u> Lauren C. Kilmister, Esq., Rath, Young & Pignatelli, P.C. (via electronic mail) – <u>lck@rathlaw.com</u>

From:	Dan Posternak <dan@roundaboutdiner.com></dan@roundaboutdiner.com>
Sent:	Tuesday, May 30, 2023 8:33 AM
To:	Ned Thompson
Cc:	James J. Steinkrauss; Margot L. THOMPSON
Subject:	Re: BOA Letter

Caution: This email originated from outside of the organization. Do not click links or open attachments unless you recognize the sender and know the content is safe.

Morning

I forwarded to my attorney along with condo docs just to confirm no issues going forward. Will get to asap but not my Wednesday but seeing meeting not for 3 weeks I can't imagine that will be an issue. I'll reach out as soon as I have an update. Thank you

On Tue, May 30, 2023 at 8:25 AM Ned Thompson <<u>ept1955@aol.com</u>> wrote: Dear Dan,

Hope you had a nice Memorial Day.

Just wanted to follow-up to see if you or Kristin had any thoughts regarding supporting our Board of Adjustment petition?

Would be pleased to address any concerns, please do not hesitate to contact any of us.

Enjoy the day ...

Best,

Ned

Ned Thompson 55 Salter Street Portsmouth, NH 03801 603.475.2764 (c) EPT1955@aol.com

City of Portsmouth Tax Maps – 57 Salter Street – Map 102, Lot 0032







MINUTES OF THE BOARD OF ADJUSTMENT MEETING EILEEN DONDERO FOLEY COUNCIL CHAMBERS MUNICIPAL COMPLEX, 1 JUNKINS AVENUE PORTSMOUTH, NEW HAMPSHIRE

7:00 P.M.	December 18, 2018
MEMBERS PRESENT:	Chairman David Rheaume, Vice-Chairman Jeremiah Johnson, John Formella, Peter McDonell, Christopher Mulligan, Arthur Parrott, Alternate Chase Hagaman
MEMBERS EXCUSED:	Jim Lee, Alternate Phyllis Eldridge
ALSO PRESENT:	Peter Stith, Planning Department

I. ELECTION OF OFFICERS

It was moved, seconded and **passed** by unanimous voice vote to re-elect David Rheaume to serve as Chairman Chairman and Jeremiah Johnson to serve as Vice-Chairman until the next Election of Officers.

Chairman Rheaume stated that Alternate Chase Hagaman would sit in on all the cases.

II. APPROVAL OF MINUTES

A) November 20, 2018

It was moved, seconded, and **passed** by unanimous vote to approve the November 20, 2018 minutes as amended.

III. PUBLIC HEARINGS - OLD BUSINESS

A) Case 11-1

Petitioners:Ryan and Karen BakerProperty:137 Wibird StreetAssessor Plan:Map 134, Lot 48

Minutes Approved 1-15-19

	Page

2

General Residence A
Construct semi-attached garage.
Variances and/or Special Exceptions necessary to grant the required relief
from the Zoning Ordinance including variances from Section 10.521 to allow
the following:
a) a 2.5' left side yard where 10' is required; and
b) $27\%\pm$ building coverage where 25% is the maximum allowed.
(This petition was tabled at the November 20, 2018 meeting and has been
revised with the changes in italics above.

Mr. Parrott moved to take the petition off the table, and Mr. Hagaman seconded. The motion **passed** by unanimous vote, 7-0.

The applicant Ryan Baker was present to speak to the petition. He said he agreed with the Board that the zero-foot setback was too close, noting that was the reason he chose not to pursue the easement option. He said he chose Option 2, which would increase the side setback to 2.5 feet and make it less intrusive. In response to Mr. Hagaman's questions, Mr. Baker said the dormer was aesthetic, that the sketch for the garage was a placeholder instead of to scale, and that he knew exactly where the property line was.

It was moved, seconded, and passed by unanimous vote to **re-open** the public hearing.

No one rose to speak, and Chairman Rheaume closed the public hearing.

DECISION OF THE BOARD

Mr. Stith recommended that homeowners with similar petitions include a survey confirming that the plus-minus distance was within two inches so that they did not have to return for another hearing.

Mr. Parrott moved to **grant** the variances for the application as presented, with the following stipulation, with respect to *Mr*. Stith's comment:

- The left side yard is granted as 2.5' plus or minus a maximum of 6" to allow for changes in construction circumstances that would determine the final setback.

Vice-Chair Johnson seconded.

Mr. Parrott said it was a simple situation and that the only concern he had with the initial proposal was the side setback. He said that granting the variances would not be contrary to the public interest and would observe the spirit of the ordinance because there was no compelling indication that the public's health, safety, or welfare would be in danger. He said it was a modest proposal in a well-established neighborhood in which there were similar situations where the

buildings were too close to the property line. Substantial justice would be done because a garage was a clear benefit to the homeowner, and the garage was modest, not overbuilt for the lot, and in a logical location. He said granting the variances would not diminish the value of surrounding properties because the garage would be situated such that it would blend in with the neighborhood. He said the hardship was that the property was fairly large on a small lot and that the location of the garage was the only logical place to site it. He said the garage would look like it belonged and would have a beneficial effect on the homeowner's property as well as surrounding ones.

Vice-Chair Johnson concurred with Mr. Parrott and had nothing to add.

Chairman Rheaume said he would support the motion. He noted that the lot was subdivided with the idea that the house wouldn't require anything additional, but he realized that the applicant was the new homeowner and had heard the Board's concerns above moving the garage back. He said the structure was modest and that other garages in he neighborhood were very close to the property lines, so he was willing to support it.

The motion with the stipulation passed by unanimous vote, 7-0.

IV. PUBLIC HEARINGS - NEW BUSINESS

1) Case 12-1

Petitioners:	Jon R. & Karin E. Allard
Property:	24 Burkitt Street
Assessor Plan:	Map 160, Lot 23
Zoning District:	General Residence A
Description:	Replace an existing rear porch with a $10^{2} \pm x 22^{2} \pm enclosed$ porch and stairs.
Requests:	Variances and/or Special Exceptions necessary to grant the required relief
-	from the Zoning Ordinance including the following variances:
	a) From Section 10.521 to allow a $5' \pm$ left side yard where 10' is required; and
	b) From Section 10.321 to allow a lawful nonconforming structure to be
	extended, reconstructed or enlarged without conforming to the requirements
	of the ordinance.

SPEAKING IN FAVOR OF THE PETITION

The owner Jon Allard was present to speak to the petition. He noted that the porch had a rotted corner and wasn't usable, so he and his wife wanted to replace it with a porch that matched the width of the house. He said they needed a lesser side setback to install a landing and stairs. He said his neighbors approved the project, including the most affected abutter.

SPEAKING IN OPPOSITION TO THE PETITION AND/OR

Minutes Approved 1-15-19

SPEAKING, TO, FOR, OR AGAINST THE PETITION

No one rose to speak, and Chairman Rheaume closed the public hearing.

DECISION OF THE BOARD

Mr. Mulligan moved to **grant** *the variances for the petition as presented and advertised, and Mr. McDonell seconded.*

Mr. Mulligan said the applicant demonstrated that the existing porch needed to be replaced for several good reasons, and that what drove the relief was placing the landing and stairs into the side setback. He said granting the variances would not be contrary to the public interest and would observe the spirit of the ordinance because the essential character of the neighborhood would not be affected. Substantial justice would be done because the loss to the applicant would require strict compliance with the side yard setback and would far outweigh any gain to the public. He noted that the home violated the setback but that the increase was just an incremental one. He said granting the variances would not diminish the values of surrounding properties, noting that the most affected neighbor was in favor and that the project would result in new construction that would enhance home values in the neighborhood.

Mr. Mulligan stated that literal enforcement of the ordinance would result in unnecessary hardship due to special conditions of the property. The side yard setback was already nonconforming and there is no fair and substantial relationship between the side yard requirement and its specific application to this property as the applicant is proposing to simply replace the existing deficient porch with a more modern larger one with a better access point. The slight additional encroachment is not significant. He stated that this is a reasonable residential use in a residential zone.

Mr. McDonell concurred with Mr. Mulligan.

Chairman Rheaume said the stairs would need to meet code. Mr. Stith verified that the stairs were being built to code and that the applicant had to comply with building code for egress. Mr. Mulligan asked whether the relief granted was the minimum needed for the landing and stairs to meet that code, and Mr. Stith agreed.

Mr. Mulligan amended his motion to add the following stipulation which was seconded by Mr. McDonell:

- The left side yard may be adjusted as necessary to ensure that the proposed stairs and landing meet the minimum dimensions necessary to comply with the Building Code.

The motion with the stipulation **passed** by unanimous vote, 7-0.

2) Case 12-2

Minutes Approved 1-15-19

Petitioners:	Jason R. and Natasha A. Karlin		
Property:	88 Lincoln Avenue		
Assessor Plan:	Map 113, Lot 12		
Zoning District:	General Residence A		
Description:	Replace a detached garage with a garage plus attic and construct a two and a		
	half story rear addition.		
Requests:	Variances and/or Special Exceptions necessary to grant the required relief		
from the Zoning Ordinance including variances from the following:			
a) from Section 10.521 to allow a rear yard of $3'7'' \pm$ where 20' is required;		
b) from Section 10.521 to allow 35% ± building coverage where 25% is the		
	maximum allowed; and		
c) from Section 10.321 to allow a lawful nonconforming structure to be		
	extended, reconstructed or enlarged without conforming to the requirements		
	of the ordinance.		

SPEAKING IN FAVOR OF THE PETITION

The applicant Jason Karlin was present and reviewed the petition, noting that he wanted to enlarge the house for social gatherings. He explained why the extra space was needed and said the neighbors approved the project.

Chairman Rheaume said that the neighbor at 43 McNabb Court was concerned about glazing and asked whether it had been addressed. Mr. Karlin said that he and the neighbor had agreed that frosted glass was okay for the south-facing window.

Chairman Rheaume verified the two front yard setback dimensions with Mr. Stith.

In response to further questions from Chairman Rheaume, Mr. Karlin said he would not re-use any existing slab on the garage and that he had not considered moving the garage closer to the house because he felt that it wasn't encroaching more than existing.

SPEAKING IN OPPOSITION TO THE PETITION AND/OR SPEAKING, TO, FOR, OR AGAINST THE PETITION

No one rose to speak, and Chairman Rheaume closed the public hearing.

DECISION OF THE BOARD

Mr. Hagaman said it seemed like an opportunity to improve the setback. Vice-Chair Johnson said he had no problem with keeping the same setback because the lot was unique. He said the expansion was big but that everything was shifted to one side, leaving a lot of open space. Chairman Rheaume said he was okay with it because it was closer to the side setback, even though he preferred to see an improvement in the rear setback.

Mr. McDonell moved to **grant** the variances for the application as presented and advertised, and *Mr. Parrott* seconded.

Mr. McDonell said he agreed with the concerns raised but felt that the main driver of the proposal was to get more living space. He said the two-car garage didn't look like it would fit into the space without getting close to the existing rear yard setback. He said it was a corner lot and that the neighbor thought of it as a side setback, so he felt that it was reasonable. He said that granting the variances would not be contrary to the public interest and would observe the spirit of the ordinance. He noted that the addition was a big one but didn't think that it would be so big that it would alter the essential character of the neighborhood or pose a threat to the public's health, safety, or welfare. He said substantial justice would be done because there would be no harm to the general public and the benefit would be to the applicant because the applicant wanted a bigger house with more living space, which he felt was a more reasonable use of the property. He said he had not heard anything that would diminish the value to surrounding properties. He said the hardship was that it was a corner lot and what was technically a rear yard setback was more like a side yard setback, so the relief requested would be more minimal. He said the other special condition of the property was the siting of the building, and he felt that the applicant did a good job of moving the mass of the addition toward the center of the property. He said the requested relief was therefore pretty minimal and that he saw no fair and substantial relationship between the purposes of the ordinance with the setback requirement and building coverage requirements and the special application of those provisions to the property. He said the proposed use was a reasonable one.

Mr. Parrott concurred with Mr. McDonell and noted that the lot was only 5,000 square feet and that the design was appropriate in getting the additional space and garage to make the house more usable. He said the proposed garage was as modest as possible to make a double garage.

3) Case 12-3			
Petitioners:	Jennifer & Dylan Thomas		
Property:	279 Wibird Street		
Assessor Plan:	Map 133, Lot 35		
Zoning District:	General Residence A		
Description:	Construct a mudroom and $24' \pm x \ 26' \pm$ garage with second floor living space.		
Requests:	Variances and/or Special Exceptions necessary to grant the required relief		
	from the Zoning Ordinance including the following variances:		
a) from Section 10.521 to allow a right side yard of $5'3'' \pm$ where 10' is required			
b) from Section 10.521 to allow 26% building coverage; and			
C	c) from Section 10.321 to allow a nonconforming structure to be extended,		
	reconstructed or enlarged without conforming to the requirements of the		
	ordinance.		

The motion passed by unanimous vote, 7-0.

SPEAKING IN FAVOR OF THE PETITION

Attorney Monica Kieser was present on behalf of the applicant to speak to the petition. She introduced the project designer Dennis Morrell. She reviewed the petition and criteria.

Mr. Mulligan asked why the existing wraparound porch would be removed. Attorney Kieser said it was to allow more room for lot coverage and that it was also dilapidated. She said it didn't get a lot of use because the homeowners preferred to be in the back yard, where there was a lot of open space. In response to further questions from the Board, Attorney Kieser said the new livable space would be over 3,000 square feet, compared to the existing space of 2,100 square feet. She said the garage's location was driven by the need for turning radius in the narrow lot.

Chairman Rheaume said it was a substantial addition. He said he understood expanding off the third floor of the existing structure but felt that the additional structure and the second-floor master bedroom suite were impressive. He asked whether the applicant had considered trying to bring the second floor back in to make it more in line with the 10-ft setback so that the imposing nature of the 5-ft setback was not as much. Mr. Morrell said he made the garage large enough for two cars and that the owners were comfortable with the size.

Chairman Rheaume asked whether the addition could be made fully compliant with the setback. Attorney Kieser said they could not do so because the garage had to be deep enough for two cars and some storage and that they also didn't want to take any space from the existing second floor.

Mr. Hagaman suggested narrowing and lengthening the garage to make it more usable for storage. Mr. Morrell said they hadn't considered it due to the bulkhead, the condensers, and the steps, but that they could review changing the shape of the garage.

SPEAKING IN OPPOSITION TO THE PETITION AND/OR SPEAKING, TO, FOR, OR AGAINST THE PETITION

No one rose to speak, and Chairman Rheaume closed the public hearing.

DECISION OF THE BOARD

The Board discussed the petition. Mr. Mulligan said the proposal was substantial but didn't think that the amount of requested relief was all that significant in light of the significant improvements to the property. Vice-Chair Johnson agreed. He said the garage was generously sized and thought the applicant could figure out a way to get under the one percent. He noted that it was a lot of house and thought the setback relief was less than it would be with the porch. He said it was a narrow lot with tightly-packed lots and that most of the impact would be internal to the site. Mr. Hagaman said he had the same concerns about the porch. He said he understood that the relief was modest in that it improved one of the right yard setbacks, but the nature of what was presented was character-wise very different from the original single-story porch that had open air and was not imposing. He said the applicant could meet the building coverage

variance by making minor tweaks to the garage and living space and pulling it off the lot line a bit to make it less imposing.

Mr. Stith said the condensers would typically require meeting the 10-ft setback. Chairman Rheaume said what the Board would approve would include the condensers, so it wasn't a problem. He said the project was a substantial addition going up against the property line that included two big stories, a tall roof, a good-sized garage, and a master bedroom suite. He said that a reasonable house could have less and that he was torn about the imposing nature.

Mr. Mulligan moved to **grant** *the variances for the petition as presented and advertised, and Mr. Parrott seconded.*

Mr. Mulligan noted that the applicant was proposing a significant improvement to the property but that the amount of relief requested was fairly minimal. He said granting the variances would not be contrary to the public interest and would not violate the spirit of the ordinance. He said the essential residential character of the neighborhood would not be changed by what was proposed and that the public's health, safety, and welfare would not be implicated by the building coverage increase or setback relief. He said substantial justice would be done because the lot could not have strict compliance and was already deficient as far as lot area, frontage, and side yard setbacks. He said granting the variances would not diminish the value of surrounding properties, noting that the applicant was prepared to sink a huge amount of money into the property and that the substantial and expansive new construction would increase surrounding values. He said literal enforcement of the ordinance would result in unnecessary hardship. He said the property had special conditions, including that it was a large structure on a narrow lot and the lot lines were perfect right angles with Wibird Street, so there were issues as far as getting in and out of the garage and that the applicant needed an appropriate turning radius. He said he understood everyone's concern that the project could have been designed differently, but he felt that what was proposed was a very minimal increase in building coverage over what was allowed and that the setback proposed was a slight improvement over existing. He said it came down to the question of whether the setback of 2-1/2 stories of encroachment as opposed to one was significant enough that the hardship criteria was not met, and he didn't think it was significant enough. He said the applicant proposed to have the encroachment and it would not have a significant impact to the most immediate abutter. He noted that the Board always said that the purpose of setback requirements was to assure sufficient light and air as well as access to the property, and he thought that the applicant was clear about the existing front porch inhibiting light, air, and access. He said he credited the applicant's removal of the front porch to improve the property and stay as close to the building coverage percentage as they could. He said the project met all the criteria and should be approved.

Mr. Parrott concurred with Mr. Mulligan. He said that the most constraining aspect of the project was the width of the lot itself. He said the house was dated and needed substantial construction to bring it up to current standards, and that the net amount of relief requested was pretty modest.

The motion **passed** by a vote of 6-1, with Mr. Hagaman voting in opposition.

4) Case 12-4	
Petitioner:	Margot L. Thompson
Property:	57 Salter Street
Assessor Plan:	Map 102, Lot 32
Zoning District:	Waterfront Business
Description:	Use an existing structure as a dwelling unit, relocating stairs, and adding a
	dormer and two $19\pm$ s.f. entrance overhangs.
Requests:	Variances and/or Special Exceptions necessary to grant the required relief
	from the Zoning Ordinance including the following variances:
a) from Section 10.321 to allow a lawful nonconforming structure to be
	extended, reconstructed or enlarged without conforming to the requirements
	of the ordinance;
b) from Section 10.440, Use #1.10 to allow a single family dwelling where the
	use is not allowed in this district;
	and variances from Section 10.311 and Section 10.531 to allow the following:
с) a lot area of $11,327 \pm$ s.f. where 20,000 s.f. is required;
d) $67' \pm$ of continuous street frontage where 100' is required;
e) a 4.1' \pm front yard where 30' is required; and
f) a 0^{2} side yard where 30' is required.

SPEAKING IN FAVOR OF THE PETITION

Attorney Peter Loughlin was present on behalf of the applicant to speak to the petition, and he introduced the owners the Thompsons. He reviewed the petition, noting that what was requested was a use similar to a garden cottage under the ADU Ordinance. He said that dwelling units were not permitted in the Waterfront District, so a use variance was required. He said the owners wanted to convert a work shop to a dwelling unit and add a kitchen. He noted that, out of the 32 lots in the neighborhood, only two were used for waterfront business. He reviewed the criteria.

Mr. Parrott asked about the applicable parking requirements, noting that there wasn't much parking space. Attorney Loughlin replied that 1.3 parking spaces were allowed per dwelling unit and that four spaces could fit in that location. Mr. Parrott said the use wasn't allowed. Chairman Rheaume said that four parking spaces would make sense if the property was zoned residential. It was further discussed. Mr. Parrott said his point was that parking spaces were not addressed in the ordinance because it was a non-allowed use and that the Board had to go by the ordinance.

Mr. Stith said the existing house would have two parking spaces and that the new dwelling would have one. Vice-Chair Johnson noted that a residential use would have to meet residential parking requirements. Mr. Parrott asked about requirements relating to backing out into the street, and it was further discussed.

Chairman Rheaume said the 1980 property tax map showed the frontage as 96 feet, yet the applicant indicated that it was only 67 feet. Attorney Loughlin said he used the dimensions on the present tax map but that there was less frontage when the property was surveyed, and the lot size was 1,000 feet more than what the tax map showed.

The zero-foot setback was discussed. Chairman Rheaume said it was almost like a negative setback because the structure went over the water line. Mr. Stith said that Salter Street was four feet, the right side setback was zero feet, and it went over the mean water line.

Chairman Rheaume noted that there were no floor plans provided and asked what would be on the first and second floors. Mr. Thompson said he was working with the Building Department about what type of internal stairs to put in. He said the top floor would have a bedroom and bath, and the second floor would have a kitchen. He said the total square footage between the two floors would be less than 600 square feet.

SPEAKING IN OPPOSITION TO THE PETITION

No one rose to speak.

SPEAKING, TO, FOR, OR AGAINST THE PETITION

Marsha McCormick of 53 Salter Street said her concern was that the structure would be another residence. She asked what would be permissible on the street that was still waterfront business and if the project would create the potential for a restaurant or similar projects.

Mr. Thompson said their property was divided and that two units were combined, and that the usage on the street had become less intense. He said they would increase it by one or two people.

No one else rose to speak, and Chairman Rheaume closed the public hearing.

DECISION OF THE BOARD

The Board discussed the setback and whether the structure was an Accessory Dwelling Unit (ADU) or a single-family dwelling. Mr. Mulligan said the dimensional relief was based on existing conditions and that the project came down to a use variance for a second residential dwelling in a neighborhood that had evolved into a residential area.

Mr. Mulligan moved to **grant** *the variances for the petition as presented and advertised, and Mr. Hagaman seconded.*

Mr. Mulligan said the dimensional relief was self-explanatory, based on the existing conditions, and that there was no physical change to the property proposed. He said it came down to a use variance and whether or not it was appropriate to have a secondary residential use on the property. He said he thought it was and that it was the same policy as ADUs. He said that granting the variances would not be contrary to the public interest and would observe the spirit

of the ordinance because the essential character of the neighborhood would not be altered and the public's health, safety, or welfare would not be affected. Substantial justice would be done because the project was a modest amount of living space added to a large property. He said the values of surrounding properties would not be diminished. He said the hardship was that the lot was unique compared to other properties in the neighborhood because it was surrounded by water on two sides and was at the end of a dead-end street. He said it was a fairly large property that didn't lend itself to permitted uses in that zone and that he saw no fair and substantial relationship between the purpose of the uses permitted in the Waterfront Business zone and their application to the property. He said the proposed use was a reasonable one that met all the criteria and that it should be granted.

Mr. Chase concurred with Mr. Mulligan and had nothing to add.

Chairman Rheaume said he would support the motion. He noted that the Waterfront Business District was an odd one and that many of the properties didn't fit the idealized waterfront business concept due to constraints such as access on narrow streets, property value increases, and so on. He said if the property currently had a business use, he would be more defensive of it, but since it had a successful history of being a residential property, he was in approval.

The motion passed by unanimous vote, 7-0.

Mr. Mulligan recused himself from the petition.

5) Case 12-5	
Petitioner:	56 Middle St LLC
Property:	56 Middle Street
Assessor Plan:	Map 126, Lot 19
Zoning Districts:	Character District 4L-1 and the Downtown Overlay District
Description:	Restore the property to a single family home,
Requests:	Variances and/or Special Exceptions necessary to grant the required relief
	from the Zoning Ordinance including the following variances:
a) from Section 10.642 and 10.5A32 to allow a residential principal use on the
	ground floor of a building; and
b) from 10.5A41.10A to allow a $1.7'\pm$ rear yard where 5' is required.
c) from Section 10.321 to allow a lawful nonconforming structure to be
	extended, reconstructed or enlarged without conforming to the requirements
	of the ordinance;

SPEAKING IN FAVOR OF THE PETITION

Attorney Tom Watson was present on behalf of the applicants to speak to the petition. He discussed the building's history and said the owners wanted to restore the building to a single-family residential use. He noted that they also wanted to replace the one-story office space in the

back with a two-car garage, including a bedroom suite on the second floor. He reviewed the criteria and said they would be met.

In response to Mr. Hagaman's questions, Attorney Watson said there was a part of the building that was currently used as office space, that the owners intended to keep the outside of the building similar to what it currently was, and that there were mixed-use commercial businesses along State Street that were near the property.

Chairman Rheaume noted the easement rights that would allow access to the back garage over neighboring lots. He asked how vehicles would get to the garage. Attorney Watson explained how a public right-of-way that the applicant had rights to use.

SPEAKING IN OPPOSITION TO THE PETITION AND/OR SPEAKING, TO, FOR, OR AGAINST THE PETITION

No one rose to speak, and Chairman Rheaume closed the public hearing.

DECISION OF THE BOARD

Mr. Formella moved to **grant** the variances for the petition as presented and advertised, and *Vice-Chair Johnson seconded*.

Mr. Formella noted that it was a self-explanatory request for a use variance for residential on the first floor. He said that granting the variances would not be contrary to the public interest and would observe the spirit of the ordinance. He said that allowing a residential use on the first floor would not alter the essential character of the neighborhood, pointing out that it was on the edge of the Downtown Overlay District and that there were residential uses nearby. He said it looked like a residential use and wouldn't threaten the public's health, safety, or welfare. He said that granting the variances would do substantial justice because the loss to the applicant would outweigh any gain to the public. He said there was no evidence to suggest that the value of surrounding property values would not be diminished. He said the hardship was that there were special conditions about the property, including that it was on the edge of the Downtown Overlay District and was originally built as a single-family home. He said the Board was sort of restoring the property to its original purpose, so there was no real and substantial relationship between the purpose of the use limitation to maintain economic vitality of the area. He said the proposed use was a reasonable one and should be approved.

Vice-Chair Johnson concurred with Mr. Formella, noting that it was important to recognize that there were transition buffer zones in hard-lined zones and that the Downtown Overlay District had the same perimeter as the property. He said it was an intangible line, not a hard line, and noted that properties went both ways on either side of the overlay. He said it was a perfect place for the use and that the project should be approved.

Chairman Rheaume said he would support the motion, noting that the new addition with a garage was a modest addition and that, even though it was a tight setback, it was a very short distance and wouldn't affect the public's light and air.

The motion **passed** by unanimous vote, 6-0.

V. OTHER BUSINESS

There was no other business.

VI. ADJOURMENT

It was moved, seconded, and passed by unanimous vote to **adjourn** the meeting at 9:40 p.m.

Respectfully submitted,

Joann Breault BOA Recording Secretary

PLANNING DEPARTMENT - BOARD OF ADJUSTMENT

ACTION SHEET

TO: John P. Bohenko, City Manager

FROM: Mary Koepenick, Planning Department

- RE: Actions Taken by the Portsmouth Board of Adjustment at its regular meeting on December 18, 2018 in the Eileen Dondero Foley Council Chambers, Municipal Complex, One Junkins Avenue, Portsmouth, New Hampshire.
- **PRESENT:** Chairman David Rheaume, Vice Chairman Jeremiah Johnson, Arthur Parrott, John Formella, Peter McDonell, Christopher Mulligan, Alternate Chase Hagaman

EXCUSED: Jim Lee, Alternate Phyllis Eldridge

I. ELECTION OF OFFICERS

It was moved, seconded and passed by unanimous voice vote to reelect David Rheaume as Chairman and Jeremiah Johnson as Vice-Chairman to serve until the next Election of Officers.

II. APPROVAL OF MINUTES

A) November 20, 2018

Action: The Board voted to accept the Minutes of the November 20, 2018 meeting as amended.

III. PUBLIC HEARINGS - OLD BUSINESS

A) Case 11-1	
Petitioners:	Ryan and Karen Baker
Property:	137 Wibird Street
Assessor Plan:	Map 134, Lot 48
Zoning District:	General Residence A
Description:	Construct semi-attached garage.
Requests:	Variances and/or Special Exceptions necessary to grant the required relief
	from the Zoning Ordinance including variances from Section 10.521 to allow
	the following:

a) a 2.5' *left side yard* where 10' is required; and
b) 27%± building coverage where 25% is the maximum allowed. (*This petition was tabled at the November 20, 2018 meeting and has been revised with the changes in italics above.*

Action:

The Board voted to remove the application from the table and, after considering the revisions, voted to **grant** the revised petition as presented and advertised with the following stipulation:

Stipulation:

• The left side yard is granted as 2.5' *plus or minus a maximum of 6*" to allow for changes in construction circumstances that would determine the final setback.

Review Criteria:

The petition was granted for the following reasons:

- Granting the variances will not be contrary to the public interest and the spirit of the
 ordinance will be observed. A modest proposal in a well-established neighborhood, with
 similar structures close to the property line, will not alter the essential character of the
 neighborhood nor threaten the public health safety or welfare.
- Substantial justice will be done as there will be a clear benefit to the property owner in granting the petition with no resulting harm to the general public.
- The value of surrounding properties will not be diminished. The proposed will be a modest garage, not over-built for the lot and in a logical location, which will blend with the existing structure on the lot and with the neighborhood.
- Literal enforcement of the ordinance would result in unnecessary hardship due to special conditions of the property which include the placement of an existing larger house on a small lot so that the only logical location for a new garage requires relief. Adding a garage is a reasonable use of the property.

IV. PUBLIC HEARINGS - NEW BUSINESS

1) Case 12-1	
Petitioners:	Jon R. & Karin E. Allard
Property:	24 Burkitt Street
Assessor Plan:	Map 160, Lot 23
Zoning District:	General Residence A
Description:	Replace an existing rear porch with a $10^{2} \pm x 22^{2} \pm enclosed$ porch and stairs.
Requests:	Variances and/or Special Exceptions necessary to grant the required relief
	from the Zoning Ordinance including the following variances:
	a) From Section 10.521 to allow a $5' \pm \text{left}$ side yard where 10' is required; and

b) From Section 10.321 to allow a lawful nonconforming structure to be extended, reconstructed or enlarged without conforming to the requirements of the ordinance.

Action:

The Board voted to **grant** the petition as presented and advertised with the following stipulation:

Stipulation:

• The left side yard setback may be adjusted as necessary to ensure that the proposed stairs and landing meet the minimum dimensions necessary to comply with the Building Code.

Review Criteria:

The petition was granted for the following reasons:

- Granting the variances will not be contrary to the public interest and the spirit of the ordinance will be observed as replacing the porch will not affect the essential character of the neighborhood.
- Substantial justice will be done as the loss to the applicant if required to strictly adhere to the side yard requirement would far outweigh any corresponding benefit to the general public.
- The new construction should enhance property values in the neighborhood and the most directly affect abutter expressed support for the project.
- Literal enforcement of the ordinance would result in unnecessary hardship due to a special distinguishing condition of the property on which the existing house and porch are already nonconforming. The proposal is to replace the existing deficient porch with a modern structure and a better access point and the additional encroachment is not significant. A residential use in a residential zone is a reasonable use of the property.

.....

2) Case 12-2	
Petitioners:	Jason R. and Natasha A. Karlin
Property:	88 Lincoln Avenue
Assessor Plan:	Map 113, Lot 12
Zoning District:	General Residence A
Description:	Replace a detached garage with a garage plus attic and construct a two and a
	half story rear addition.
Requests:	Variances and/or Special Exceptions necessary to grant the required relief
	from the Zoning Ordinance including variances from the following:
	a) from Section 10.521 to allow a rear yard of $3'7'' \pm$ where 20' is required;
	b) from Section 10.521 to allow 35%± building coverage where 25% is the maximum allowed; and
	c) from Section 10.321 to allow a lawful nonconforming structure to be
	extended, reconstructed or enlarged without conforming to the requirements of the ordinance.

Action:

The Board voted to **grant** the petition as presented and advertised.

Review Criteria:

The petition was granted for the following reasons:

- Granting the variances will not be contrary to the public interest and the spirit of the ordinance will be observed. While the proposed addition is substantial, the size will not alter the essential character of the neighborhood and there is nothing in the proposal that will threaten the public health, safety or welfare.
- Substantial justice will be done as granting the petition will benefit the applicant by providing a reasonable amount of additional living space with no detriment to the general public.
- The value of surrounding properties will not be diminished by a new structure and a number of neighbors have indicated support for the project.
- Literal enforcement of the ordinance would result in unnecessary hardship due to special conditions of the property which include the impact of setbacks on a corner lot and the siting of the existing building, which the applicant has mitigated by moving the mass of the addition toward the center of the property. With these conditions, there is no fair and substantial relationship between the general public purposes of the ordinance provisions as to setback and building coverage requirements and their specific application to the property. The proposed use in a residential area is a reasonable one.

.....

3) Case 12-3	
Petitioners:	Jennifer & Dylan Thomas
Property:	279 Wibird Street
Assessor Plan:	Map 133, Lot 35
Zoning District:	General Residence A
Description:	Construct a mudroom and $24' \pm x 26' \pm$ garage with second floor living space.
Requests:	Variances and/or Special Exceptions necessary to grant the required relief
	from the Zoning Ordinance including the following variances:
а) from Section 10.521 to allow a right side yard of $5'3'' \pm$ where 10' is required;
b) from Section 10.521 to allow 26% building coverage; and
с) from Section 10.321 to allow a nonconforming structure to be extended, reconstructed or enlarged without conforming to the requirements of the ordinance

Action:

The Board voted to grant the petition as presented and advertised.

Review Criteria:

The petition was granted for the following reasons:

- Granting the variances will not be contrary to the public interest and the spirit of the
 ordinance will be observed. The essential residential character of the neighborhood will
 not be changed by what is proposed, nor will the public health, safety or welfare be
 threatened by the requested building coverage increase and setback relief.
- Substantial justice will be done as the harm to the applicant by requiring strict adherence to the ordinance would outweigh any possible detriment to the general public.
- Granting the variances and constructing an attractive addition will not diminish the value of surrounding properties and the most immediate abutter will not be significantly impacted.
- A hardship is created in achieving full use of the property due to the special conditions of the lot which include a large structure on a narrow lot and lot lines angled to create issues in access and egress to the garage with an appropriate turning radius. The proposal represents a minimal increase in building coverage and a slight improvement over the existing setback. Removal of the existing porch will also increase access to sufficient light and air, one of the purposes of setback requirements. For these reasons there is no fair and substantial relationship between the purposes of the ordinance provisions and their specific application to this property.

4) Case 12-4	
Petitioner:	Margot L. Thompson
Property:	57 Salter Street
Assessor Plan:	Map 102, Lot 32
Zoning District:	Waterfront Business
Description:	Use an existing structure as a dwelling unit, relocating stairs, and adding a
	dormer and two $19\pm$ s.f. entrance overhangs.
Requests:	Variances and/or Special Exceptions necessary to grant the required relief
	from the Zoning Ordinance including the following variances:
;	a) from Section 10.321 to allow a lawful nonconforming structure to be
	extended, reconstructed or enlarged without conforming to the requirements
	of the ordinance;
1	b) from Section 10.440, Use #1.10 to allow a single family dwelling where the
	use is not allowed in this district;
	and variances from Section 10.311 and Section 10.531 to allow the following:
(c) a lot area of $11,327 \pm \text{s.f.}$ where 20,000 s.f. is required;
(d) $67' \pm \text{ of }$ continuous street frontage where 100' is required;
	e) a 4.1' \pm front yard where 30' is required; and
1	f) a $0' \pm$ side yard where 30' is required.
Action	

Action:

The Board voted to grant the petition as presented and advertised.

Review Criteria:

The petition was granted for the following reasons:

- Granting the variances will not be contrary to the public interest and the spirit of the
 ordinance will be observed. With no footprint change to the property, the essential
 character of the neighborhood will not altered, nor will the public health, safety or
 welfare be threatened.
- Substantial justice will be done as the gain to the applicant in granting the variances will not result in a corresponding detriment to the general public from a modest amount of living space added to the property.
- The small enhancements to the existing structure will not diminish the value of surrounding properties.
- Literal enforcement of the ordinance would result in unnecessary hardship due to special conditions of the property. These include its location at the end of a dead-end street bordered on two sides by water. This is a fairly large property in a district in which many properties don't fit the idealized waterfront business concept due to constraints such as access on narrow streets so that there is no fair and substantial relationship between the purposes of the uses permitted in the zone and their application to the property and the proposed use is a reasonable one.

5) Case 12-5	
Petitioner:	56 Middle St LLC
Property:	56 Middle Street
Assessor Plan:	Map 126, Lot 19
Zoning Districts:	Character District 4L-1 and the Downtown Overlay District
Description:	Restore the property to a single family home,
Requests:	Variances and/or Special Exceptions necessary to grant the required relief
	from the Zoning Ordinance including the following variances:
a	from Section 10.642 and 10.5A32 to allow a residential principal use on the
	ground floor of a building; and
b) from 10.5A41.10A to allow a 1.7^{+} rear yard where 5' is required.
c) from Section 10.321 to allow a lawful nonconforming structure to be
	extended, reconstructed or enlarged without conforming to the requirements
	of the ordinance;

Action:

The Board voted to grant the petition as presented and advertised.

Review Criteria:

The petition was granted for the following reasons:

Granting the variances will not be contrary to the public interest and the spirit of the
ordinance will be observed. The required setback relief covers only a short distance along
a lengthy property line. Allowing a residential use on the first floor, with nearby

residential uses, will not alter the essential character of the neighborhood nor threaten the public's health, safety, or welfare.

- Substantial justice will be done as the loss to the applicant if the petition were denied would not be outweighed by any benefit to the general public.
- Restoring the property to a single family home will not diminish the value of surrounding properties.
- Literal enforcement of the ordinance would result in unnecessary hardship due to special conditions of the property, which include the fact that it is on the periphery of the Downtown Overlay District and its long historical use as a single family home. Granting the variances will restore the property to its original purpose so that there is no fair and substantial relationship between the purpose of the use limitation and its specific application to the property. With nearby similar properties, this is a reasonable use.

V. OTHER BUSINESS

No other business was presented.

VI. ADJOURMENT

It was moved, seconded and passed to adjourn the meeting at 9:40 p.m.

Respectfully submitted,

Mary E. Koepenick, Secretary

Building: Additions or Renovations, Commercial or Residential

35117



Applicant Margot L. Thompson

Location

57 SALTER ST

Portsmouth, NH 03801

View location details (/locations/27627)

Created

Nov 28, 2018

Status

Active

Expires

Aug 19, 2020

Details Files (0)

Project Information

Lot Area (s.f.) *

11,327

Lot Area Source 🕑

Ambit Survey

Cost of ALL Construction in whole numbers - no dollar signs or decimals (please do NOT include MEP costs) * 😧

124,000

Cost of FOUNDATION construction only in whole numbers -- no dollar signs or decimals * 🕑

0

Brief Description of Existing Land Use * 🕑

Single family home with detached 16 x 21 free standing, 1.5 story boathouse structure converted to home office. Note: No permit approved for the conversion of boathouse into conditioned space.

Detailed Description of Proposed Work *

Residential Alter/Addition: Convert existing detached outbuilding into new dwelling unit Project to include:

Selective demolition of portions of the existing 1.5 story structure. Demolition to include removal of existing exterior stairs leading to second floor, Removal of masonry chimney and portion of south roof, removal of all windows and doors. Interior demolition to include removal of interior plumbing fixtures and interior walls as per plan by Somma, Sheet D1.0 dated April 23, 2019. Construct new south dormer addition, New exterior landing and stairs on north elevation, Frame in new second floor door opening, Construct new entry overhangs and install new doors and windows as plan by Somma, Sheet A1.1, dated April 23, 2019, and per Sheet S1, Framing Plans and Framing Details Construction includes the installation of new cable railing system and mahogany posts on existing deck/dock structure along with the installation of a new retractable rear awning. All work shall be completed in compliance with HDC Approval granted February 06, 2019 and as per BOA Approval granted December 18, 2018.

NOTE: See State NHDES Wetlands and Non-site specific permit #2019-01730 for the relocation of deck/landings and stairs and new overhangs.

75 SALTER STREET

Check here if this requires approval from the Zoning Board of Adjustment $\ensuremath{\textcircled{\sc S}}$

Check here if this requires approval from the Historic District Commission $\ensuremath{\mathnormal{S}}$

Check here if this is requires approval from the Planning Board @

If your project is within the Historic District, please check here if your project is a replacement–in-kind (with the same material, profile and appearance).

Existing Buildings/Structures (REQUIRED)

Building / Structure Description	Total Gross Floor Area (s.f.)	Area of Footprint (s.f.)	
Single family home	4,850	2,004	
Outbuilding used for office	690	345	

Existing Yards, Coverage, Parking, and Wetlands (REQUIRED)

Principal Front Yard (ft) 🚱

60

--

Secondary Front Yard (ft) 😧

5

Rear Yard (ft) 🕑

20

Right Side Yard (ft) 🚱

20

Left Side Yard (ft) 😧

4

Total # of Residential Units *

1

```
Number of Parking Spaces *
```

5

```
Number of Loading Spaces
```

2

```
Area of Surface Parking & Driveways (sq ft) * 🕑
```

1,603

Total Building Area (sq ft) * 😧

3,000

```
Other Impervious Surface Area (sq ft) * 🚱
```

0

Is all or a portion of the property located in the wetland area and/or within 100' of the wetland boundary?

Proposed Building/Structures (REQUIRED)

Building / Structure Description	Total Gross Floor Area (sq ft)	Area of Footprint (s.f.)	
new stairs and door overhangs and dormer	55	55	

Proposed Yards, Coverage, Parking and Wetlands (REQUIRED)

```
Principal Front Yard (ft) @
60
```

```
Secondary Front Yard (ft) 😯
```

0

Rear Yard (ft) 😯

20

```
Right Side Yard (ft) 🚱
```

20

```
Left Side Yard (ft) 😧
```

4

```
Total # of Residential Units * 🕑
```

1

```
Number of Parking Spaces * 🚱
```

5

```
Number of Loading Spaces 🕑
```

2

Area of Surface Parking & Driveways (sq ft) * 🕑

1,600

Total Building Area (sq ft) * 😧

2,500

Other Impervious Surface Area (sq ft) * 😧

0

Are you proposing to do any work in the wetland area or within 100' of the wetland boundary?

General Contractor Information

General Contractor Name

unknown

General Contractor Business Name

--

Mailing Address

--

Phone Number

--

Email address

--

--

Contractor has current workmen's compensation insurance or substantial equivalent.

Contractor has current liability insurance or substantial equivalent. @

Engineer Information

Engineer Name Ambit Engineering

Engineer Business Name

--

Mailing Address

200 Griffin Rd

Phone Number

436-9282

Email address

jrc@ambitengineering.com

Registration No

--

Engineer has current workmen's compensation insurance or substantial equivalent. **@**

Engineer has current liability insurance or substantial equivalent. **@**

Architect Information

Architect Name Jennifer Ramsey

Architect Business Name

Somma Studios

Mailing Address

PO Box 4273, Portsmouth, NH 03802-4273

Phone Number

603-766-3760

Registration No

--

Email address jramsey@sommastudios.com

```
Architect has current workmen's compensation insurance or substantial equivalent.
```

Architect has current liability insurance of substantial equivalent.

Additional Construction Information

Sewerage System

City

City Water?

 \mathbf{V}

Fire Sprinkler System? (Separate Permit/Plans Required)

--

Fire Alarm System? (Separate Permit/Plans Required)

--

Is this a RESIDENTIAL dwelling built before 1978? ☑

Is this a COMMERCIAL structure built before 1978 that will be used for CHILD CARE OCCUPANCY?

If you checked Yes to either of the previous two questions, is the contractor for this project an EPA-certified RRP contractor? **@**

--

Total area to be demolished (sq. ft.)

--

Total Demolition Cost (\$)

0

National Flood Insurance Program Data

Map Panel # 330,150,278

FIRM Zone

AE

Elevation of lowest floor (feet (NGVD)) 8.9

Elevation Certificate Submitted **@**

Is addition in a Special Flood Hazard Area (SFHA)? @

--

Plan Submission

I understand that this application will not be considered complete until I have provided the required plans as described above. (You will be prompted at the next screen to upload your plans.) *

Acknowledgement

I certify that the information given is true and correct to the best of my knowledge. No change from the information in this application will be made without approval of the Building Inspector. Construction activities shall not commence until the Building Permit is issued. I realize that when all necessary approvals have been acquired, a Building Permit may be granted by the Building Inspector to allow construction in conformance with this application and the plans/specifications submitted in support of said construction only. I further acknowledge that the proposed structure shall not be occupied or otherwise utilized without the issuance of a Building Certificate of Occupancy and only after all necessary inspections have been requested and completed. I am also aware that the disposal of waste generated from this project is my responsibility and not part of the City's Trash/Recycling Program. *

 \checkmark

By checking this box, I agree that this is equivalent to a handwritten signature and is binding for all purposes related to this transaction *

I hereby certify that as the applicant for permit, I am the *

Owner's authorized agent

Base Zoning District

Waterfront Business (WB)

Base Zoning District 2 @ Waterfront Business (WB)

Historic District

 \mathbf{V}

Flood Plain District

--

Downtown Overlay District

--

Osprey Landing Overlay District

--

Airport Approach Overlay District

--

Waterfront Use Overlay District

--

North End Incentive Overlay District

--

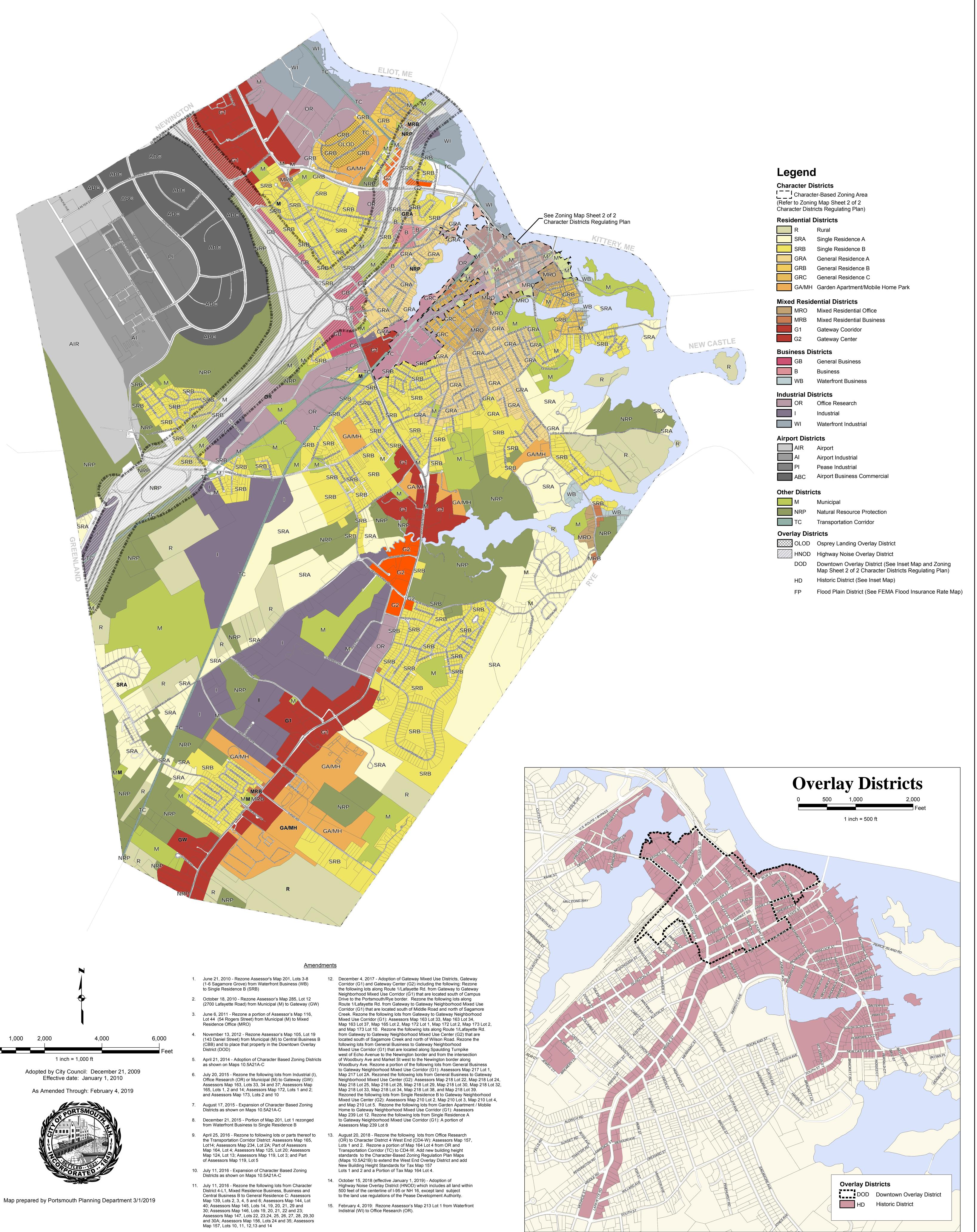
West End Incentive Overlay District

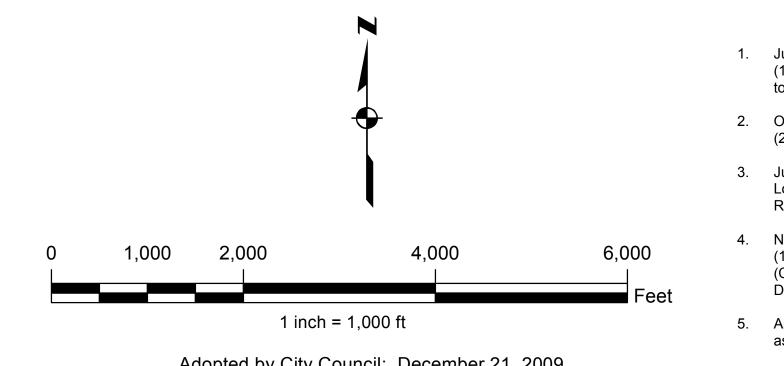
--

Documents

Building Permit Issued Aug 20, 2019

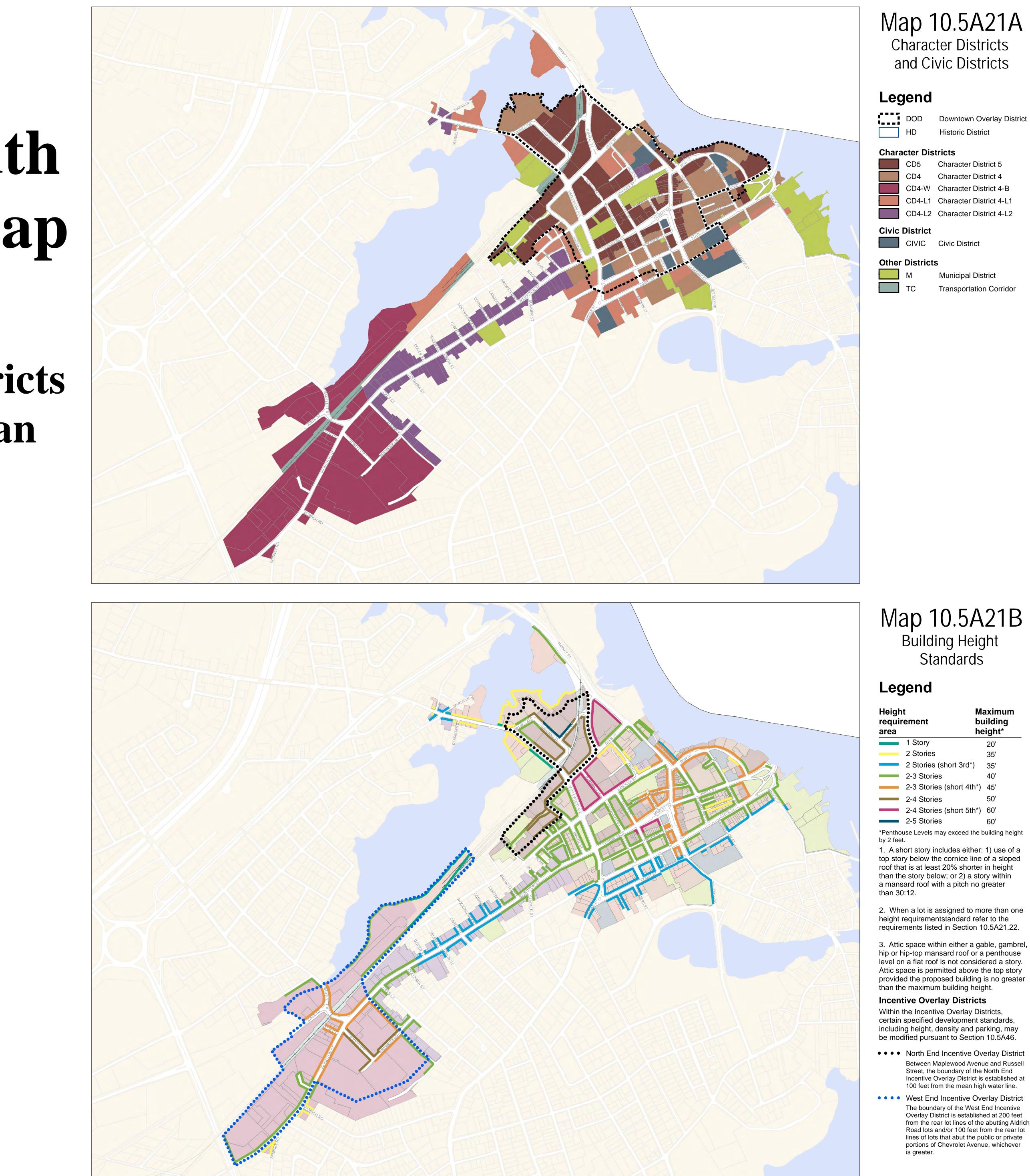
City of Portsmouth Zoning Map Sheet 1 of 2

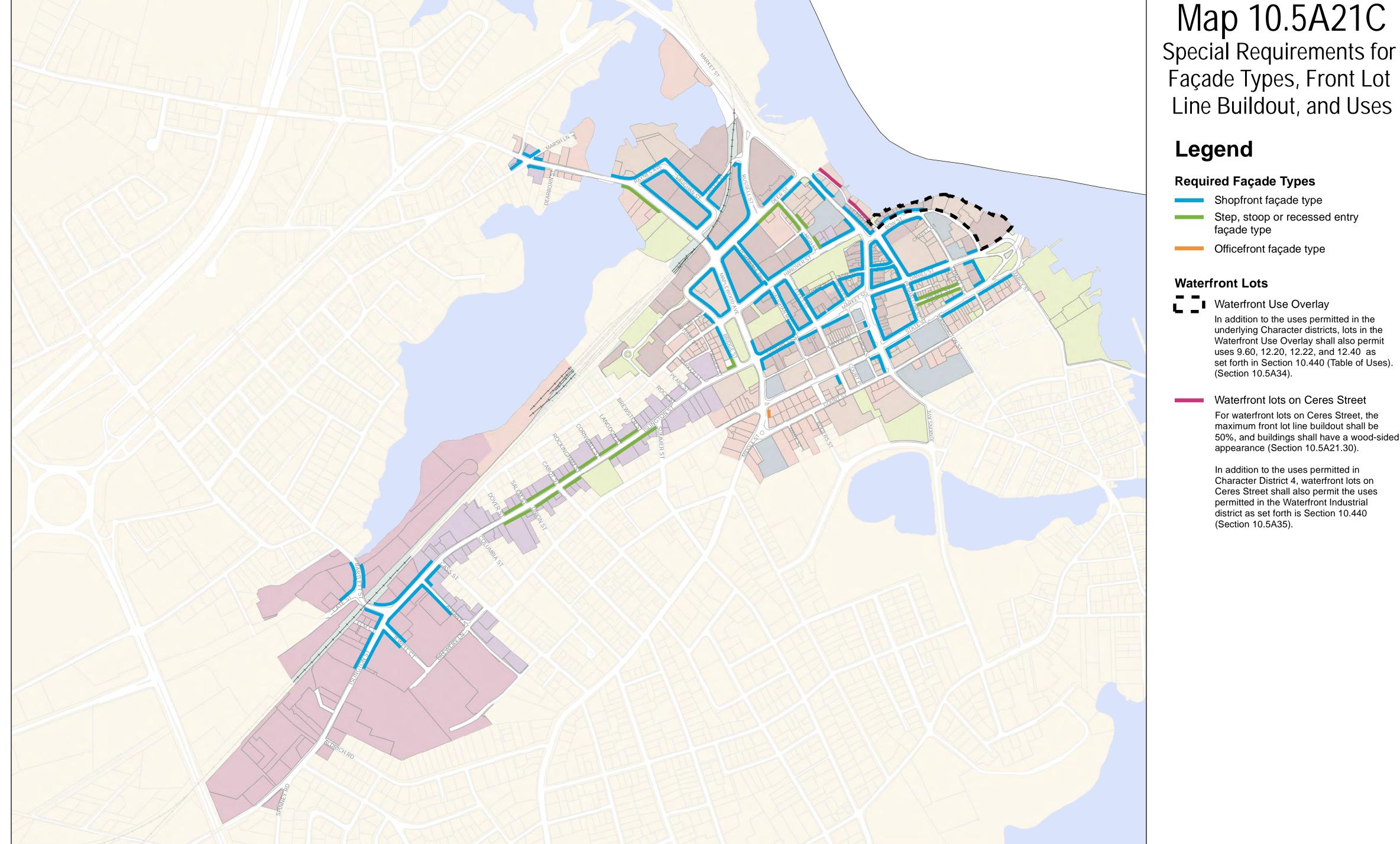






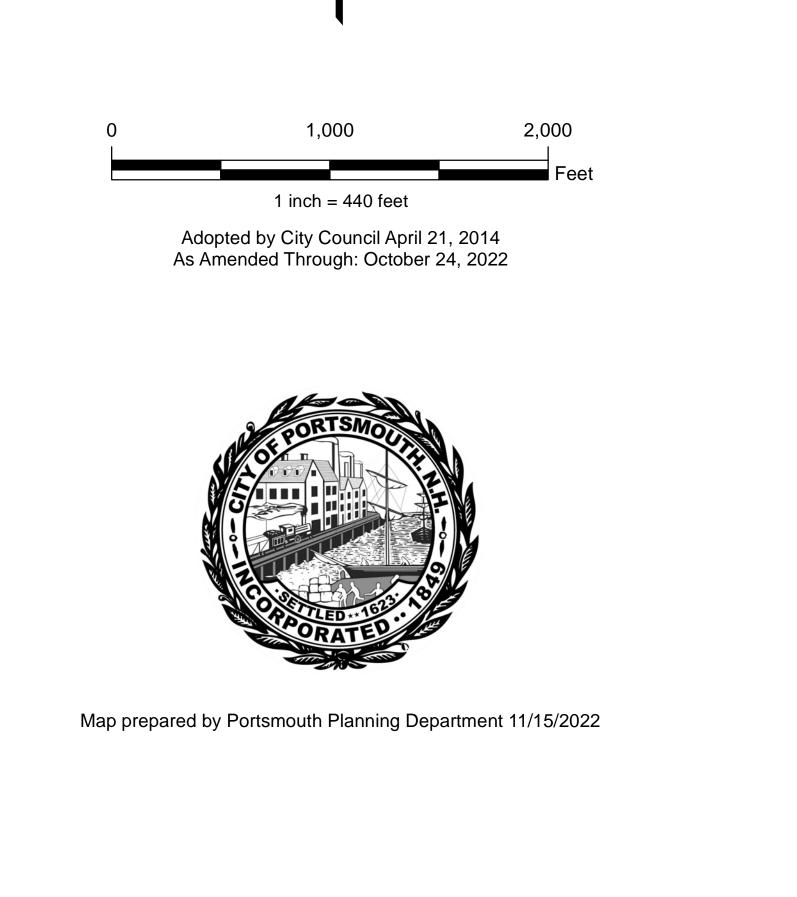
City of Portsmouth Zoning Map Sheet 2 of 2 **Character Districts Regulating Plan**





Overlay District is established at 200 feet from the rear lot lines of the abutting Aldrich Road lots and/or 100 feet from the rear lot lines of lots that abut the public or private

Map 10.5A21C Special Requirements for Façade Types, Front Lot



In addition to the uses permitted in the underlying Character districts, lots in the Waterfront Use Overlay shall also permit uses 9.60, 12.20, 12.22, and 12.40 as set forth in Section 10.440 (Table of Uses).

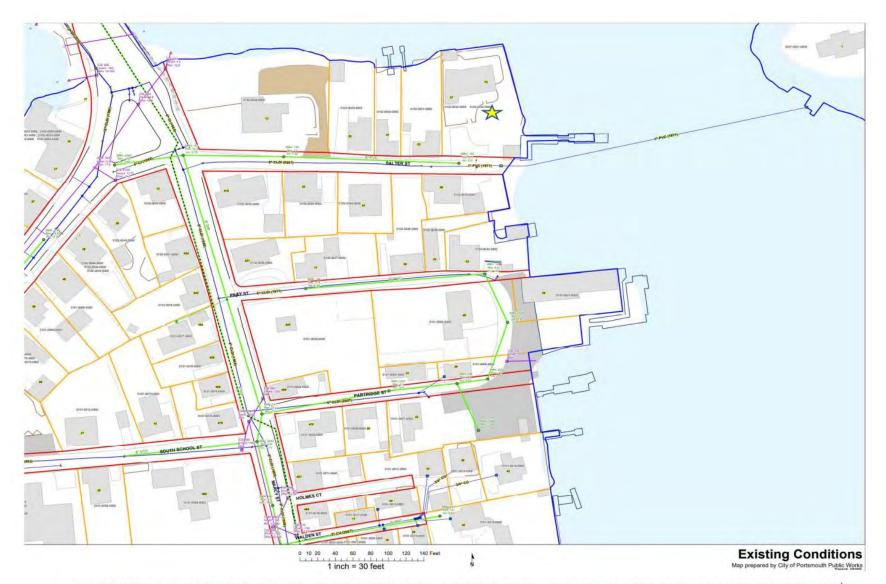
For waterfront lots on Ceres Street, the maximum front lot line buildout shall be 50%, and buildings shall have a wood-sided

Character District 4, waterfront lots on Ceres Street shall also permit the uses permitted in the Waterfront Industrial district as set forth is Section 10.440



Evidence of Municipalities – 57 Salter Street, Tax Map 102, Lot 32

City of Portsmouth Municipal Water (blue), Sewer (green), and Drain (purple) utilities on Salter Street.



City of Portsmouth Public Works Map showing Water (Blue), Sewer (Green), and Drain (Purple) facilities in the area of 57 Salter Street (🖈)

CITY OF POR MOUTH, N.H. - BUREAU OF INSI 431-2000 Ext. 243 1 JUNKINS AVENUE ELECTRICAL PERMIT Permit # 71-5+4-2 Plans Submitted Blag. Permit # 4459 Address 57 Salten ST Contractor Regar Electi Address fonts meth Owner Ned Thompson License # 132 Phone # 436-9015 Fee Amount: 87-Paid: Check Cash Other 19 Amount \$ 87 Collected By Date ____ BUILDING DATA No of Stories_ Use: Residential Business Industrial Other No. of Residential Units Type of Installation: New Alteration Repair Other Other Wiring Method NM AC MC Busduct Conduit __ Type Fire Detection: Services Lighting Fixtures 101tage/Phase Amperage 120/240 14 2007 11 1009 System Individual Detectors #. Conductors No A. Flourescent 2 B. Incandescent 74 C. Other **Temporary Services** oltage/Phase Amperage Conductors 107 Receptacles 90 Switches Emergency/Exit Lights #_ Ranges Air Cond./HVAC Drvers No. of Meters H.P. Voltage/Phase Dishwashers Type/Unit Amperage 100 A 200 A Disposals Water Heaters 14 Signs Other Generators Size of Grding Electrode Conductor_ Switchboard/Panel Boards Transformers Amperage Conductors age/Phase Size Swimming Pools No (Installed in Conformance with NEC 680) Motors HP Voltage/Phase Conductors **Electric Heat** FANS **Oil or Gas Furnace** Baseboard Electric Boiler Other. No. No. Wattage

Evidence of Electrical Service – City of Portsmouth Electrical Permit No. 4459 (5-14-1991)

Applicant certifies that all information given is correct and that all pertinent electrical ordinances will be complied with in performing the work for which this permit is issued.

Work must begin within six (6) months of permit issuance or the permit shall become invalid.

Description of Work 1009 Service for Bost hause '200 4 Service for House Illan Bishop Signature of Applicant or 5-14-91 Date the C. Lo Signature of Building Official Authorized Representative

Nough of Lange Home with Livelt S.A. System (needs permit) Nx And VANIOUS types of Boxen I Sixtumen. very next 6-14-91 work, of To cover 155 2200 Floor, 7/24/91 leigh in of "cutbuilding" (shop-office) messy (owner's work) but adequates flex 8-30-91 Final INSP. All electrical ok for use. OBosement Lighting Not complete yet. 3 system smoke detectors by He seccurity does not dave 4 UL Listed control. 8-30-91 HVA has replaced toma mode 3 P.M. control with UL Listed Fina Buny control used only son Sinc at this time. Of for temp. C.O. 1. ...

DATE 52 -1 CITY OF PORTSMOUTH, NII PERMIT NC ; 7-24-91 INWALL INSP. of BOAT HOUSE -NOTS: -> U.G. BID DRAIN + Seven DONG ON PERMIT SIZ 5-16-917 Date of Issue Plumbing / Mechanical Permit 7-23-91 591 Bureau of Inspection, 431-2000 ext. 264 Location of Work: 57 SALter Street BOAT HOUSE 10 # AIRON WASte +Vent FROM 1St Floor DANdy ((Building and Unit) Thompson Owners Name: Ned To Vent Through Root, EOR) Contractor: Knights P+H Twe Address: 1475 Elwyn Rd Phone: 436-40 100 \$ ANR ON M+C MECHANICAL PLUMBING QUAN. FEE FIXTURE FIXTURE QUAN. FEE GAS PIPING SYSTEM WASTE & VENT SYSTEM Boiler WATER DIST. SYSTEM **Clothes Dryer Backflow Preventer Conversion Burner** Bath Tub Floor Furnace Bidet Forced Air System Boiler Coffee Machine Grill Dishwasher Oven Disposal Range: Com. Dom. **Drinking Fountain** Steam Table Fire Sprinkler System (Limited Area) ; # Heads Unit Heater Wall Heater Floor Drain Water Heater Hot Tub Misc. Fixtures Humidifier Ice Machine Jaccuzzi Lawn Sprinkler System Roof Drain Sewage Ejector MECH. FEE \$ Shower Sill Cock 8.00 TOTAL PERMIT FEE \$ 16= SINKS: Bar Sink Hand Sink Chk. # ____ Cash 🖂 nha Kitchen Sink Lavatory 4.00 Permit Holder: (1994 Mop / Laundry Sink (Taking Responsibility Ear The Work) Pot Sink (3 Bay) (Lic. #) Vegetable Sink Soda Machine / Foutn. Wtr Code Official: Special Waste Tank or Heater Urinal The Permit Holder shall be responsible for notifying the Code Offic Washing Machine 48 hours in advance for ROUGH AND FINAL Inspections and Water Closet certilies that the work will be installed to the applicable codes. 4,00 Misc. Fixtures The Permit Holder further certifies that all information given herein is correct and accurate. PLUMB. FEE \$16.00

Evidence of Sanitary Sewer Connection – Unit 2 – City of Portsmouth Plumbing/Mechanical Permit No. 591 (7-23-1991)

Evidence of Gas Service – City of Portsmouth Residential Plumbing/Mechanical/Gas Permit No. PMGR-20-483 (10-5-20)

City of Portsmouth Residential Plumbing/Mechanical/Gas Inspection Department 1 Junkins Avenue Portsmouth. NH 03801 803-610-7243	Permit Number: PMGR-20-483 Date of Issue: October 5, 2020 Expires: October 5, 2021 Const. Cost: \$2000
Owner: THOMPSON MARGOT L Applicant: Luis Galinchi Contractor: Luis Galinchi Company: Express P&H Phone 9: 6037656773 Location: 57 SALTER ST Map/Lot: 0102-0032-0000-	
Description of Plumbing Work: First floor rough in 1/2 bath, 2nd floor 3/4 bath, and laundry	
Description of Mechanical/Gas Work: Gas hot water heater, gas fireplace, gas gntl ,2 mini splits	
Remarks:	
÷-	
*	
The PERMIT HOLDER has read this permit, the permit application, and the Building Official's marked-up plans and agree conditions or requirements indicated hwence, and any stipulations imposed by a Land Use Baard in conjunction with th Permits. Buildings shall not be occupied unit ALL inspections (BULDNO, ELECTRICAL, PLUMBING, MECHANICAL, an issued. By signing this permit, the overer or hisher presentative (Permit Holder), authorizes property access by city o and property fax assessments during and/or after the construction process.	e project. The CONTRACTOR shall be responsible rtificate of Occupancy is required for all Building id FIRE) are complete and Occupancy has been
The Permit Card Shall Be Posted and Visible From the Street	During Construction.

Code Official:

This is an e-permit. To learn more, scan this barcode or visit portsmouthnh, viewpointcloud, com/#/records/49399

LOTS IN WATERFRONT BUSINESS DISTRICT

Lot #	Address	Acreage	Frontage	Waterfront Business District (Y/N)
1	54 Pray	0.145	52' on Pray	Y
2	40 Pray	0.395	160' on Pray	Y
3	445 Marcy	0.343	147' on Pray; 102' on Marcy and 62.44 on Pray	Ν
4	469 Marcy (corner of Partridge)	0.041	88' on Partridge	Ν
5	31 Partridge	0.037	66' on Partridge	N
6	39 Partridge	0.057	105' on Partridge	Ν
9	475 Marcy	0.098	38' on Partridge; 58' on Marcy	Ν
10	32 Partridge	0.234	135' on Partridge	Y
11	491 Marcy (corner of Holmes)	0.071	37' on Marcy; 82' on Holmes	N
12	33 Holmes	0.106	57'+ on Holmes	Ν
13	39 Holmes	0.058	0' on Holmes	Y
14	43 Holmes	0.126	0' on Holmes	Y
18	30 Walden	0.290	App. 25' end of Walden	Ν
19	28 Walden	0.065	33.8' on Walden	N
20	18 Walden	0.096	50' on Walden	N
21	0 Walden	0.02	11' on Walden	Ν
22	513 Marcy St.	0.112	48' on Walden; 22' and 82' on Marcy	N
22A	535 Marcy	.034	33' on Marcy	(Municipal)

TAX MAP 101

Lot #	Address	Acreage	Frontage	Waterfront Business District (Y/N)
28	13 Salter	0.458	146' on Salter	Y
29	35 Salter	0.130	51.4' on Salter	Y
30	41 Salter	0.073	30' on Salter	Y
31	53 Salter	0.121	47" on Salter	Y
32	57 Salter	0.246	96' on Salter	Y
33	56 Salter	0.130	90.89' on Salter	Y
34	24 Salter	0.108	62.35' on Salter	N
34A	34 Salter	0.104	60' on Salter	N
35	419 Marcy	0.149	90' on Salter; 85' on Marcy	N
36	457 Marcy	0.99	55.7' on Marcy; 67' on Pray	N
37	17 Pray	0.170	99.5' on Pray	N
38	39 Pray	0.116	35.19' on Salter; 52' on Pray	N
39	45 Pray	0.52	22' on Pray	Y
40	53 Pray	0.95	67.6' on Pray	Y

Note: On Walden Street, Lots 16, 17, 18 and 12 are not in WFB Lots 22, 21, 20 and 19 are not in WFB; Lot 22A is zoned Municipal (Pumping station)

Median Size of ALL Lots (32)	0.1185 ac	5,161 s.f.
Median Size of Lots IN WBD (13)	0.1450 ac	6,316 s.f.
Median Size of Lots NOT in WBD (18)	0.1050 ac	4,574 s.f.

The State of New Hampshire
Department of Environmental Services







May 15, 2023

Peter Britz Portsmouth Planning Department 1 Junkins Ave Portsmouth Nh 03801

Re: Wetlands Bureau, NHDES File Number: 2021-02034 Subject Property: 57 Salter St, Portsmouth, Tax Map #102, Lot #32

Dear Mr. Britz:

It has come to the attention of the NH Department of Environmental Services (NHDES) Wetlands Bureau that the City of Portsmouth is hesitant to issue a building permit for the relocation of the residential structure on the lot referenced above until it receives confirmation that the owners of the structure have met the NHDES permitting requirements under RSA 482-A. I am writing to confirm that NHDES and the owners have entered into a settlement agreement that will result in the restoration of the site in order to come into compliance with RSA 482-A through the relocation of the residential structure. This work will be completed under a Restoration Approval and no other Wetlands Permits will be required for this specific restoration work from NHDES.

If you have any questions, please contact David Price at David.A.Price@des.nh.gov or (603) 559-1514.

Sincerely,

Darlene Forst Administrator, Wetlands Bureau Land Resources Management, Water Division

cc: Margot & Edward Thompson
 James J. Steinkrauss, Rath, Young, & Pignatelli, P.C.
 Christopher G. Aslin, NHDOJ
 Municipal Clerk/Conservation Commission/Code Enforcement