RAYNES AVENUE LETTER OF AGENDA

We respectfully submit this Application for Work Session 8.

1.0 Cover and Contents

2.0 Views of Mixed Use and Hotel Buildings

3.0 Elevations and Details

4.0 Reference Pages

Floor Plans

Roof Plan

Site Plans

Building and Site Data

Parking System

Thank you for your consideration. Sincerely,

Carla Goodknight, AIA, NCARB Principal, CJ Architects









PORTSMOUTH, NEW HAMPSHIRE

MAPLEWOOD BRIDGE VIEW







PORTSMOUTH, NEW HAMPSHIRE

RAYNES AVENUE ENTRY VIEW









VAUGHAN STREET VIEW







PORTSMOUTH, NEW HAMPSHIRE

RAYNES AVE ENTRY VIEW









VIEW ACROSS NORTH MILL POND FROM MARKET STREET

HISTORIC DISTRICT COMMISSION WORK SESSION 8: JUNE 1, 2022







VIEW ACROSS NORTH MILL POND








VIEW ACROSS NORTH MILL POND










PORTSMOUTH, NEW HAMPSHIRE









MIXED USE - ELEVATIONS AND DETAILS










PORTSMOUTH, NEW HAMPSHIRE

MIXED USE - ELEVATIONS AND DETAILS










PORTSMOUTH, NEW HAMPSHIRE

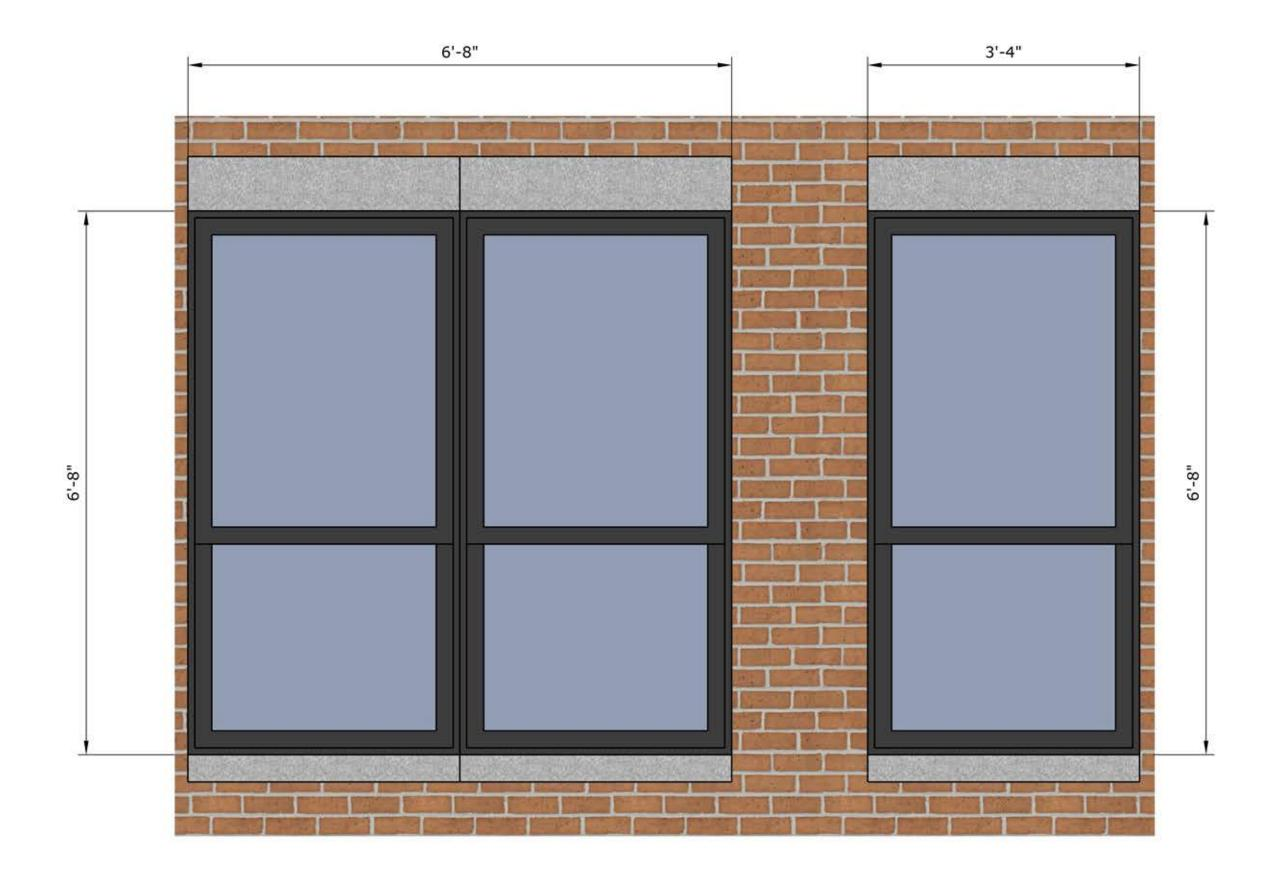




MIXED USE - ELEVATIONS AND DETAILS

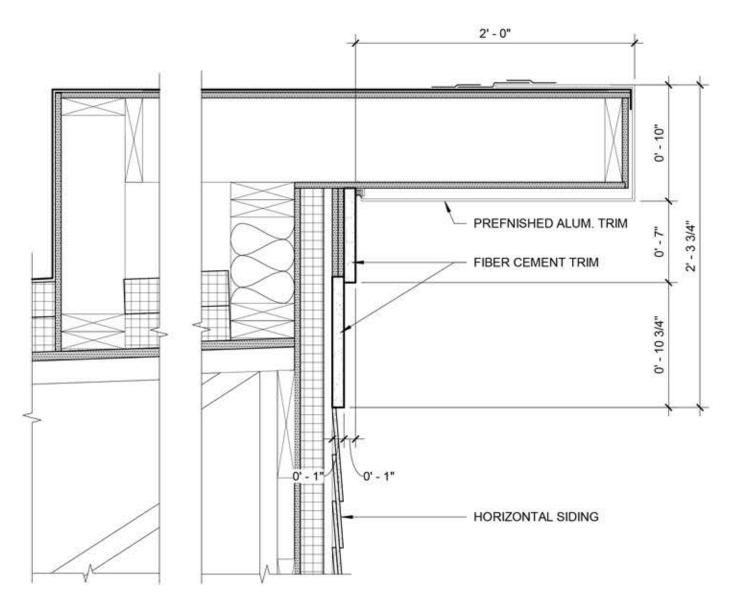


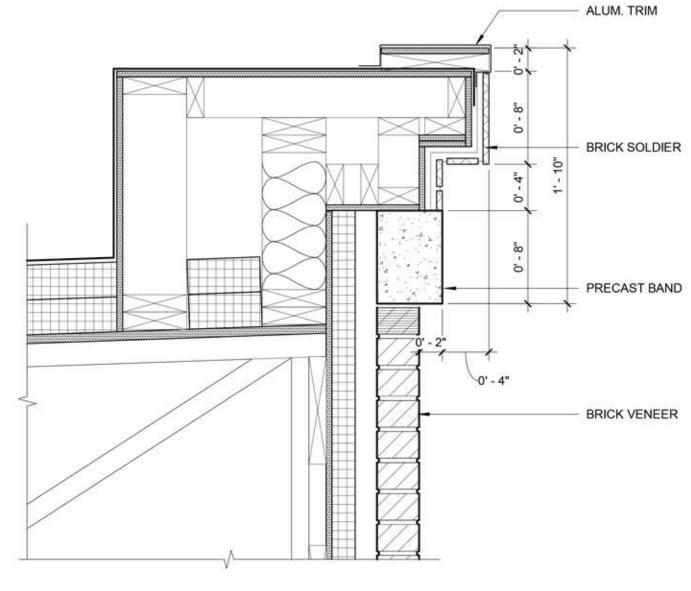




MIXED USE - ELEVATIONS AND DETAILS







PREFORMED METAL CORNICE L4/L5

SCALE: 1 1/2" = 1'-0"

BRICK CORNICE W/ STONE FRIEZE L5

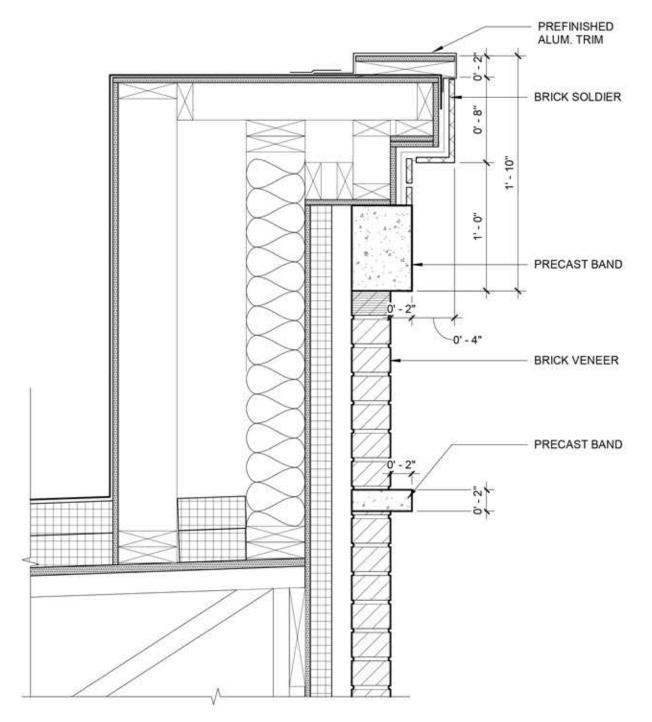
SCALE: 1 1/2" = 1'-0"

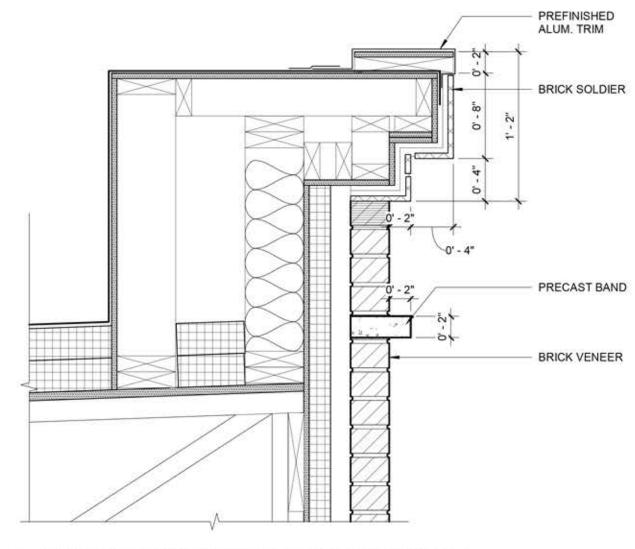
RAYNES AVE. - MIXED USE

PROPOSED DETAILS









BRICK CORNICE W/ STONE FRIEZE AND ACCENT L4

SCALE: 1 1/2" = 1'-0"

2 BRICK CORNICE W/ STONE ACCENT L4

SCALE: 1 1/2" = 1'-0"

RAYNES AVE. - MIXED USE

PROPOSED DETAILS





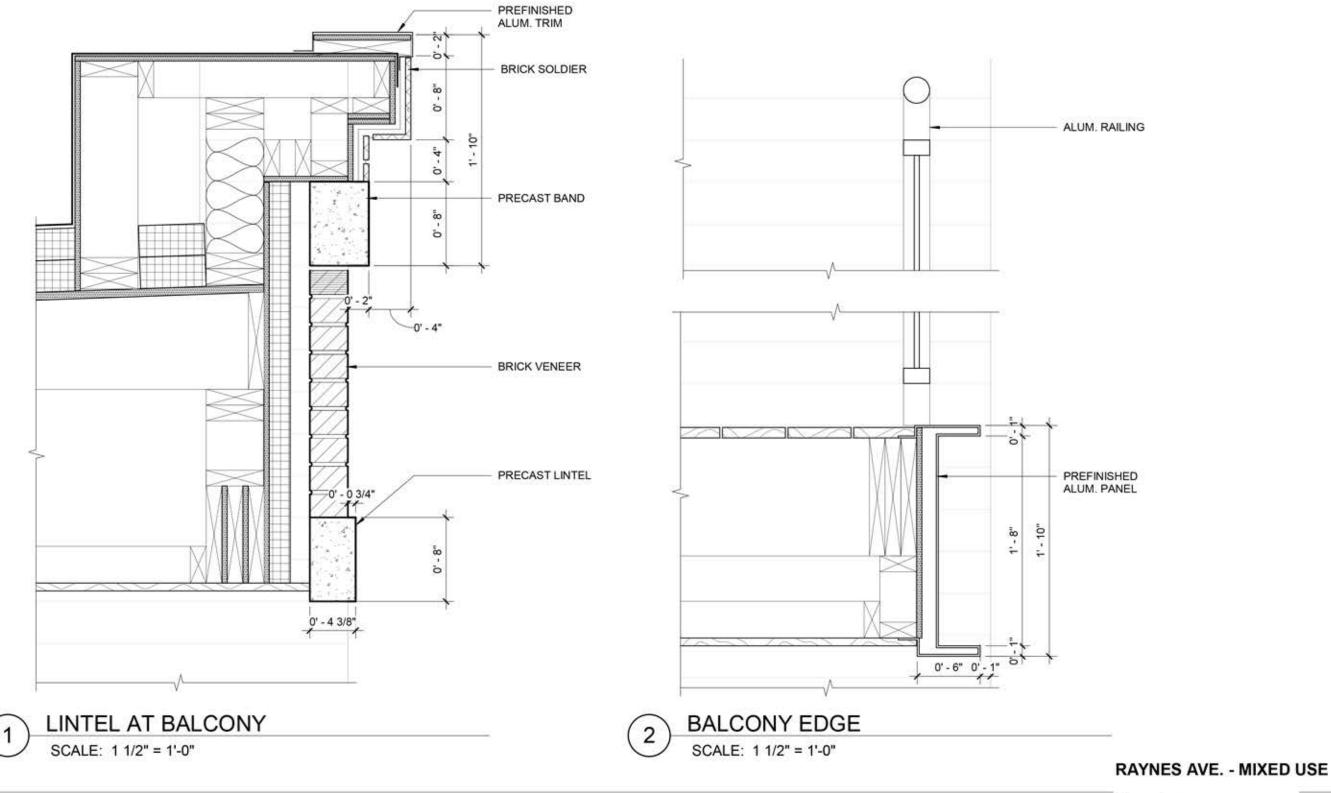
PORTSMOUTH, NEW HAMPSHIRE

MIXED USE - ELEVATIONS AND DETAILS

HISTORIC DISTRICT COMMISSION WORK SESSION 8: JUNE 1, 2022







PROPOSED DETAILS

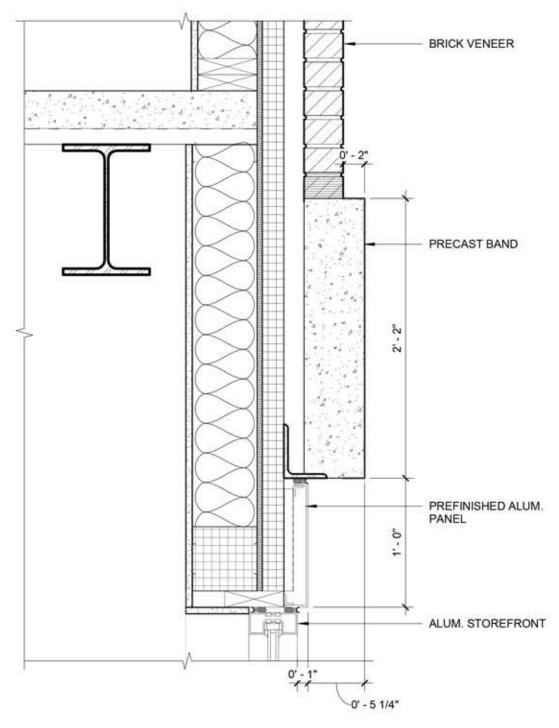


RAYNES AVENUE

MIXED USE - ELEVATIONS AND DETAILS







L2 PRECAST BAND AT METAL PANEL/STOREFRONT

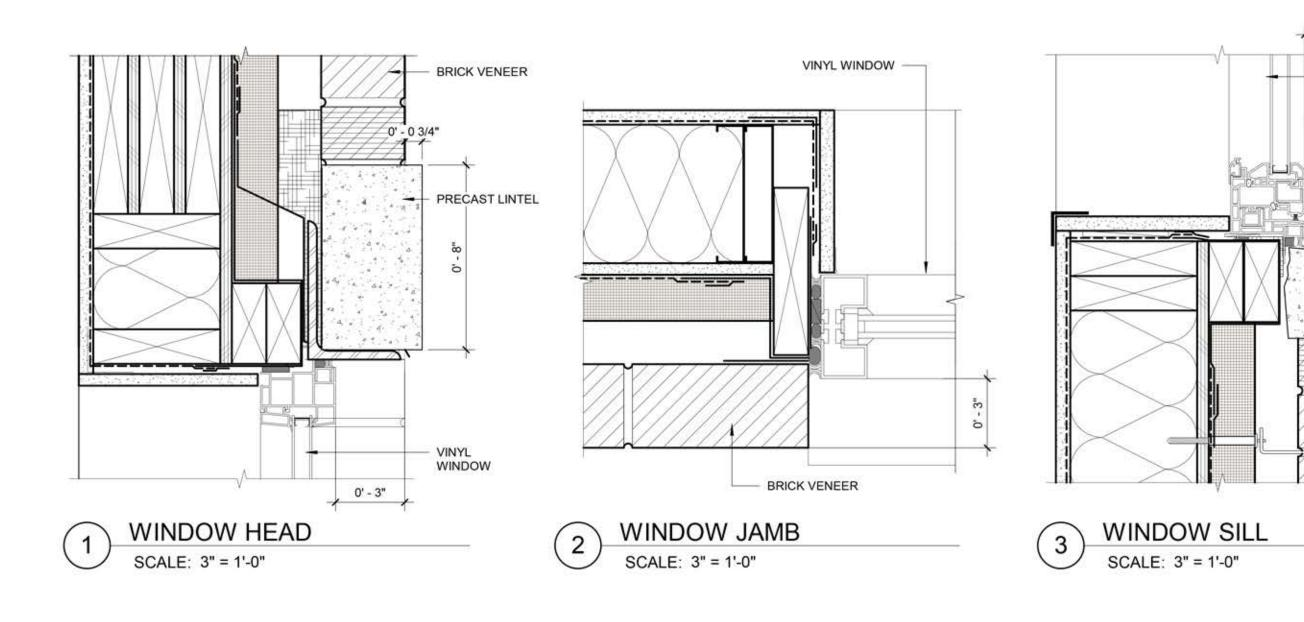
SCALE: 1 1/2" = 1'-0"

RAYNES AVE. - MIXED USE

PROPOSED DETAILS







RAYNES AVE. - MIXED USE

PROPOSED DETAILS





VINYL WINDOW

PRECAST SILL

BRICK VENEER

0' - 0 3/4"

RAYNES AVENUE PORTSMOUTH, NEW HAMPSHIRE

MIXED USE - ELEVATIONS AND DETAILS

HISTORIC DISTRICT COMMISSION WORK SESSION 8: JUNE 1, 2022







PORTSMOUTH, NEW HAMPSHIRE









PORTSMOUTH, NEW HAMPSHIRE









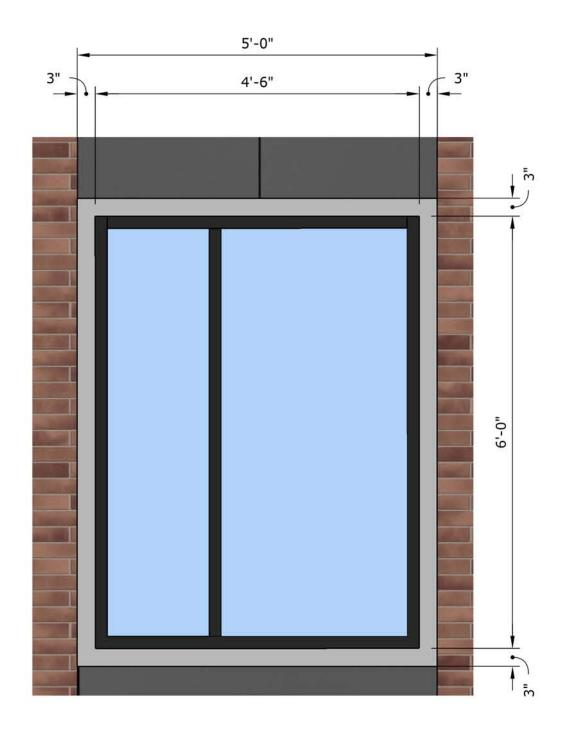


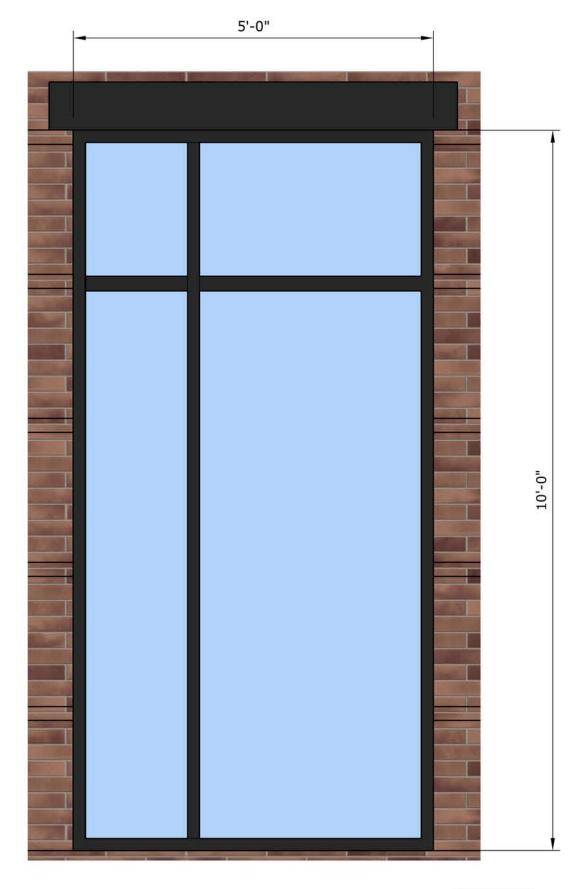






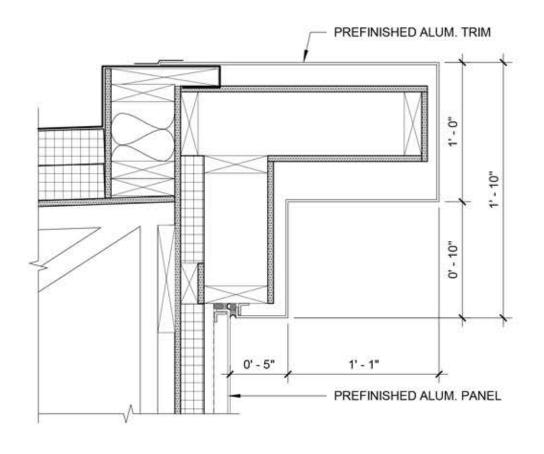












0' - 5" PREFINISHED ALUM. PANEL

PREFINISHED ALUM. TRIM

PREFORMED METAL CORNICE AT ROOF

SCALE: 1 1/2" = 1'-0"

HORIZONTAL BAND AT ROOF SCALE: 1 1/2" = 1'-0"

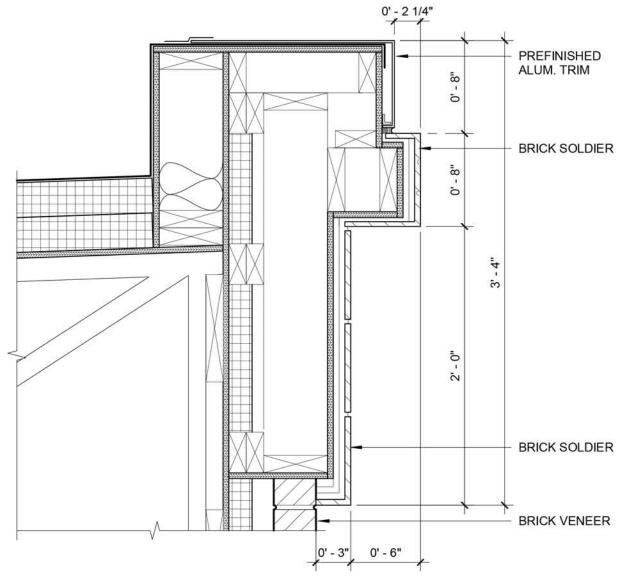
RAYNES AVE. - HOTEL

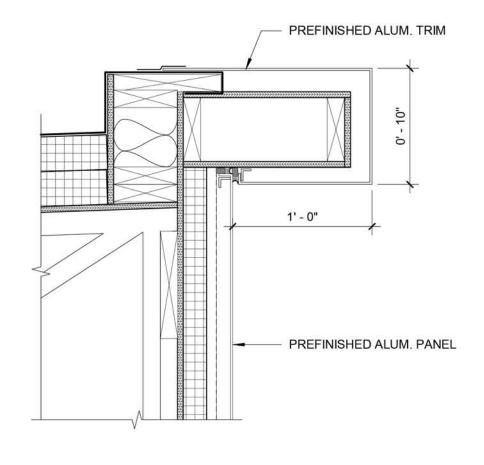
PROPOSED DETAILS











BRICK CORNICE AT L5

SCALE: 1 1/2" = 1'-0"

PREFORMED METAL CORNICE AT STAIR ROOF

SCALE: 1 1/2" = 1'-0"

RAYNES AVE. - HOTEL

PROPOSED DETAILS





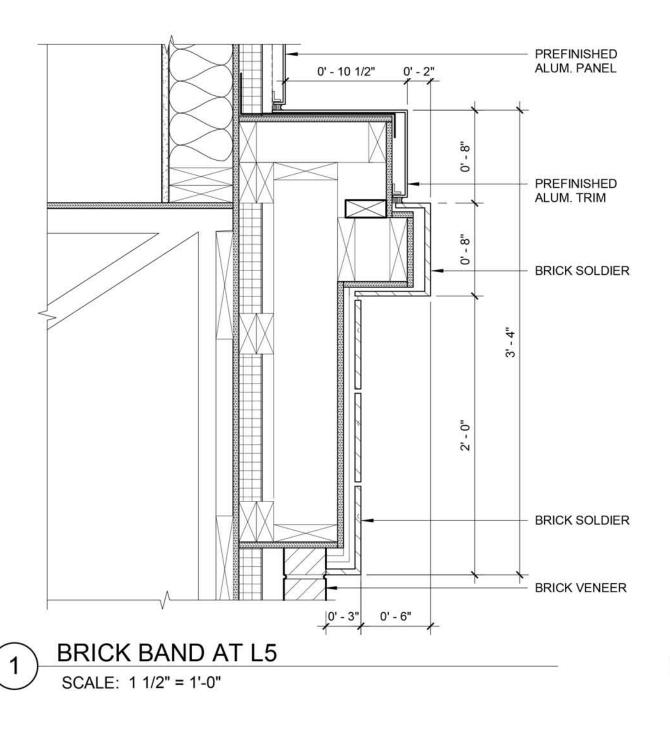
RAYNES AVENUE

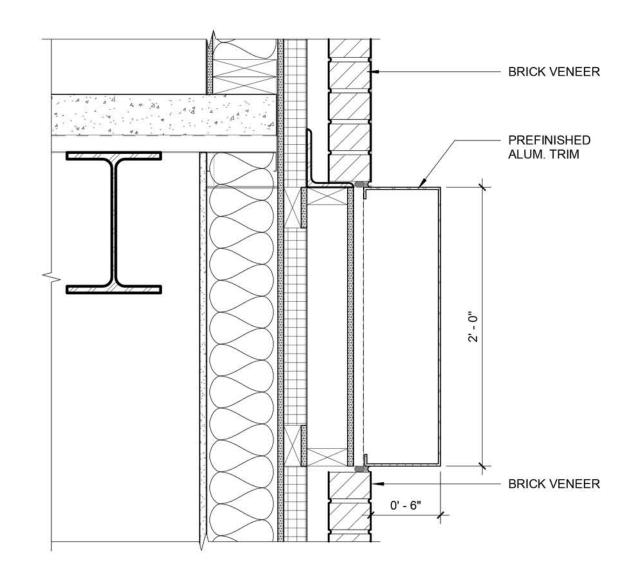
PORTSMOUTH, NEW HAMPSHIRE











PREFORMED METAL BAND AT L2

SCALE: 1 1/2" = 1'-0"

RAYNES AVE. - HOTEL

PROPOSED DETAILS





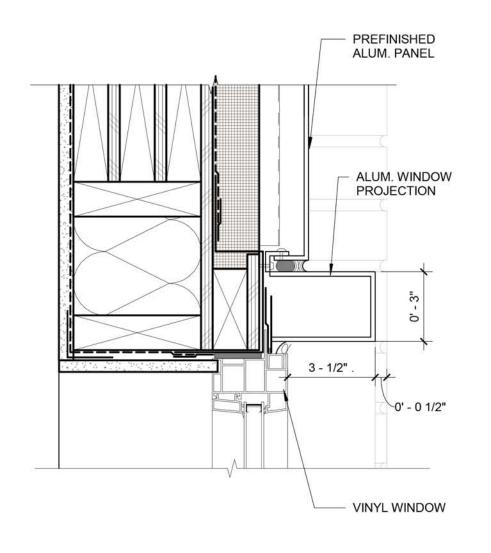
RAYNES AVENUE

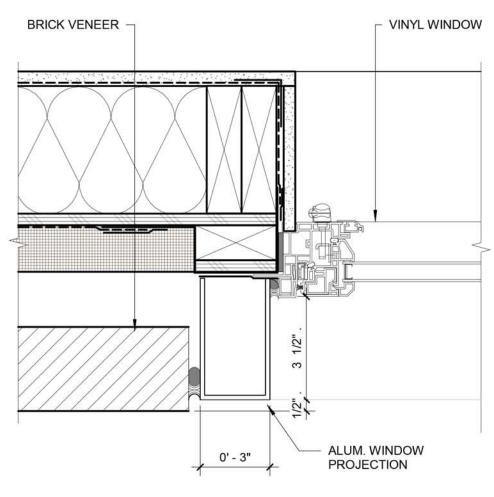
PORTSMOUTH, NEW HAMPSHIRE

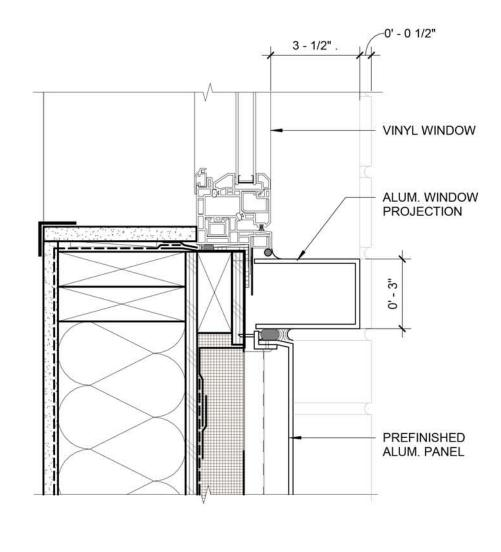












WINDOW HEAD SCALE: 3" = 1'-0"

WINDOW JAMB

SCALE: 3" = 1'-0"

WINDOW SILL SCALE: 3" = 1'-0"

RAYNES AVE. - HOTEL

PROPOSED DETAILS

25 MAY 2022











APPENDIX A:

- FLOOR PLANS
- SITE PLANS
- PROJECT DATA
- PUZZLE PARKING SYSTEM







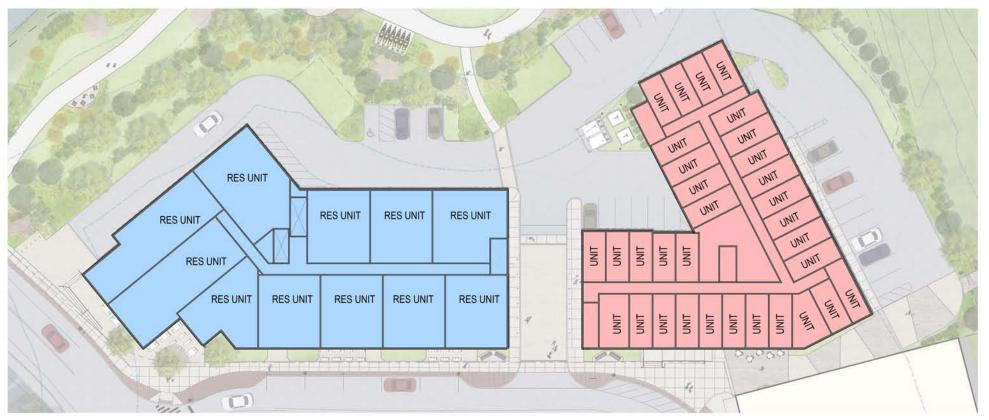




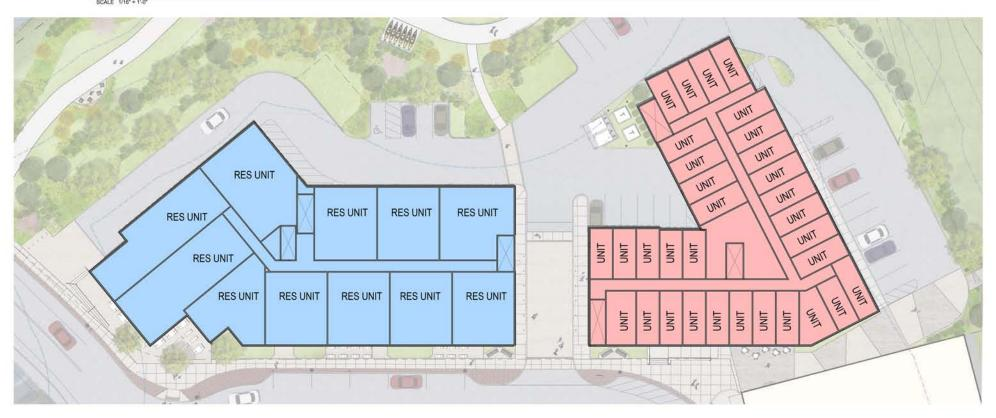








OVERALL THIRD FLOOR PLAN SCALE 1/16" = 1'-0"

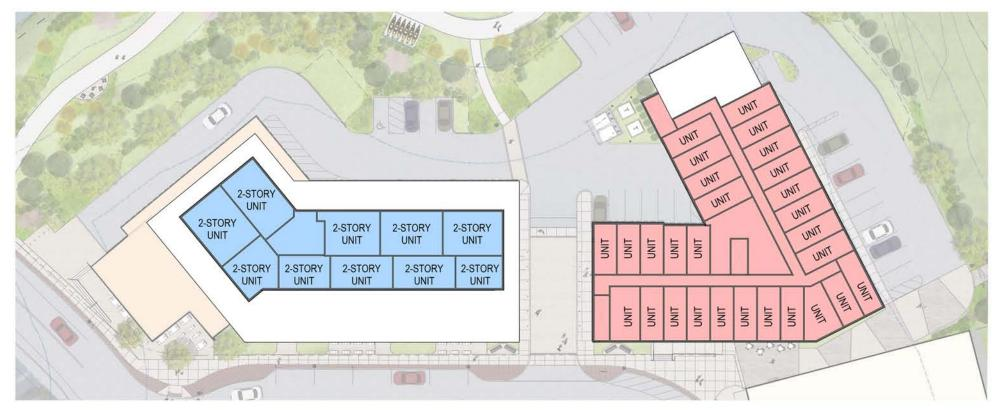


OVERALL SECOND FLOOR PLAN SCALE 1/16" = 1'-0"

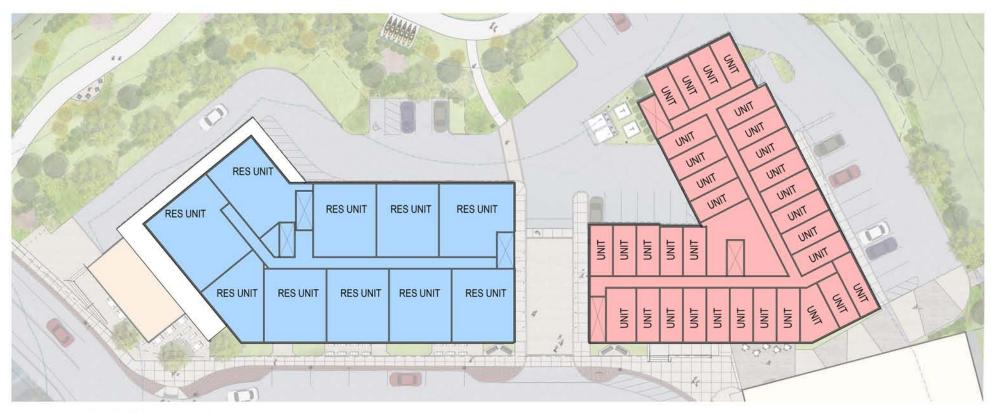








OVERALL FIFTH FLOOR PLAN SCALE 1/16" = 1'-0"



OVERALL FOURTH FLOOR PLAN SCALE 1/16" = 1'-0"

RAYNES AVENUE

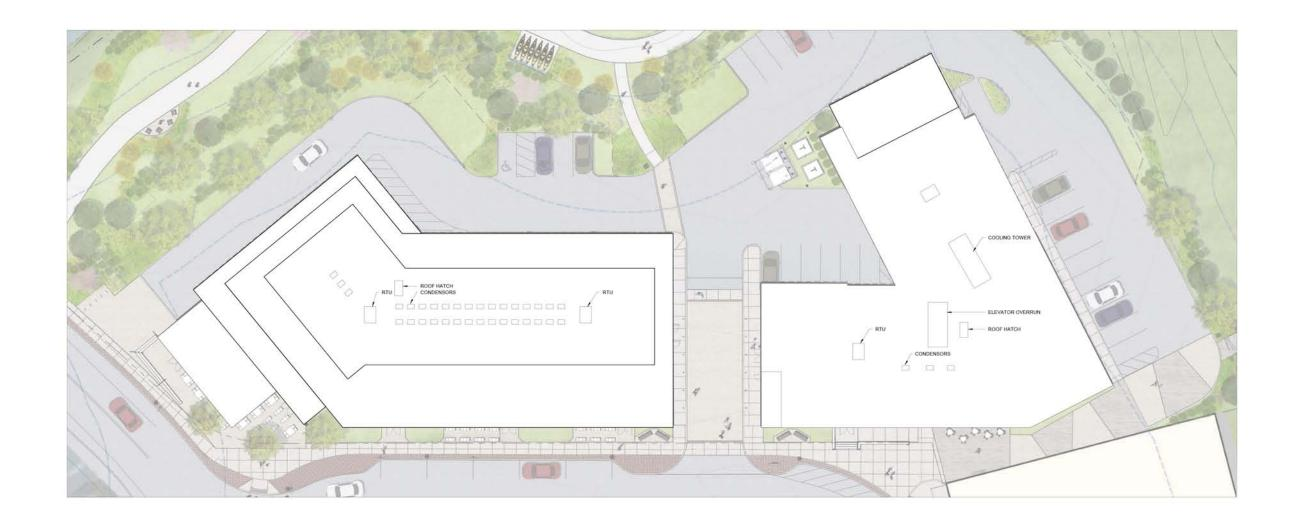
PORTSMOUTH, NEW HAMPSHIRE

PROPOSED UPPER FLOORS PROGRAM REFERENCE

HISTORIC DISTRICT COMMISSION WORK SESSION 8: JUNE 1, 2022









RAYNES AVE - PORTSMOUTH, NH 11/15/2021


Tighe&Bond

RAYNES AVENUE

PORTSMOUTH, NEW HAMPSHIRE

SITE LANDSCAPE PLAN REFERENCE





PLAN PORTSMOUTH 3D MODEL: AREA 7 CHARACTER DISTRICT: CD-4

BUILDING TOTALS:

RESIDENTIAL: 65,150SF - 32 UNITS HOTEL: 68,000SF - 124 UNITS

ZONING DISTRICT:

CHARACTER DISTRICT 4 (CD4)
DOWNTOWN OVERLAY DISTRICT
NORTH END INCENTIVE OVERLAY DISTRICT
HISTORIC DISTRICT

PROPOSED USE:

MULTI FAMILY DWELLING

RETAIL/RESTAURANT

PROPOSED LOT SIZE: ±2.53 ACRES (±110,415 SF)

DEVELOPMENT STANDARDS

MINIMUM OPEN SPACE:

BUILDING PLACEMENT (PRINCIPAL BUILDING):		PROPOSED	PROPOSED
	REQUIRED	BUILDING A	BUILDING B
MAXIMUM PRINCIPAL FRONT YARD:	15 FT	±16 FT (1)	7.4 FT
MAXIMUM SECONDARY FRONT YARD:	12 FT	±5 FT	N/A
SIDE YARD:	NR	NR	NR
MINIMUM REAR YARD:	5 FT	N/A	N/A
MINIMUM FRONT LOT LINE BUILDOUT:	50%	78.4%	78.4%

(1) - INCREASE ABOVE THE MAXIMUM ALLOWED PER 10.5A42.12

UILDING AND LOT OCCUPATION:		PROPOSED	PROPOSED
	REQUIRED	BUILDING A	BUILDING B
MAXIMUM BUILDING BLOCK LENGTH:	200 FT	191 FT	116 FT
MAXIMUM FACADE MODULATION LENGTH:	80 FT	<80 FT	<80 FT
MAXIMUM ENTRANCE SPACING:	50 FT	<50 FT	<50 FT
MAXIMUM BUILDING COVERAGE:	90%	±47.0%	±47.0%
MAXIMUM BUILDING FOOTPRINT:	30,000 SF (2)	16,629 SF	14,622 SF
MINIMUM LOT AREA:	NR		
MINIMUM LOT AREA PER DWELLING UNIT:	NR		

35.4% 7,720 SF

(2) - INCREASE ABOVE 15,000 SF ALLOWED PER 10.5A46.10

MAXIMUM GROUND FLOOR GFA PER USE:

BUILDING FORM (PRINCIPAL BUILDING):		PROPOSED	PROPOSED
Section 1991 and the section of the	REQUIRED	BUILDING A	BUILDING E
BUILDING HEIGHT:	5 STORY (3)	5 STORY	5 STORY
	60 FT	59.77 FT	57.90 FT
MAXIMUM FINISHED FLOOR SURFACE OF			
GROUND FLOOR ABOVE SIDEWALK GRADE:	36 IN	<36"	<36"
MINIMUM GROUND STORY HEIGHT:	12 FT	15 FT	15 FT
MINIMUM SECOND STORY HEIGHT:	10 FT	10.5 FT	10.5 FT
FACADE GLAZING:			
SHOP FRONT FACADE TYPE	70%	70%	70%
ALLOWED ROOF TYPES			
FLAT, GABLE, HIP, GAMBREL, MANSARD	FLAT, GABLE, HIP,	FLAT	
	GAMBREL, MANSARD		

RAYNES AVENUE

PORTSMOUTH, NEW HAMPSHIRE

PROJECT DATA REFERENCE








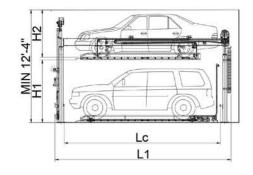


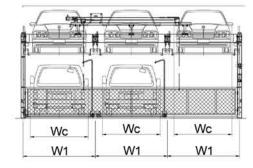


PROPOSED VIEW









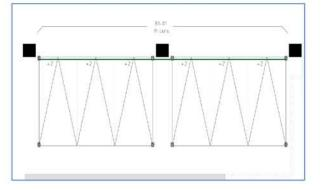
(B) Elevation Section View

Figure 6. 2-Level Puzzle (Typical)

Table 1. Typical 2-level Puzzle Dimensions

Equipment Dimension and Car Size		
Equipment Length (L1)	Equipment Width (W1	
20'-0"	8' - 6"	
Car Length (Lc)	Car Width (Wc)	
17' – 0"	6'- 10"	

TWO-LEVEL PUZZLE (+2)



(A) Design Plan View



RAYNES AVENUE

PORTSMOUTH, NEW HAMPSHIRE

CIYTLIFT - PUZZLE PARKING SYSTEM REFERENCE

HISTORIC DISTRICT COMMISSION WORK SESSION 8: JUNE 1, 2022



