
## Middle St / Lafayette Rd Bicycle Route

Parking & Traffic Safety Committee October 6, 2016

# How did we get here?




"Walk Friendly Community Policy"

#### "Bicycle Friendly Community Policy"

#### "Complete Street Policy"

Streets and roadways in the City of Portsmouth will be convenient, safe and accessible for all transportation users, including pedestrians, bicyclists, transit vehicles and riders, children, the elderly, and people with disabilities.



#### .5

#### 

2010 Safe Routes to School Action Plan, illustrated here, identified this corridor for an on-road bike route in order to increase utilization by school age children to get to and from school and other activities.



2014 Bicycle and Pedestrian Plan, illustrated on this slide, reiterated this recommendation indicating that such improvements could improve safety for all travelers and connect gaps in the bicycle and pedestrian network. This plan also suggested that the City consider buffered bicycle lanes rather than simply traditional bicycle lanes due to the motor vehicle volume and traffic speeds along this roadway.

**PROPOSED BIKE IMPROVEMENTS** 

Shared-Use Path

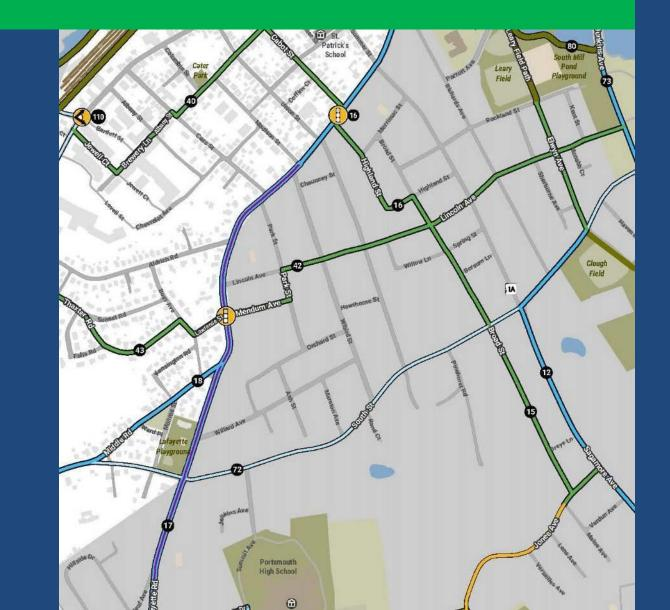
**Buffered Bike Lane** 

Contraflow Bike Lane Shared-Lane Marking

Side Path Cycle Track

Bike Lane

Shared Street Pedestrian Street Bike Boulevard Signed Route



# **Project Purpose**

- Improve Safety for Cyclists & Pedestrians
- Expand Connectivity
- Provide Bicycle Route Utilized by All Ages
- Enhance Pedestrian Crossings
- Comply with Fed funding requirements, documentation of impacted resources



## Who are we designing for?





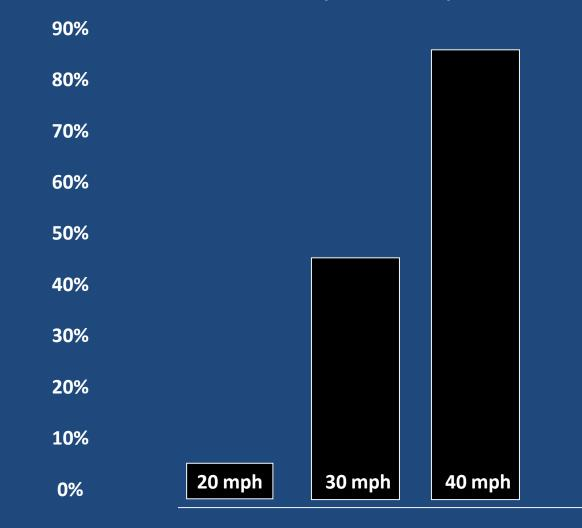




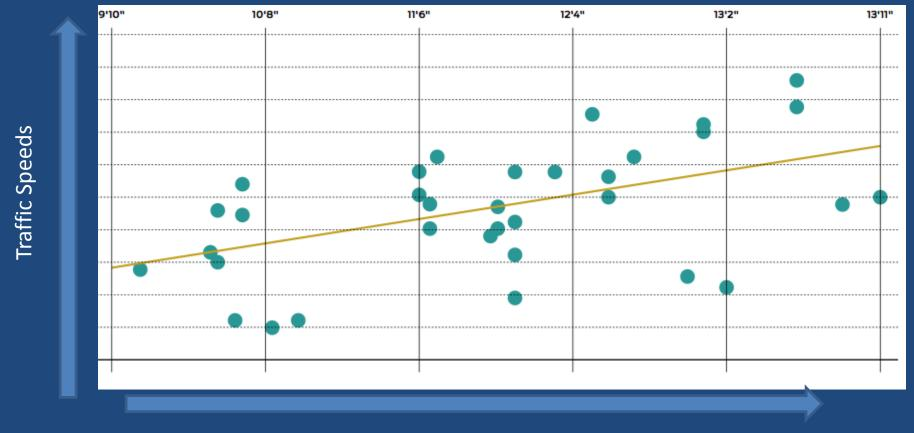


#### Safe Speeds

#### Pedestrian's risk of fatality if hit by a motorist



# Traffic Calming



Lane Widths

# **Existing Conditions**

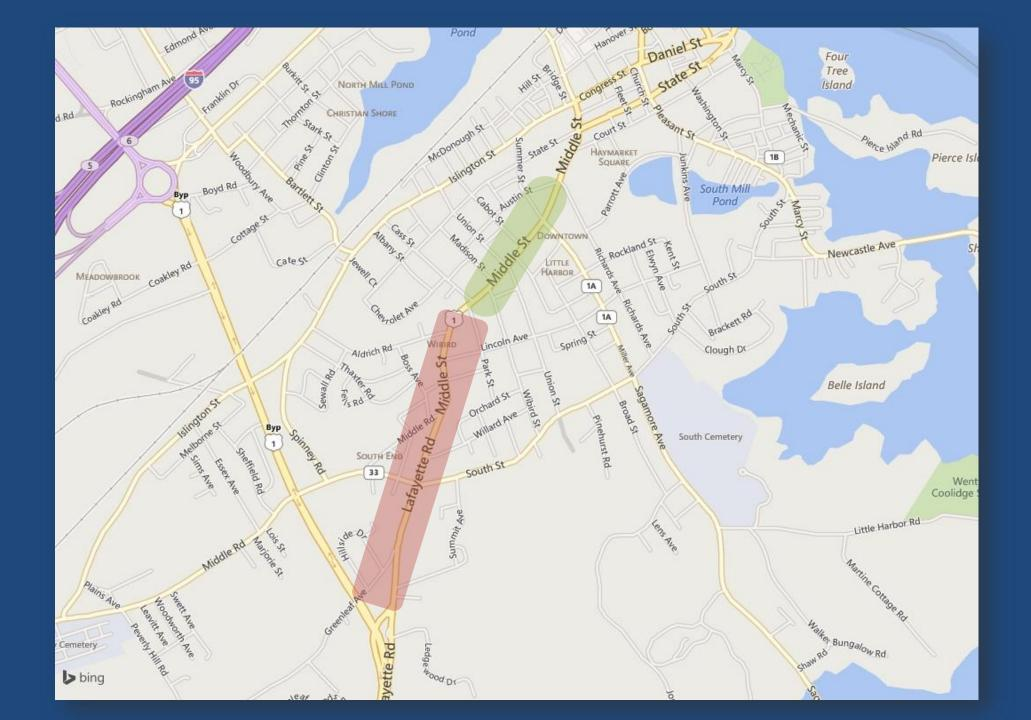
- Two lanes of travel, variable roadway width
- Sidewalks along most of the corridor
- COAST bus route
- 85<sup>th</sup> percentile speeds 31 35
- Low on-street parking usage south of Cass St
- Historic properties












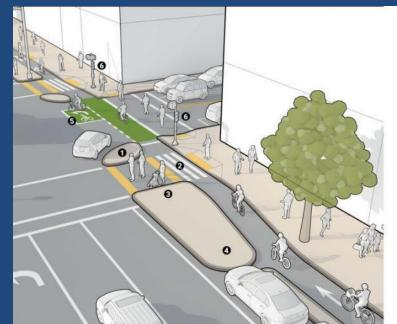
#### Preferred Alternative: Protected and Buffered Bike Lanes

- Buffered -- a bicycle lane with additional lateral separation from motor vehicle travel ways
- Protected a bicycle lane with vertical separation (parked cars, flexible bollards, plantings, or curbing) from motor vehicle travel ways



#### Examples of Protected / Buffered Bicycle Lanes

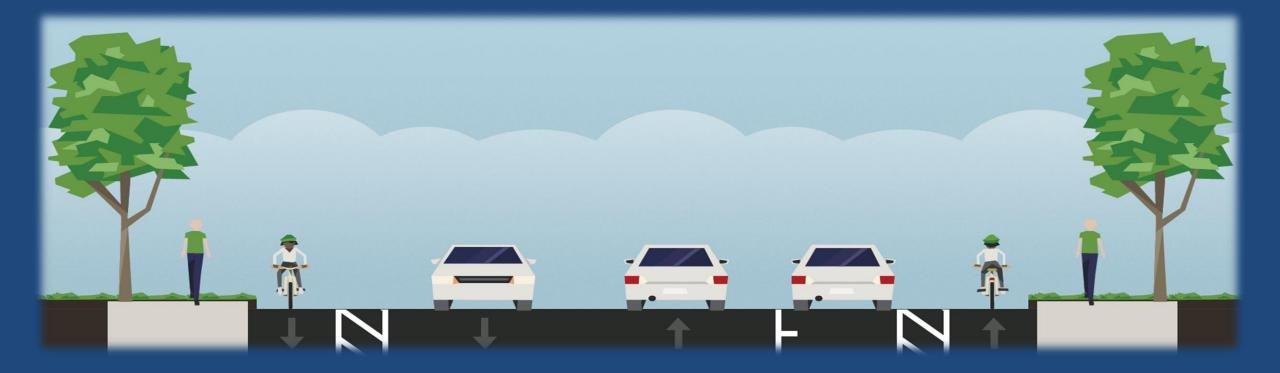


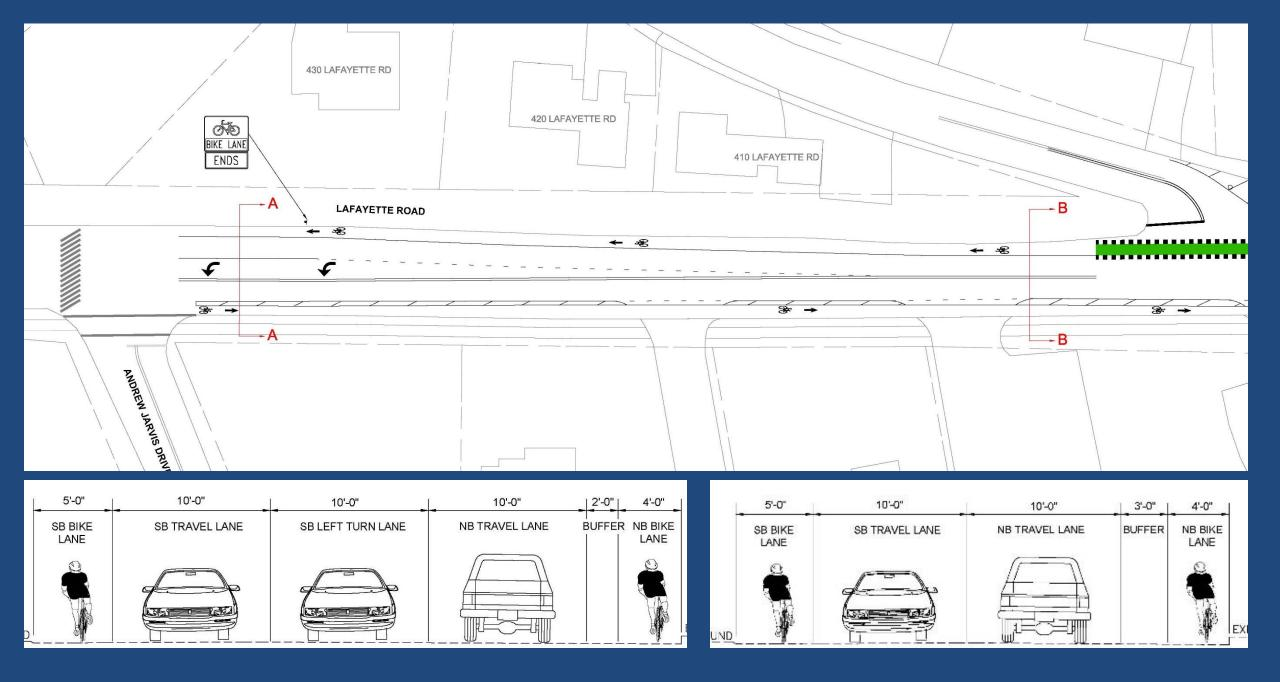


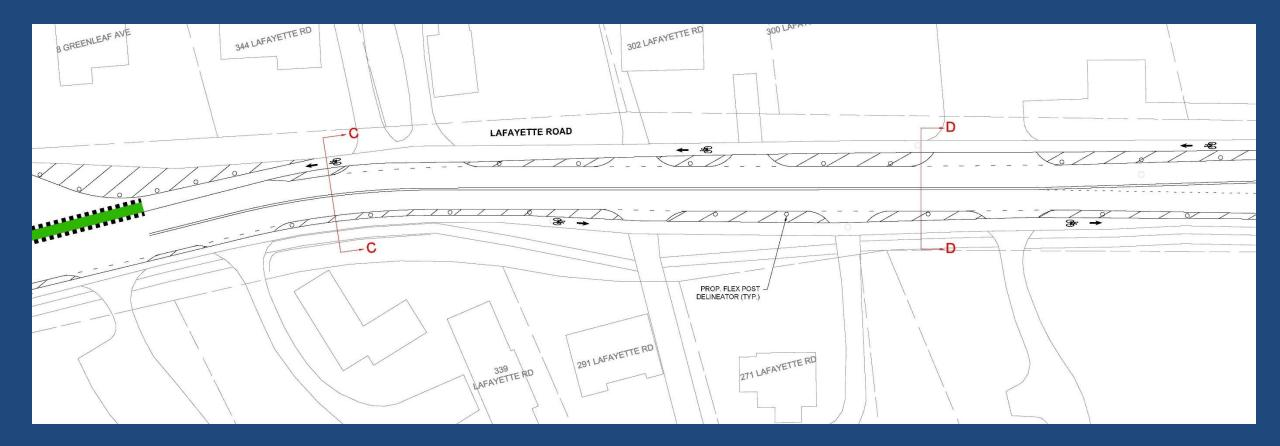


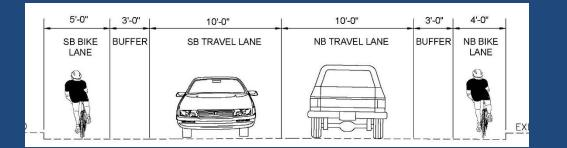


## Buffered/Protected Bike Lanes

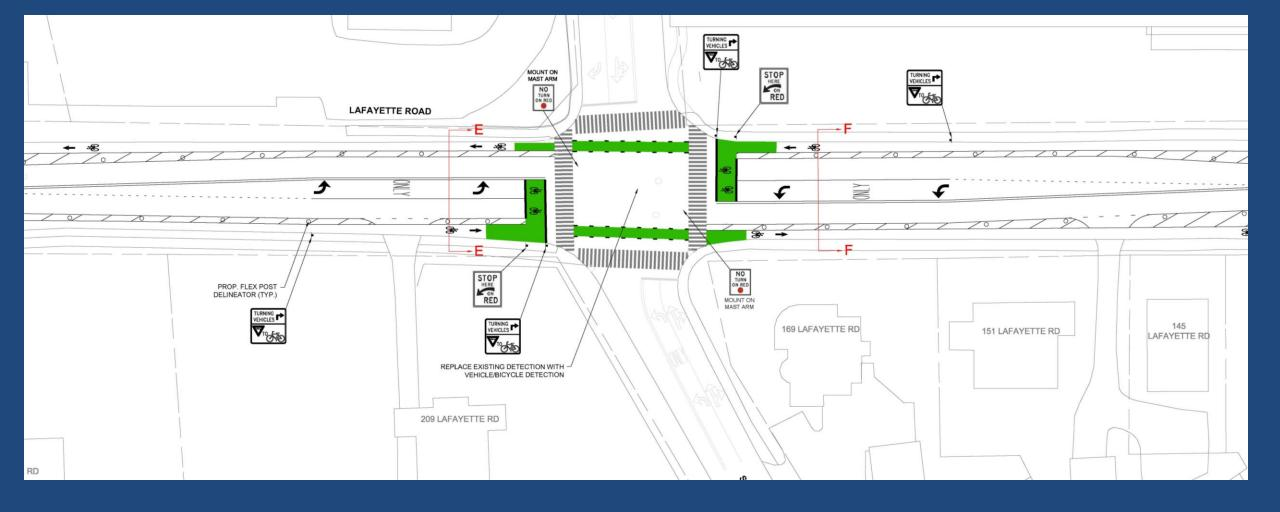


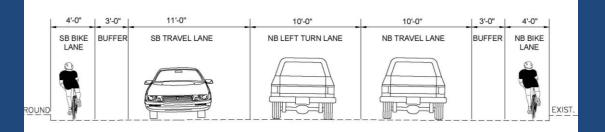


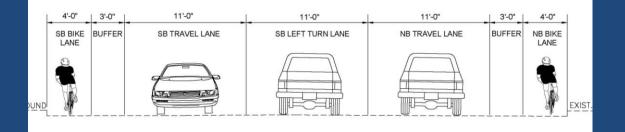


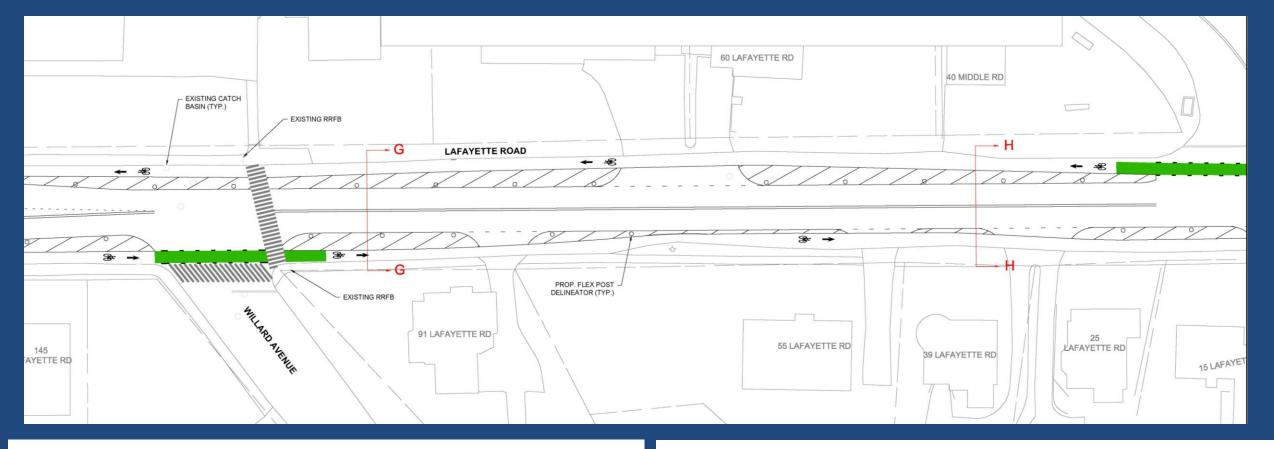


6'-0"	7'±	11'-0"	11'-0"	5'±	6'-0"
SB BIKE LANE	BUFFER	SB TRAVEL LANE	NB TRAVEL LANE	BUFFER	NB BIKE LANE



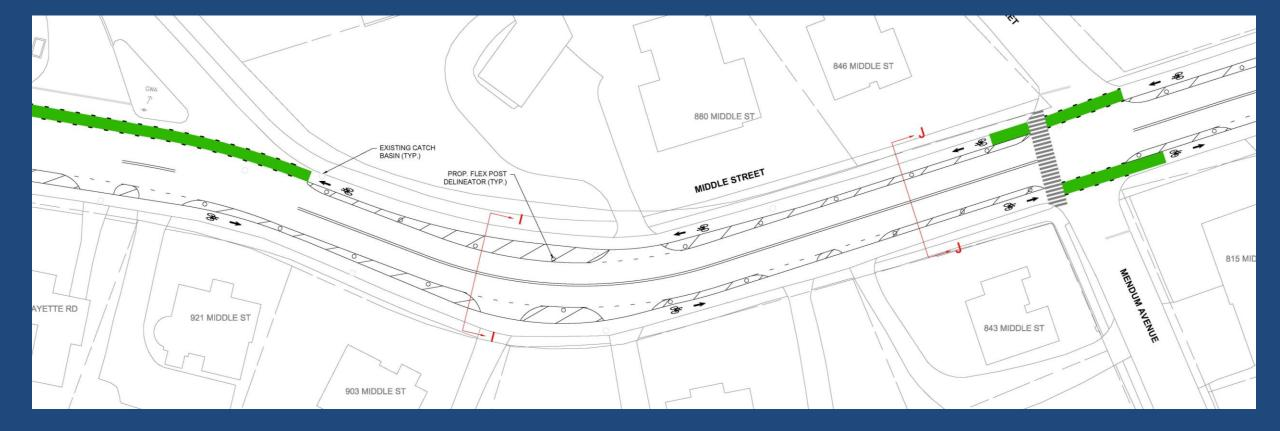


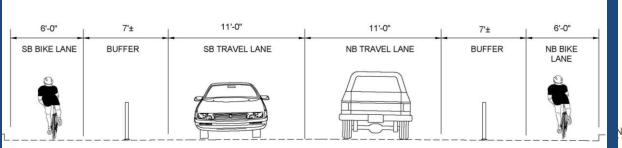




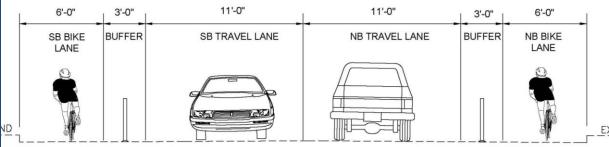
6'-0"	7'±	11'-0"	11'-0"	9'±	5'-0"
SB BIKE LANE	BUFFER	SB TRAVEL LANE	NB TRAVEL LANE	BUFFER	NB BIKE LANE

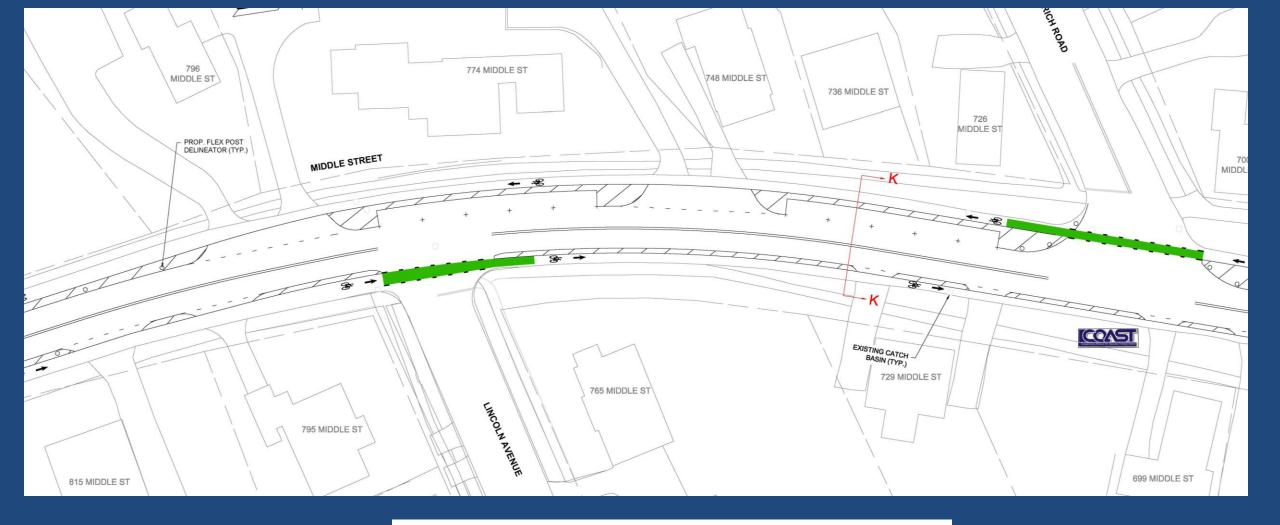
6'-0"	7'±	11'-0"	11'-0"	3'-0"	6'-0"
SB BIKE LANE	BUFFER	SB TRAVEL LANE	NB TRAVEL LANE	BUFFER	NB BIKE LANE

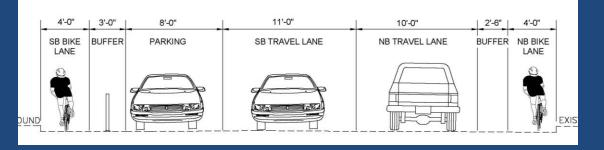


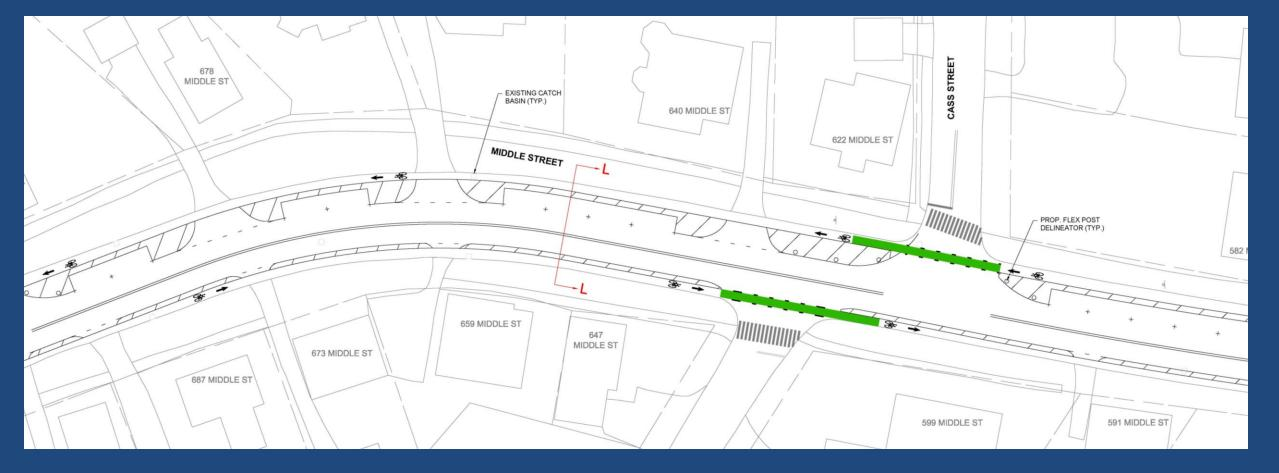


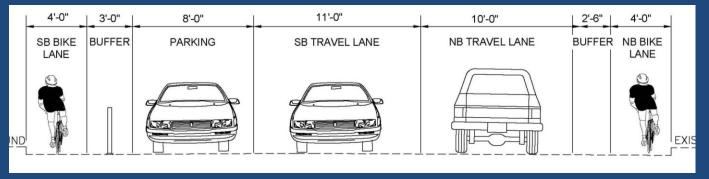
CECTION LL

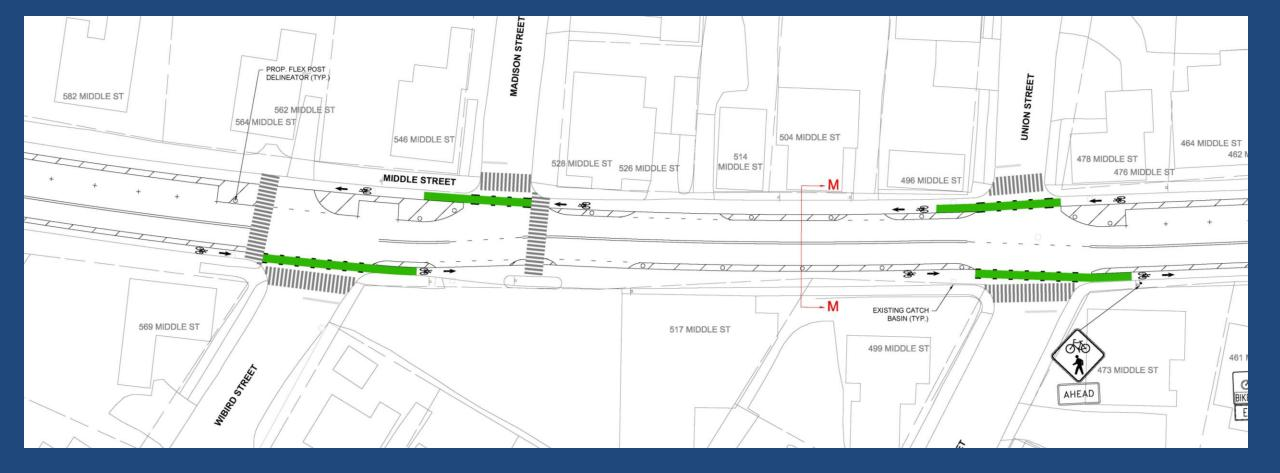


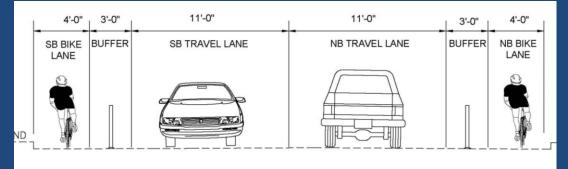


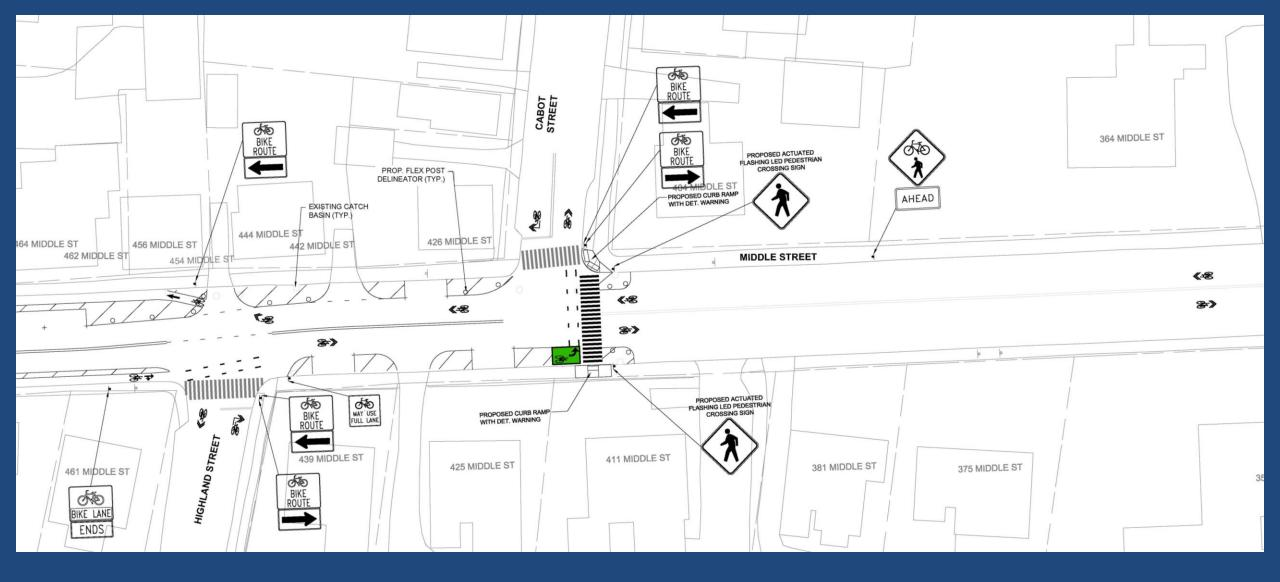






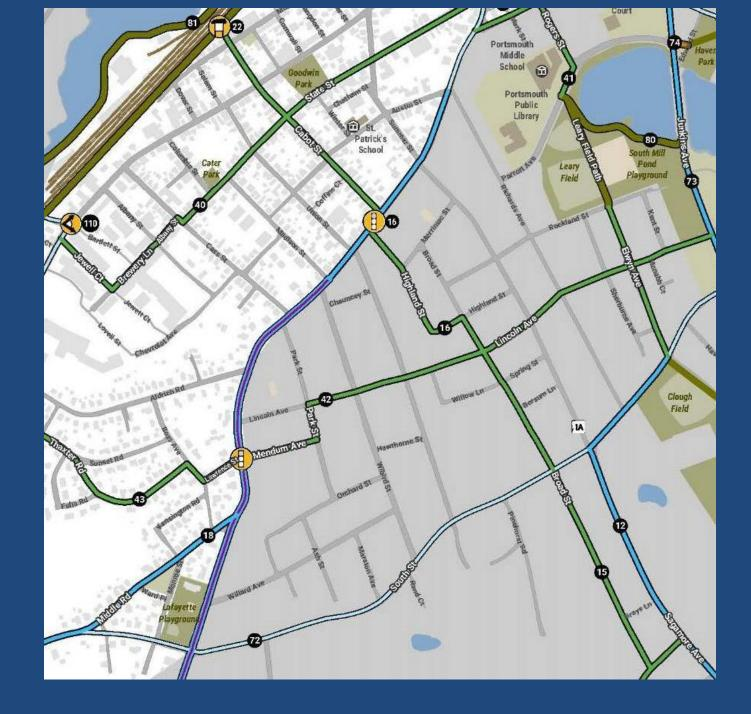






# PROPOSED BIKE IMPROVEMENTS Shared-Use Path Side Path Cycle Track Buffered Bike Lane Bike Lane Contraflow Bike Lane





## Next Steps

- Final Engineering Design (Fall/Winter 2016)
- Final NHDOT Notice to Proceed
- Bid for Construction
- Construction (Spring/Summer 2017)

# Public Input

- Meeting with School Officials October 2014
- Public Information Gathering Meeting November 19 2014
- Public Comment Period
- Parking & Traffic Safety Committee February 2015
- City Council
- Pop-Up Demonstration
- Public Meeting to Discuss Preferred Alternative

### **On-Street Parking -- Proposed**

- No parking north of Austin (no change from existing)
- Parking on both sides of street between Austin and Cabot (no change to existing)
- Limited parking on one-side of the street between Cabot and Lincoln
- No on-street parking south of Lincoln

