ADDENDUM #2 City of Portsmouth, NH RFP #38-13 Request for Proposals Electrical Power supply April 15, 2013

This Addendum forms part of the original document marked: **Electrical Power Supply, RFP 38-13**.

The following referenced pages comprise Addendum #2 and form part of the original document:

- Questions asked and answered,
- List of City's generators,
- City's electrical accounts including the School Department which replaces the original electrical accounts that were included in the original rfp document,
- Information for submitting invoices and notices,
- Schedule of Alternates.

The attached "Schedule of Alternates" is to be included and submitted with the original price proposal form in the RFP document.

Please acknowledge this addendum within your proposal. Failure to do so <u>may</u> cause a proposer to be disqualified.

RFP 38-13 - Q and A's to turn into addenda items

Q: May we have a list of the City's electrical accounts?

A: Sent attached excel spread sheet

Q: May we get a lisiting of the City's emergency generators?

A: See attached pdf file.

Q: The 2 accounts 3983047000 & 5652159082, seem to be missing a digit. Can you please verify the acct #'s?

A: Disregard that 3983047000 account. That number came from an earlier spread sheet, and we have no account bills with that number on it. Perhaps the account number has changed, but without a meter to cross-reference, it cannot be determined. The account 5652159082 is indeed missing a digit. That traffic light account number is 5652159<u>5</u>082.

Q: Twelve accounts appear to have a customer key other than "PORT". What is the correct key? \mathbf{A} .

Utility Account Number	Key
56699301099	CONN
56987451085	CONN
56997611025	CONN
56274431063	ROCK
56137431045	BEAN
56630190072	CONN
56126341080	CONN
56242451060	PUBL
56700241060	PORS
56365051077	BEAN
56099301012	PRES
56941401069	PRES

Q: We request you sign a PSNH letter of authorization for vendors to acquire interval data from the appropriate city and school accounts.

A: The City submitted this form to PSNH to allow that data to be retrieved.

Q: What does the City mean by "hold their proposals open for (5) business days" relative to the pricing offered on April 10, 2013? It is common industry practice for pricing to be revised on the day an Agreement is executed by both parties. Is that acceptable to the City?

A: Regarding the five days to hold open the bids: We will begin bid evaluations immediately after the bid opening on the proposal-due date. We have given ourselves five days to evaluate the proposals, but the goal is to get the evaluations done as soon as possible. Once we have agreed on a selection for vendor, we will notify the selectee, and that <u>may</u> occur sooner than five days after the proposal-due

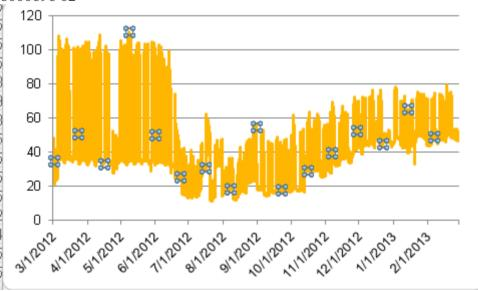
date. (I do not foresee a scenario where notification would happen on the day of bid opening. There is no way to adequately and fairly evaluate submittals in that time span.) The signed documents of authorization will follow soon after that.

Q: Is it the City's intention to contract for a 12 month term starting on the first available meter read in May/June after allowing for sufficient time to meet PSNH enrolment time-line requirements? A: Yes.

Q: Please clarify if the intent is to provide a separate invoice for each account to the appropriate respective agency only and that there is no requirement for summary billing. **A: Yes.**

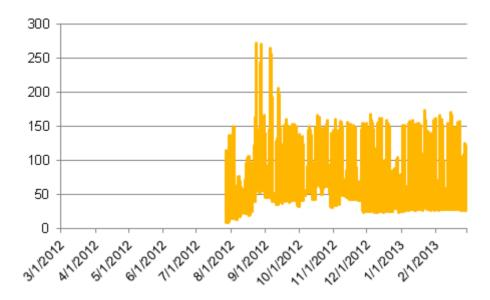
Q: Some of the load data we received raises the following questions:

The load shape for the meter below changed in June 2012. What caused this? What is the expected load shape and usage going forward? 8000696 02

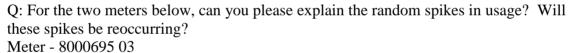


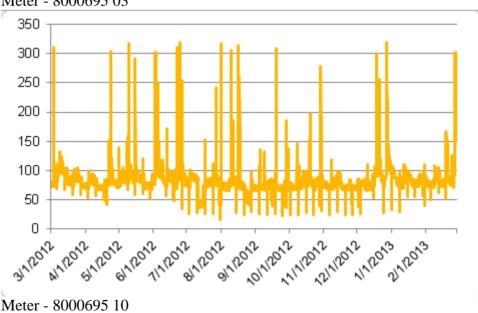
A: This is from the Middle School where there have been lots of projects recently. The facility manager there says that the pattern you see from 7/12 going forward will be typical. Low in the summer, higher in the winter, low on weekends and school breaks.

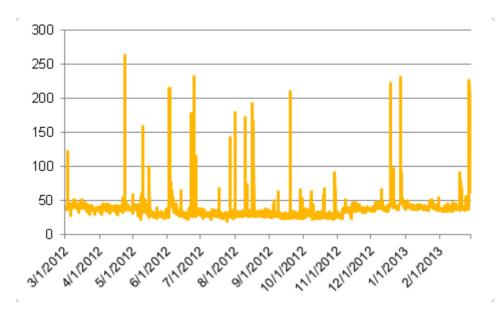
Q: Based on the HU, the meter below began in June 2012. Is the usage expected to stay at its current level and load shape? What were the spike in usage in August/September? Will these spiked be reoccurring and if so, in what parts of the year? Meter - 8000696 06



A: Again, this is a Middle School account for a new building coming on line. The spikes were likely the new equipment being testedor newly cycling before getting a steady set point. The load shape will most likely show a 50-150 spread with the peak in the winter, but going down in the summer.







A: Yes. These accounts belong to sewer lift stations that have spiky usage depending on the flow of storm water they receive. Those shapes are likely to stay that way.

Q: For the Revised CITY OF PORTSMOUTH, NH RFP #38-13 ADDENDUM #1-April 26th submittal change- Are we now looking @ a <u>June 1st contract start</u> date ? A: Yes. It's more reasonable to think the selected firm can get all the accounts registered by 1 June (versus 1 May).

Q: Are you using the PSNH default rate as the bench-mark?

A: Regarding cost saving analysis at the end of the contract: Plan to use the PSNH default rate as a basis of comparison.

Q: Vendors are required to hold open the proposal for 5 days. Does it take 5 days to select the vendor or is the 5 days to get the city manager to sign the agreement? Will the city offer the winning vendor a written authorization on the day of the bid opening? We're concerned with market movements between being selected and ultimately receiving the signed contract. Any thoughts on this would be appreciate. How has the city handled this in the past?

A: Regarding the five days to hold open the bids: We will begin bid evaluations immediately after the bid opening on the proposal-due date. We have given ourselves five days to evaluate the proposals, but the goal is to get the evaluations done as soon as possible. Once we have agreed on a selection for vendor, we will notify the selectee, and that <u>may</u> occur sooner than five days after the proposal-due date. (I do not foresee a scenario where notification would happen on the day of bid opening. There is no way to adequately and fairly evaluate submittals in that time span.) The signed documents of authorization will follow soon after that.

Q: What are the rate codes of your accounts?

A: - I re-looked our bills yesterday and could only find two codes - G and OL. (General and Outdoor Lights) I think you can tell which is which. The OL accounts do not have meters.

Q: We think there are a few problem accounts. Can you clarify these? Also, below there are 2 account numbers next to LAMP 1 56105431092/56774284020 Parrott Avenue. Can you verify that they are inactive?.

A: Re 56105431092 - I don't see this account number on any sheet given out. Re 80006959520 - This is the Library's account, but one of the numbers is wrong. The correct number is – 80006950952. Re 56774284020 - I don't see this account number on any sheet given out. Re LAMP 4 acct# 39830-47000 - This was on a sheet provided by our finance office, but I could find no supporting bill. I assume this is no longer an account of ours. Lamp1 on the latest spread sheet.

Q: Could the City authorize the attached PSNH interval data release form I so I may request interval data for any time of use account?

A: These authorization forms were signed and given to PSNH.

Q: For our contract, we need a contact, name, phone, address and email for notices. This contact can be different from where the invoices are sent. Can you please provide me with a notices contact?

A: We have changed the page on the RFP to reflect those address details.

Q: We received the following memo from PSNH regarding account #80006951109 (Deer St, Rate Class GV, Interval meter). "The account does not have interval data yet but will in a week. If EPO access is still needed at that time then please send the EPO request form. Please keep in mind that only one month of intervals will be available." In order to price this account we will need a "proxy" account which will reflect similar usage and load profile to the account above. Can you please provide?

A: 80006951109 is the replacement account for 80006951026. The account that might have a similar usage and load profile would be 80006950374. It's a sewer lift station on Mechanic St.

ADDENDUM #2, RFP 38-13

Attachment 1 City of Portsmouth Summary – Emergency Generator Systems

WW= WasteWater W= Water DPW= Dept of Public Works

	Location & Name Dept. Manufacturer		Fuel	Size of Gen.		
Gen #		Dept.	Engine	Generator	r uer	Size of Gen.
1	Tucker's Cove	WW	Ford	Onan	Propane	40.34 kW
2	Heritage Road Pumping Station	WW	Ford	Onan	Diesel	30 kW
3	Lafayette Road Pumping Station	WW	Cummins	Onan	Diesel	230 kW
4	Marcy Street Pumping Station	WW	Ford	Onan	Nat.	20 kW
5	Woodlands 1 Pumping Station	WW	Chrysler	Onan	Propane	30 kW
6	Woodlands 2 Pumping Station	WW	Chrysler	Onan	Propane	30 kW
7	Rye Line Pumping Station	WW	Caterpillar	Caterpillar	Nat.	80 kW
8	Constitution Avenue Pumping Sta	WW	Ford	Ford	Propane	45 kW
9	West Road Pumping Station	WW	Ford	Onan	Propane	30 kW
10	Griffin Park Pumping Station	WW	Ford	Onan	Nat.	30 kW
11	Leslie Drive Pumping Station	WW	Ford	Onan	Propane	45 kW
12	Gosling Road Pumping Station	WW	Ford	Onan	Diesel	125kW
13	Atlantic Heights Pumping Station	WW	Ford	Onan	Propane	30 kW
14	Pease Wastewater Treatment Plant	WW	Caterpillar	Caterpillar	Diesel	250 kW
15	Peirce Island WWTP	WW	Caterpillar	Caterpillar	Diesel	750 kW

16	Mechanic Street Pumping Station	WW	Cummins	Onan	Diesel	750 kW
17	Deer Street Pumping Station	WW	Caterpillar	Caterpillar	Diesel	500 kW
18	Corporate Drive Pumping Station- new	WW	Caterpillar	Caterpillar	Nat.	100 kW
19	Madbury Water Treatment Plant- new	W	Caterpillar	Caterpillar	Diesel	750 kW
20	Newington Booster Station	W	New in 2000	New in 2000	Diesel	150 kW
21	Collins Well	W	Ford	Direct Drive Engine	Propane	5 kW
22	Portsmouth Well No. 1	W	Caterpillar	Caterpillar	Propane	75 kW
23	Water Department–Greenland Well Station. Stand-by direct drive motor for emergency well pumping.	W	Right Angle Drive Unit: Johnson Gear	Model #47639 Model #G2300X214	Propane	White 4 cylinder engine with PTO RPM: 1760
24	High/Hanover Parking Garage	DPW	Wisconsin	Katolight	Nat.	15 kW
25	Police Station Garage	Police	Komatsu	Onan	Diesel	60 kW
26	Central Fire Station	Fire	Ford	Onan	Nat. gas	225 kW
27	Public Works Facility	DPW	Cummings	Onan	Nat. gas	100 kW
28	City Hall	DPW	Cummins	Onan	Diesel	100 kW
29	Portsmouth High School	DPW	Caterpillar	Caterpillar	Diesel	1500 kW
30	Dondero Elementary School	School	Ford	Onan	Diesel	45kW
31	Madbury Well #3	W	Chrysler		Propane	
32	Madbury Well #2 Chrysler Marine 6 cylinder engine with PTO; Right Angle Drive Unit: Johnson Gear RPM: 1760	W	White 4 cylinder engine With PTO Model #G2300X214		Propane	
33	Fire Station # 2	Fire	Caterpillar Model G200LG2	Caterpillar	Diesel	25KVA
34	Haven Well	W	GM 8.1	Kohler	Propane	80kW

35	Pease Water Plant	W	John Deere	Kohler	Diesel	60kW
----	-------------------	---	------------	--------	--------	------

30-13 Audendum #2	38-13	Addendun	า #2
-------------------	-------	----------	------

City of Portsmouth Energy Accounts (Electricity)

Fire Department

Customer Key=PORT unless otherwise noted

E1 E2 E3 E4	Building Station 1 Station 3 Redundant Backup System Station 2	Account # 56041475062 56693041071 56199941022 56404935017	PSNH Street Address 170 Court Street 127 International Drive Peverly Hill Road 3000 Lafayette Road	Actual Physical Location Basement of Building Front of Bulding, Left Side On a Meter Board Near the Cell Back of Building, Right Side	Meter # S59146603 S40459898 T G20518959 S39223561	Service Ref # 297880004 350401002 189211003 725013009	Key
	Public Works						
E5 E6 E7 E8 E9 E10 E11 E12	Building Public Works 1 Public Works 2 Public Works 3 Public Works 4 Public Works 5 Public Works 6 Public Works 7 Public Works 8	Account # 56315595090 56927595033 56961595055 56808785026 56501595060 56402641070 56550551063 80-00-69506-1-4	PSNH Street Address Rock Street 1 Junkins Avenue Market Square Marcy Street Ladd Street 680 Peverly Hill Road 680 Peverly Hill Road Junkins Avenue	Actual Physical Location Old Storage Shed, Meter found of In back of parking lot near South Attached to the North Church At the Dam off of South Street & In a hidden courtyard behind the Front of Building Recycling Shed in Back of the Pi Attached to a pole near the polic	\$\$59848342 G56882188 NG23681889 FW65505626 \$89164658 rc\$36498190	Service Ref # 674801007 262680002 291880005 *001570009 355460004 *047901001 334611004 n/a	
	Library						
E13	Building Library 1	Account # 80006950952	PSNH Street Address Parrott Avenue	Actual Physical Location Front of Library, right of entrance	Meter # G58157521	n/a	
	Recreation						
E14 E15 E16 E17 E18 E19 E20 E22 E23	Building Recreation 1 Recreation 2 Recreation 3 Recreation 4 Recreation 5 Recreation 6 Recreation 7 Recreation 8 Recreation 9	Account # 56341451094 56365051077 56699301099 56987451085 56997611025 56274431063 56137431045 56630190072 56126341080	PSNH Street Address Parrott Avenue Peirce Island 3 Peirce Island Rockland Street Rockland Street 161 Rockland Street 30 Spinnaker Way Dodge Avenue	Actual Physical Location On Scoreboard south of Parrott <i>J</i> Pole at Shoreline of Peirce Island Pole at Shoreline of Peirce Island Peirce Boat Launch Shed South of Elywn & Rockland Underneath Bleachers on Leary Pole near south side of the Tenn At the front of the building on the NW side of Dodge Avenue & Gre	d,G63771128 d,W01619180 G90888076 D82450778 FG84111238 iisG91375174 e1S36498310	305611005 826211008 741570000 297511002 682780006 362001004 690101006 449360003 272701001	BEAN CONN CONN CONN ROCK BEAN CONN CONN

Parking Garage

E24 E25	Building High-Hanover Garage High-Hanover Garage 2	Account # 56861595056 56946551041	PSNH Street Address Hanover Street Hanover Street	Actual Physical LocationMeter #In front entry of garage off of Han(S61607641Inside the garage, near the back €G94445722	810880001 996611002
	Sewer Department				
E26 E27 E28 E29 E30 E31 E32 E33 E34 E35 E36 E37 E38 E39 E40 E41 E42 E43 E44 E45 E46 E47 E48 E49	Building Sewer 1 Sewer 2 Sewer 3 Sewer 4 Sewer 5 Sewer 7 Sewer 7 Sewer 8 Sewer 9 Sewer 10 Sewer 10 Sewer 11 Sewer 12 Sewer 12 Sewer 13 Sewer 13 Sewer 14 Sewer 15 Sewer 15 Sewer 16 Sewer 17 - Griffin Park Sewer 18 Sewer 19 Sewer 20 Sewer 21 Sewer 22 Sewer 23 Sewer 24 Sewer 25	Account # 56749051025 56002631083 56002631083 56002631083 8000695-10-2-6 56002631083 56002631083 56101541050 56002631083	PSNH Street Address 210 Clough Road 221 Northwest Street 4 Marsh Lane 131 Mill Pond Way 2 Deer Street 134 Preble Way 590 Market Street 91 Gosport Road 280 West Road 278 Constitution Avenue 329 Heritage Road 516 FW Hartford Drive FW Hartford Drive 3618 Lafayette Road 630 Lafayette Road 205 Griffin Road Marcy Street 215 Corporate Drive 120 Gosling Road 113 Mechanic Street 200 Peirce Island Rye St Parrott Ave	Actual Physical LocationMeter #Lift Station at Bracket/Clough Rd, D58356482Mini Lift Station at End of Northwe S21372406Mini Lift Station at End of Marsh LW76000051Mini Lift Station at End of Marsh LW76000051Mini Lift Station at End of Mill PonW75711419Station at Corner of Market and DG45209547Lift Station in back of Atlantic HeigD92517690Leslie Lift Station, near Market StrG41205788Station in back of private home in G45207736Lift Station across from National VW01726938Lift Station across from Great BayG23610503Lift Station south of business comG17931663Woodlands Lift Station 2 - off TJ (G91375172)Woodlands Lift Station 2 - off TJ (G91375172)Woodlands Lift Station 1 - In BackG93146024Ryeline Lift Station behind Great FW01646758Lift Station near Shopping Center W01469262Griffin Park Lift Station, Follow RoS16240737Inside Griffin Park Lift Station, Follow RoS16240737Inside Griffin Park Lift Station, Follow RoS16240737Lift Station past Fish MarketG50737158Lift Station Behind Ryder TruckD82658449Lift Station on Mechanic StreetG81249961Peirce Island Treatment Plant, In 'G42070241Pease Treatment Plant, On a smcG847709512G90888253	377311006 313870008 841870004 *073760008 n/a 107480001 927480003 708801001 447960005 989860002 323960008 466490006 904490003 391103001 319970001 361101004 461101004 461101004 46110104 540780003 767011004 204611001 PUBL n/a n/a n/a 920590002
2.0		00002001000			02000002
	Water Department				
E49 E50 E51 E52 E53 E54 E55 E56 E57 E58 E59 E60 E61 E62 E63	Building Water 1 Water 2 Water 3 Water 4 Water 5 Water 6 Water 7 Water 7 Water 8 Water 9 Water 10 Water 11 Water 12 Water 13 Water 14 Water 15	Account # 56970201083 56700241060 56503241028 56054201041 56347980013 56739041028 56696551035 56311141089 56540141025 56100241066 56541841011 56368351060 56442711016 8000661-01-2-7 564114241042	PSNH Street Address Mill Hill Road Spinney Road Constitution Avenue Harvard Street Greenland Road Grafton Drive Grafton Drive International Drive O Country Club Road Sherburne Road Spaulding Tpke Newington Northwood Road Post Road Greenland 60 Freshet Road Staysail Way, Water Tower	Actual Physical LocationMeter #Bellamy Resevoir, Near Dams & VS30259827Spinney Road TankS87003169Constitution TankG23681894Collins Well - Near abandoned buW01167481Greenland Well - on Griffin RoadG36470940Pease Treatment PlantG21129724Grafton WellD90167922Hobbs Hill Tank (Pinecrest off of (G62622677Smith WellS21009467PRV at Sherburne Road & Witme G16637544South US16/Spaulding Turnpike, IW01758551Northwood PRVS45800634Greenland WellS58398574Madbury Treatment Plant, On BacG42069931?G77183070	612370004 412601001 PORS 350601009 591370002 911260004 589401009 785711006 297401000 365501006 499501007 437011002 170611001 485780007 n/a 725601003

Traffic & Street Lights

	Traffic Light	Account #	PSNH Street Address	Actual Physical Location Meter #	
E63	Traffic Lights 1	56105595003	Middle Street	Corner of Middle & Miller, pole facS59848333	113180001
E64	Traffic Lights 2	56421595083	Court Street	On side of park at corner of Court G96225781	476501005
E65	Traffic Lights 3	56570401059	Peirce Island	North of Boat Launch, PiscataquaD92356108	261570000 PRES
E66	Traffic Lights 4	56954741013	Woodbury Avenue	NE corner of Woodbury/CommercG20171331	804011004
E67	Traffic Lights 5	56710495011	Woodbury Avenue	SW corner of Woodbury and RoclG80097641	*001901006
E68	Traffic Lights 6	56452695075	Woodbury Avenue	East side of bridge over the US1 IS57762419	*056801007
E69	Traffic Lights 7	56005595004	Woodbury Avenue	SE Corner of Gosling and Woodb D29621034	282370002
E70	Traffic Lights 8	56353641038	Islington Street	Between Summer & Cabot at ParlD58356676	682901009
E71	Traffic Lights 9	56680595063	Islington Street	SE Corner of Islington/Cabot, nex G67639977	399670009
E72	Traffic Lights 10	56044215085	Islington	Across from Graveyard & Next to S59846092	362603007
E73	Traffic Lights 11	56784595092	656 Islington Street	Bartlett/Islington in front of CVS D24081975	266490007
E74	Traffic Lights 12	56371741075	Ranger Way	Near the DOT project site and the D87026575	456011006
E75	Traffic Lights 13	56287741060	Dovekie Way	NW corner of Portsmouth AvenueS59848324	600111001
E76	Traffic Lights 14	56752841031	Fleet Street	Left side of street on a pole, betw(S50786131	552011002
E77	Traffic Lights 15	56021151055	Porter Street	Behind Condos on Porter Street, iG23730426	399311006
E78	Traffic Lights 16	56182551044	Livermore Street	On Board in Middle of Park on Liv S26622008	761711005
E79	Traffic Lights 17	56120495015	Deer Street	SE corner of Deer St and Maplew G98069343	780770000
E80	Traffic Lights 18	56020495016	State Street	SW corner of Fleet Street and StaG57865751	781880005
E81	Traffic Lights 19	56435355037	State Street	Pay & Display meter, at corner of S64576829	842613002
E82	Traffic Lights 20	56352695076	481 State Street	NE corner of State Street and MidD94316035	486880002
E83	Traffic Lights 21	56286595038	South Street	NE corner of South & Miller G97949683	934660003
E84	Traffic Lights 22	56690695044	South Street	NE Corner of South Street & Junk G92462378	282780006
E85	Traffic Lights 23	56294595095	South Street	NE corner of Elwyn & South Stree G75406072	461780005
E86	Traffic Lights 24	56884595091	South Street	SE corner of Union & South / Edg G29986194	571660001
E87	Traffic Lights 25	56220495014	Miller Avenue	SW corner of Lincoln & Miller S59843407	876560002
E88	Traffic Lights 26	56420495012	Vaughan Street	Attached to pedestal near SubwayS32246933	763780004
E89	Traffic Lights 27	56911595056	Maplewood Avenue	On Bridge over US1 Bypass G33828394	573401007
E90	Traffic Lights 28	56500495015	Maplewood Avenue	SE Corner of Maplewood and Cut G59529790	793870009
E91	Traffic Lights 29	56670695048	Daniel Street	North side of Daniel Street, directlW67544945	644770009
E92	Traffic Lights 30	56521595082	Daniel Street	SE corner of Congress St and Da S22993316	688770003
E93	Traffic Lights 31	56367785029	48 Pleasant Street	SE corner of State Street and Ple/W75954327	932770004
E94	Traffic Lights 32	56432695070	Ceres Street	On a pole at the NE Corner of CeiG93235206	459770005
E95	Traffic Lights 33	56922695077	500 Market Street	SW corner of Market Street, when W56564868	*021560003
E96	Traffic Lights 34	56284595006	Market Street	Meter is south of island on MarketS36775252	239460001
E97	Traffic Lights 35	56711595082	Kearsarge Way	NW corner of Kearsarge Way and S35277624	898480001
E98	Traffic Lights 36	56528885098	Granite Street	Wentworth-Alumni Field, Bathroor G50737070	798523003
E99	Traffic Lights 37	56994595007	Granite Street	NE Corner of Woodbury/Granite is 559848326	221470003
E100	Traffic Lights 38	56241595057	Heritage Avenue	SW corner of Heritage/Lafayette, S27411794	906401002
E101	Traffic Lights 39	56243441029	Greenland Road	NE corner of Greenland & Dodge, G53370632	675701000
E101	Traffic Lights 40	56552695074	Greenland Road	NE corner of Peverly Hill & MiddleS27413204	437990000
E102	Traffic Lights 41	56721841054	Peverly Hill Road	NE corner of Peverly Hill and MiroS27414471	303111005
E103	Traffic Lights 42	56460595069	Lafayette Road	SE Corner of Andrew Jarvis & Laf G24054196	315970008
E104	Traffic Lights 43	56341595080	Lafayette Road	NE corner Lafayette, north of GulfW65247181	167160004

Traffic & Street Lights

E106 E107 E108 E109 E110 E111 E112 E113 E114 E115 E116 E117 E118	Traffic Light Traffic Lights 44 Traffic Lights 45 Traffic Lights 46 Traffic Lights 47 Traffic Lights 48 Traffic Lights 49 Traffic Lights 50 Traffic Lights 51 Traffic Lights 53 Traffic Lights 53 Traffic Lights 54 Traffic Lights 55 Traffic Lights 56 Miscellaneous	Account # 56032695074 56761301092 56659801054 56267785020 56944651074 56273751032 56715595005 56340495019 56807790001 56411695042 56099301012 56941401069 56532695079	PSNH Street Address Summit Avenue Andrew Jarvis Drive Essex Avenue Essex Avenue Newcastle Avenue Pease Boulevard Pease Boulevard New Hampshire Avenue New Hampshire Avenue Marcy Street 57 Marcy Street Maplewood	Actual Physical Location Pole on right side, Blinking Light, Out in back, Shed on right side of Old Snack Shack Corner of Essex Avenue & Islingt Near historical water tower off of SE side of Marcy & Humphries, n NW side of Pease & Internationa NW side of Pease & Internationa NW corner of New Hampshire Av SW corner of International and N At the north side of Prescott Park Attached to building in middle of I ?	f G15077720 G17803659 cG77199114 ED91721676 cD94315988 G90774397 G89225860 cG99318254 cG56963620 G75522832	178660003 179713007 941813001 218470003 283811005 830911003 509501005 183601002 874601005 *094601004 545570003 191570000 604870009	PRES PRES
E119 E120 E121 E122 E123 E124 E125 E126 E127 E128	Traffic Light Miscellaneous 1 Miscellaneous 2 Miscellaneous 3 Miscellaneous 4 Miscellaneous 5 Miscellaneous 6 Miscellaneous 7 Miscellaneous 8 Miscellaneous 9 Miscellaneous 10	Account # 56329755003 56512151051 56871595088 56540495017 56321595084 56984595090 56252695077 56205595002 56910495019 56533201091	PSNH Street Address 0 Albacore Way Court St Peirce Island Mechanic St. Lafayette Road Woodbury Avenue Woodbury Avenue Woodbury Avenue Islington/Con Lafayette Road	Actual Physical Location In Atlantic Heights neighborhood, Traffic lights right of fire station, of Northern Side of Bridge Crossing In cemetary near Peirce Island R NW corner of Lafayette & Mirona NE Corner of Woodbury and Gra SE corner of Arthur Brady and W NE corner of Durgin and Woodbu NW corner of Islington/Congress NE corner of Lafayette(Middle) and	ND87024611 W77559601 cG80098175 , D82509396 rG25827262 cG69650628 NS21212342 ¿D58130521	*016121001 721311002 410701008 706501000 756970000 509370001 966370000 966401005 525801008 815970008	
	Street Lampa						
	Street Lamps						
_	Street Lamps	56638241042	Middle Street	2 Street Lamps, Tabulated by ho	uNo Meter	721601004	
	Lamp 2 Lamp 3	56638241042 56074911066	Off Middle Street	2 Street Lamps, Tabulated by ho Lamp, maybe inside of wedgewo		721601004 224980007	
	Lamp 2						
	Lamp 2 Lamp 3	56074911066	Off Middle Street	Lamp, maybe inside of wedgewo	cNo Meter	224980007	
	Lamp 2 Lamp 3 Lamp 4	56074911066 39830-47000	Off Middle Street Mechanic Street	Lamp, maybe inside of wedgewo Lamps	cNo Meter No Meter	224980007 unknown	
	Lamp 2 Lamp 3 Lamp 4 Lamp 5	56074911066 39830-47000 56842041048	Off Middle Street Mechanic Street Peirce Island	Lamp, maybe inside of wedgewo Lamps Lamps	cNo Meter No Meter No Meter	224980007 unknown 314401009	
	Lamp 2 Lamp 3 Lamp 4 Lamp 5 Lamp 6	56074911066 39830-47000 56842041048 56689931095	Off Middle Street Mechanic Street Peirce Island Peirce Island	Lamp, maybe inside of wedgewo Lamps Lamps Lamps	cNo Meter No Meter No Meter No Meter	224980007 unknown 314401009 629401006	
	Lamp 2 Lamp 3 Lamp 4 Lamp 5 Lamp 6 Lamp 7	56074911066 39830-47000 56842041048 56689931095 56968611095	Off Middle Street Mechanic Street Peirce Island Peirce Island Rock Street	Lamp, maybe inside of wedgewo Lamps Lamps Lamps 2 Lamps for School	cNo Meter No Meter No Meter No Meter No Meter	224980007 unknown 314401009 629401006 460780007	
	Lamp 2 Lamp 3 Lamp 4 Lamp 5 Lamp 6 Lamp 7 Lamp 8	56074911066 39830-47000 56842041048 56689931095 56968611095 56165411034	Off Middle Street Mechanic Street Peirce Island Peirce Island Rock Street Ranger Way	Lamp, maybe inside of wedgewo Lamps Lamps Lamps 2 Lamps for School Lamps	cNo Meter No Meter No Meter No Meter No Meter No Meter	224980007 unknown 314401009 629401006 460780007 910580005	
	Lamp 2 Lamp 3 Lamp 4 Lamp 5 Lamp 6 Lamp 7 Lamp 8 Lamp 9	56074911066 39830-47000 56842041048 56689931095 56968611095 56165411034 56927841031	Off Middle Street Mechanic Street Peirce Island Peirce Island Rock Street Ranger Way Junkins Avenue	Lamp, maybe inside of wedgewo Lamps Lamps 2 Lamps for School Lamps Lamps Lamps Lamps	cNo Meter No Meter No Meter No Meter No Meter No Meter No Meter	224980007 unknown 314401009 629401006 460780007 910580005 256111003	
	Lamp 2 Lamp 3 Lamp 4 Lamp 5 Lamp 6 Lamp 7 Lamp 8 Lamp 9 Lamp 10 Lamp 11	56074911066 39830-47000 56842041048 56689931095 56968611095 56165411034 56927841031 80-01-06901-7-2 56199051046	Off Middle Street Mechanic Street Peirce Island Peirce Island Rock Street Ranger Way Junkins Avenue 1 Junkins Avenue Highland Street	Lamp, maybe inside of wedgewo Lamps Lamps 2 Lamps for School Lamps Lamps Lamps Lamps Lamps Lamps	cNo Meter No Meter No Meter No Meter No Meter No Meter No Meter No Meter	224980007 unknown 314401009 629401006 460780007 910580005 256111003 n/a	
	Lamp 2 Lamp 3 Lamp 4 Lamp 5 Lamp 6 Lamp 7 Lamp 8 Lamp 9 Lamp 10 Lamp 11 Lamp 12	56074911066 39830-47000 56842041048 56689931095 56968611095 56165411034 56927841031 80-01-06901-7-2 56199051046 56968611095	Off Middle Street Mechanic Street Peirce Island Peirce Island Rock Street Ranger Way Junkins Avenue 1 Junkins Avenue Highland Street Rockland Street	Lamp, maybe inside of wedgewo Lamps Lamps 2 Lamps for School Lamps Lamps Lamps Lamps Lamps Lamps Lamps	cNo Meter No Meter No Meter No Meter No Meter No Meter No Meter No Meter No Meter	224980007 unknown 314401009 629401006 460780007 910580005 256111003 n/a 102311007 unknown	
	Lamp 2 Lamp 3 Lamp 4 Lamp 5 Lamp 6 Lamp 7 Lamp 8 Lamp 9 Lamp 10 Lamp 11 Lamp 12 Lamp 13	56074911066 39830-47000 56842041048 56689931095 56968611095 56165411034 56927841031 80-01-06901-7-2 56199051046 56968611095 56274431063	Off Middle Street Mechanic Street Peirce Island Peirce Island Rock Street Ranger Way Junkins Avenue 1 Junkins Avenue Highland Street Rockland Street Rockland Street	Lamp, maybe inside of wedgewo Lamps Lamps 2 Lamps for School Lamps Lamps Lamps Lamps Lamps Lamps Lamps Lamps Lamps	cNo Meter No Meter	224980007 unknown 314401009 629401006 460780007 910580005 256111003 n/a 102311007 unknown unknown	
	Lamp 2 Lamp 3 Lamp 4 Lamp 5 Lamp 6 Lamp 7 Lamp 8 Lamp 9 Lamp 10 Lamp 11 Lamp 12 Lamp 13 Lamp 14	56074911066 39830-47000 56842041048 56689931095 56968611095 56165411034 56927841031 80-01-06901-7-2 56199051046 56968611095 56274431063 56450401054	Off Middle Street Mechanic Street Peirce Island Peirce Island Rock Street Ranger Way Junkins Avenue 1 Junkins Avenue Highland Street Rockland Street Daniel Street	Lamp, maybe inside of wedgewo Lamps Lamps 2 Lamps for School Lamps Lamps Lamps Lamps Lamps Lamps Lamps Lamps Lamps Lamps	cNo Meter No Meter	224980007 unknown 314401009 629401006 460780007 910580005 256111003 n/a 102311007 unknown 985570005	
	Lamp 2 Lamp 3 Lamp 4 Lamp 5 Lamp 6 Lamp 7 Lamp 7 Lamp 8 Lamp 9 Lamp 10 Lamp 11 Lamp 12 Lamp 13 Lamp 14 Lamp 15	56074911066 39830-47000 56842041048 56689931095 56968611095 56165411034 56927841031 80-01-06901-7-2 56199051046 56968611095 56274431063 56450401054 56539311076	Off Middle Street Mechanic Street Peirce Island Peirce Island Rock Street Ranger Way Junkins Avenue 1 Junkins Avenue Highland Street Rockland Street Daniel Street Crescent Way	Lamp, maybe inside of wedgewo Lamps Lamps 2 Lamps for School Lamps Lamps Lamps Lamps Lamps Lamps Lamps Lamps Lamps Lamps Lamps	cNo Meter No Meter	224980007 unknown 314401009 629401006 460780007 910580005 256111003 n/a 102311007 unknown 985570005 *047480007	
	Lamp 2 Lamp 3 Lamp 4 Lamp 5 Lamp 6 Lamp 7 Lamp 8 Lamp 9 Lamp 10 Lamp 11 Lamp 12 Lamp 13 Lamp 14 Lamp 15 Lamp 16	56074911066 39830-47000 56842041048 56689931095 56968611095 56165411034 56927841031 80-01-06901-7-2 56199051046 56968611095 56274431063 56450401054 56539311076 56657790044	Off Middle Street Mechanic Street Peirce Island Peirce Island Rock Street Ranger Way Junkins Avenue 1 Junkins Avenue Highland Street Rockland Street Rockland Street Daniel Street Crescent Way Suzanne Drive	Lamp, maybe inside of wedgewo Lamps Lamps 2 Lamps for School Lamps Lamps Lamps Lamps Lamps Lamps Lamps Lamps Lamps Lamps Lamps Lamps	cNo Meter No Meter	224980007 unknown 314401009 629401006 460780007 910580005 256111003 n/a 102311007 unknown 985570005 *047480007 257960005	
	Lamp 2 Lamp 3 Lamp 4 Lamp 5 Lamp 6 Lamp 7 Lamp 7 Lamp 9 Lamp 10 Lamp 11 Lamp 12 Lamp 13 Lamp 14 Lamp 15 Lamp 16 Lamp 17	56074911066 39830-47000 56842041048 56689931095 56968611095 56165411034 56927841031 80-01-06901-7-2 56199051046 56968611095 56274431063 56274431063 56274431063 56657790044 56657790044	Off Middle Street Mechanic Street Peirce Island Peirce Island Rock Street Ranger Way Junkins Avenue 1 Junkins Avenue Highland Street Rockland Street Rockland Street Daniel Street Crescent Way Suzanne Drive Lafayette Road	Lamp, maybe inside of wedgewo Lamps Lamps 2 Lamps for School Lamps Lamps Lamps Lamps Lamps Lamps Lamps Lamps Lamps Lamps Lamps Lamps Lamps Lamps	cNo Meter No Meter	224980007 unknown 314401009 629401006 460780007 910580005 256111003 n/a 102311007 unknown 985570005 *047480007 257960005 unknown	
	Lamp 2 Lamp 3 Lamp 4 Lamp 5 Lamp 6 Lamp 7 Lamp 8 Lamp 9 Lamp 10 Lamp 10 Lamp 11 Lamp 12 Lamp 13 Lamp 14 Lamp 15 Lamp 16 Lamp 17 Lamp 18	56074911066 39830-47000 56842041048 56689931095 56968611095 56165411034 56927841031 80-01-06901-7-2 56199051046 56968611095 56274431063 56450401054 566539311076 56657790044 56807790001 56089890057	Off Middle Street Mechanic Street Peirce Island Peirce Island Rock Street Ranger Way Junkins Avenue 1 Junkins Avenue Highland Street Rockland Street Rockland Street Daniel Street Crescent Way Suzanne Drive	Lamp, maybe inside of wedgewo Lamps Lamps Lamps 2 Lamps for School Lamps	cNo Meter No Meter	224980007 unknown 314401009 629401006 460780007 910580005 256111003 n/a 102311007 unknown unknown 985570005 *047480007 257960005 unknown 866070008	
	Lamp 2 Lamp 3 Lamp 4 Lamp 5 Lamp 6 Lamp 7 Lamp 8 Lamp 9 Lamp 10 Lamp 10 Lamp 11 Lamp 12 Lamp 13 Lamp 13 Lamp 14 Lamp 15 Lamp 16 Lamp 17 Lamp 18 Lamp 19	56074911066 39830-47000 56842041048 56689931095 56968611095 56165411034 56927841031 80-01-06901-7-2 56199051046 56968611095 56274431063 56450401054 56539311076 56657790044 56807790001 56089890057 56101901007	Off Middle Street Mechanic Street Peirce Island Peirce Island Rock Street Ranger Way Junkins Avenue 1 Junkins Avenue Highland Street Rockland Street Daniel Street Crescent Way Suzanne Drive Lafayette Road Regina Road Andrew Jarvis Drive	Lamp, maybe inside of wedgewo Lamps Lamps Lamps 2 Lamps for School Lamps Lamps Lamps Lamps Lamps Lamps Lamps Lamps Lamps Lamps Lamps Lamps Lamps Lamps 2 Street Lamps, found in back of Outdoor Lighting, 1 Lamp, Billed	cNo Meter No Meter	224980007 unknown 314401009 629401006 460780007 910580005 256111003 n/a 102311007 unknown 985570005 *047480007 257960005 unknown 866070008 825970008	
	Lamp 2 Lamp 3 Lamp 4 Lamp 5 Lamp 6 Lamp 7 Lamp 8 Lamp 9 Lamp 10 Lamp 10 Lamp 11 Lamp 12 Lamp 13 Lamp 14 Lamp 15 Lamp 16 Lamp 17 Lamp 18 Lamp 19 Lamp 20	56074911066 39830-47000 56842041048 56689931095 56968611095 56165411034 56927841031 80-01-06901-7-2 56199051046 56968611095 56274431063 56450401054 56539311076 56657790044 56807790001 56089890057 56101901007 56462201021	Off Middle Street Mechanic Street Peirce Island Peirce Island Rock Street Ranger Way Junkins Avenue 1 Junkins Avenue Highland Street Rockland Street Rockland Street Daniel Street Crescent Way Suzanne Drive Lafayette Road Regina Road Andrew Jarvis Drive Dodge Avenue	Lamp, maybe inside of wedgewo Lamps Lamps 2 Lamps for School Lamps Lamps Lamps Lamps Lamps Lamps Lamps Lamps Lamps Lamps Lamps 2 Street Lamps, found in back of Outdoor Lighting, 1 Lamp, Billed Lamps	cNo Meter No Meter	224980007 unknown 314401009 629401006 460780007 910580005 256111003 n/a 102311007 unknown 985570005 *047480007 257960005 unknown 866070008 825970008 791370002	
	Lamp 2 Lamp 3 Lamp 4 Lamp 5 Lamp 6 Lamp 7 Lamp 8 Lamp 9 Lamp 10 Lamp 10 Lamp 11 Lamp 12 Lamp 13 Lamp 14 Lamp 15 Lamp 16 Lamp 17 Lamp 18 Lamp 19 Lamp 20 Lamp 21	56074911066 39830-47000 56842041048 56689931095 56968611095 56165411034 56927841031 80-01-06901-7-2 56199051046 56968611095 56274431063 56450401054 56539311076 56657790044 566807790001 56089890057 56101901007 56462201021 80-01-06902-5-5	Off Middle Street Mechanic Street Peirce Island Peirce Island Rock Street Ranger Way Junkins Avenue 1 Junkins Avenue 1 Junkins Avenue Highland Street Rockland Street Daniel Street Crescent Way Suzanne Drive Lafayette Road Regina Road Andrew Jarvis Drive Dodge Avenue City Hall	Lamp, maybe inside of wedgewo Lamps Lamps Lamps 2 Lamps for School Lamps Lamps Lamps Lamps Lamps Lamps Lamps Lamps Lamps Lamps 2 Street Lamps, found in back of Outdoor Lighting, 1 Lamp, Billed Lamps Lamps	cNo Meter No Meter	224980007 unknown 314401009 629401006 460780007 910580005 256111003 n/a 102311007 unknown 985570005 *047480007 257960005 unknown 866070008 825970008 825970008 791370002 n/a	
	Lamp 2 Lamp 3 Lamp 4 Lamp 5 Lamp 6 Lamp 7 Lamp 8 Lamp 9 Lamp 10 Lamp 10 Lamp 11 Lamp 12 Lamp 13 Lamp 14 Lamp 15 Lamp 16 Lamp 17 Lamp 18 Lamp 19 Lamp 20 Lamp 21 Lamp 22	56074911066 39830-47000 56842041048 56689931095 56968611095 56165411034 56927841031 80-01-06901-7-2 56199051046 56968611095 56274431063 56450401054 56657790044 56657790044 566897790001 56089890057 56101901007 56462201021 80-01-06902-5-5 56745611079	Off Middle Street Mechanic Street Peirce Island Peirce Island Rock Street Ranger Way Junkins Avenue 1 Junkins Avenue 1 Junkins Avenue Highland Street Rockland Street Rockland Street Daniel Street Crescent Way Suzanne Drive Lafayette Road Regina Road Andrew Jarvis Drive Dodge Avenue City Hall Rockland Street/Com Ctr	Lamp, maybe inside of wedgewo Lamps Lamps Lamps 2 Lamps for School Lamps Lamps Lamps Lamps Lamps Lamps Lamps Lamps Lamps Lamps 2 Street Lamps, found in back of Outdoor Lighting, 1 Lamp, Billed Lamps Lamps Lamps	cNo Meter No Meter	224980007 unknown 314401009 629401006 460780007 910580005 256111003 n/a 102311007 unknown 985570005 *047480007 257960005 unknown 866070008 825970008 825970008 791370002 n/a 547680000	
	Lamp 2 Lamp 3 Lamp 4 Lamp 5 Lamp 6 Lamp 7 Lamp 8 Lamp 9 Lamp 10 Lamp 10 Lamp 11 Lamp 12 Lamp 13 Lamp 14 Lamp 15 Lamp 16 Lamp 17 Lamp 18 Lamp 19 Lamp 20 Lamp 21	56074911066 39830-47000 56842041048 56689931095 56968611095 56165411034 56927841031 80-01-06901-7-2 56199051046 56968611095 56274431063 56450401054 56539311076 56657790044 566807790001 56089890057 56101901007 56462201021 80-01-06902-5-5	Off Middle Street Mechanic Street Peirce Island Peirce Island Rock Street Ranger Way Junkins Avenue 1 Junkins Avenue 1 Junkins Avenue Highland Street Rockland Street Daniel Street Crescent Way Suzanne Drive Lafayette Road Regina Road Andrew Jarvis Drive Dodge Avenue City Hall	Lamp, maybe inside of wedgewo Lamps Lamps Lamps 2 Lamps for School Lamps Lamps Lamps Lamps Lamps Lamps Lamps Lamps Lamps Lamps 2 Street Lamps, found in back of Outdoor Lighting, 1 Lamp, Billed Lamps Lamps	cNo Meter No Meter	224980007 unknown 314401009 629401006 460780007 910580005 256111003 n/a 102311007 unknown 985570005 *047480007 257960005 unknown 866070008 825970008 825970008 791370002 n/a	

Portsmouth Schools Building High School	Account # 8000696-03-5-7	PSNH Street Address Andrew Jarvis Drive	Actual Physical Location	Meter # G82053153	Service Ref #
Tigh School	8000090-03-3-7	Andrew Jarvis Drive		G82053155	Unknown
				G12058533	Unknown
				G12058533	Unknown
Athletic Bldg.	56232051003	50A Andrew Jarvis Drive		D91767632	50211004
PHS School Sign	56061841078	Lafayette Road		W78561865	160111009
5		3		S32801208	254111003
PHS School Sign Middle School	56735841082	Lafayette Road			
	8000696-02-7-4	Parrott Ave		G89001181	n/a
Middle School	8000696-06-9-6	155 Parrot Ave		G42069881	n/a
Middle School	56188716013	155 Parrot Ave		S66171858	855123004
New Franklin	56246411045	1 Franklin Drive		S49660325	32580006
NFS School Sign	56635841083	Dennett Street		G91278022	127011004
NFS School Sign	56626841001	Dennett Street		D499462156	164011002
Little Harbour	8000696-01-9-1	Clough Drive		G60824561	n/a
LH School Sign	56876741034	South Street		G18722156	775011005
LH School Sign	56912741097	South Street		G35730536	729901008
Dondero	56382041002	Van Buren Ave		S38493799	346401003
Sherburne/RJL	56077980068	Sherburne Road		G17802283	488260006

Invoices and Notices

A separate invoice for the approximately 167 meters/locations will be sent to the Addressees, indicated below. All notices should be directed to the Addressees as well. The successful Vendor will provide monthly invoices with the total of kilowatt-hours of electrical power delivered for that month.

Sewer Division, Water Division, Parking Division, Department of Public Works Public Works ATTN: Laurie Wheeler 680 Peverly Hill Road Portsmouth, NH 03801

603-766-1422 lwheeler@cityofportsmouth.com

School Department and Recreation Department

ATTN: Steve Bartlett 1 Junkins Ave, Suite 402 Portsmouth, NH 03801

603-610-4161 sbartlett@portsmouth.K12.nh.us

Fire Department

ATTN: Tracy Freeman 170 Court Street Portsmouth, NH 03801

603-427-1515 tefreeman@cityofportsmouth.com

Library

ATTN: Mary Ann List 175 Parrott Ave Portsmouth, NH 03801

603-766-1710 malist@cityofportsmouth.com

Addendum #2 RFP 38-13 Electrical Power Supply April 15, 2013

SCHEDULE OF ALTERNATES:

<u>Bid Alternate No. 1</u> – Provide electrical power for 24-month period.

Price in Words

Price in Figures

Bid Alternate No. 2 - Provide electrical power for 36-month period.

Price in Words

Price in Figures

End of Addendum 2