93 PLEASANT STREET



COVER SHEET P1.1 **93 PLEASANT STREET** HDC WORK SESSION 2 - June 2, 2021

HDC DRAWING SHEET LIST

COVER SHEET
PROJECT SUMMARY
HISTORY
EXISTING CONDITIONS - CONTEXT
EXISTING CONDITIONS - SITE
EXISTING SITE PLAN
PROPOSED FIRST FLOOR PLAN
PROPOSED ROOF PLAN
STREET SECTIONS
STREET SECTIONS
3D MASSING DIAGRAMS
3D MASSING DIAGRAMS
3D MASSING DIAGRAMS
MASSING DIAGRAM - ELEVATIONS





500' CONTEXT MAP



PROJECT AREA - AERIAL PERSPECTIVE VIEW

RESTORATION AND REHABILITATION. EXISTING BUILDING: TREADWELL-JENNESS HOUSE c. 1818 3 STORIES + BASEMENT CURRENT USE: OFFICE AND GALLERY (AUCTION) SPACE PROPOSED USE: OFFICE (FLOORS B & 1) AND APARTMENTS (FLOORS 2 & 3)

NEW CONSTRUCTION WORKFORCE HOUSING APARTMENTS, NEW STRUCTURE LOCATED IN PARKING LOT BEHIND TREADWELL-JENNESS HOUSE. 2 STORIES + SHORT STORY; 1 LEVEL UNDERGROUND PARKING.



93 PLEASANT STREET



TREADWELL-JENNESS HOUSE - HISTORY TIMELINE

1696

Site developed as Thomas Packer Sr's House Son was Sherriff Thomas Packer of Ruth Blay fame. May have been used as fortification, tavern & lodging.

1818

Current brick mansion built by Mrs Ann (Stocker Pearse) Treadwell; widow of Robert Odiorne Treadwell.

1901

House purchased by E.G. Merrick; used as hotel. Bowling alley built at rear yard.





c. 1875

c. 1890





1784 Purchased by Col. William Brewster, used as an Inn.

Hales Map, 1813

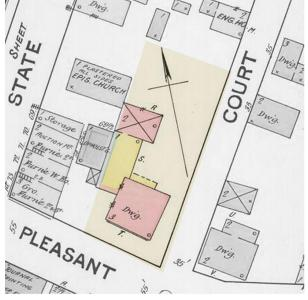
1800 House sold to John Greenleaf, used as a tavern. House destroyed by fire in 1813; stone wall survived.



1877 Map, D.Bremmer

1851 House purchased by Richard Jenness, Mayor & State Rep/Senator.

1908 House purchased by Elks Club.



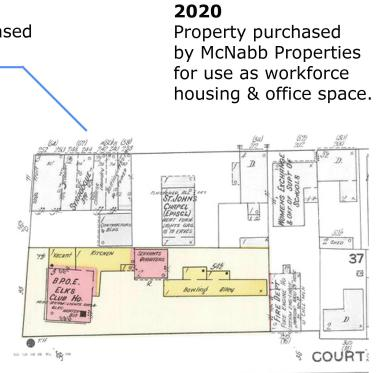
1887 Sanborn Map



1990

House purchased by Northeast Auctions.

c. 1959



¹⁹¹⁰ Sanborn Map



LOWER COURT STREET





Reuben-Shapleigh House

423









EAST

454





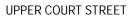
26 Atkinson - Strawberry Court

126 State



370











PLEASANT STREET

EAST

229



EAST 🛥



213



179 (Cpt Thompson)









Langdon Mansion











300 (1st Pentacostal Church)



Laighton House

-----WEST



Fernald-Richardson House

Temple Israel




202 Old Fire Station



92 Pleasant



170 New Fire Station




South Church (rear)


















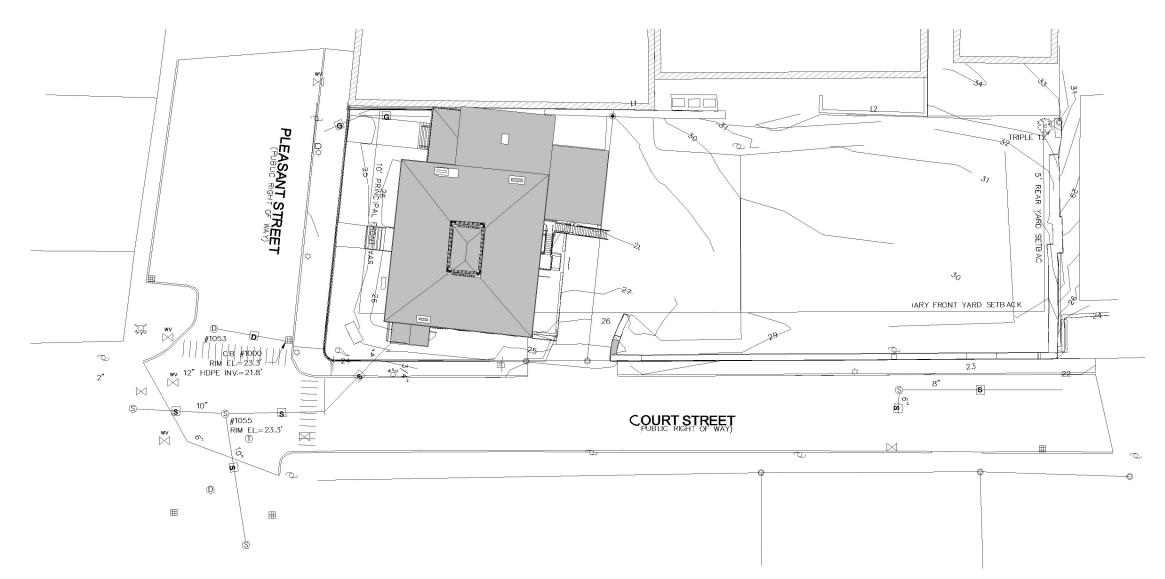








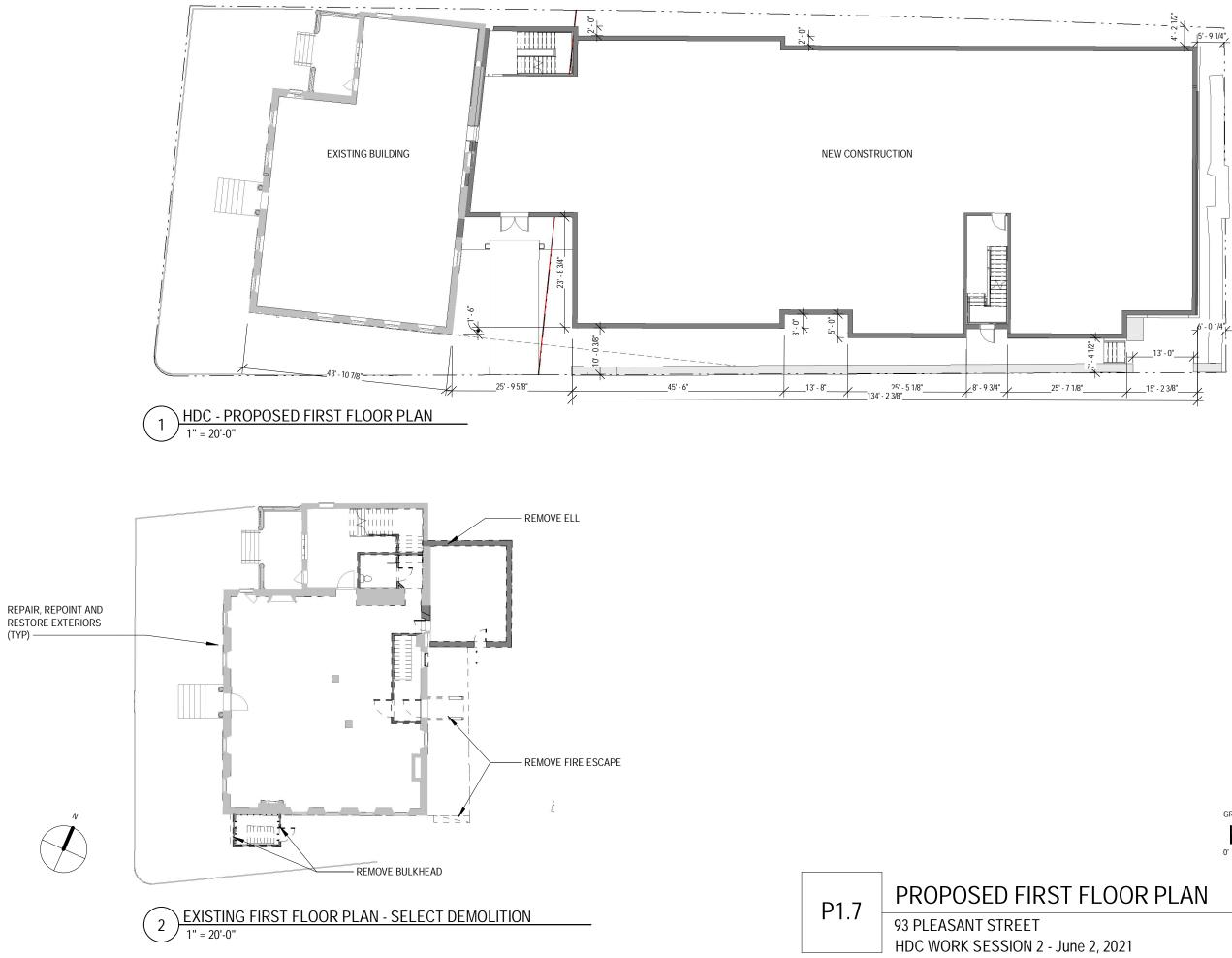
EXISTING SITE PLAN 1" = 30'-0" 1



∰ #1023



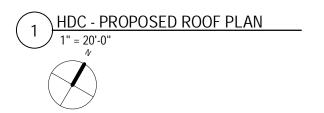


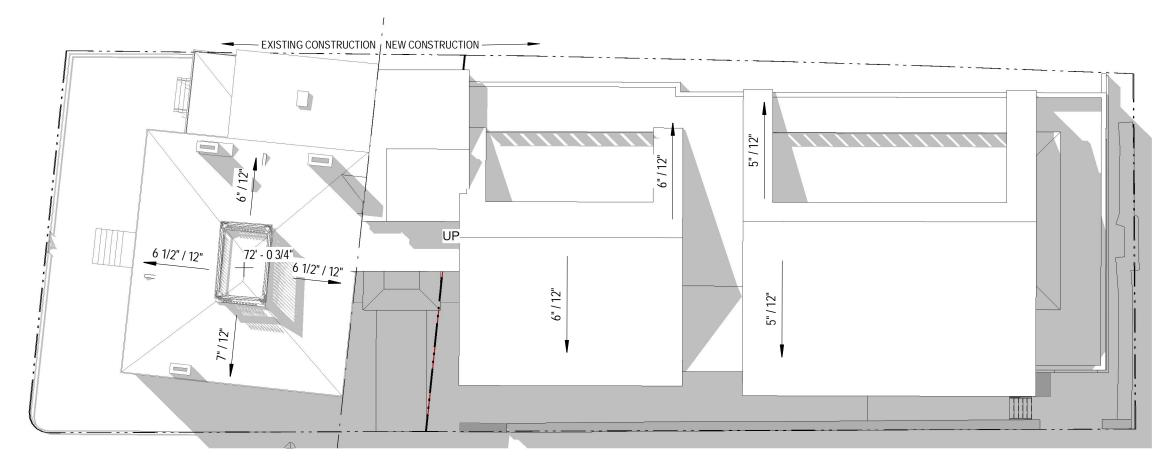




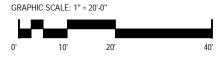


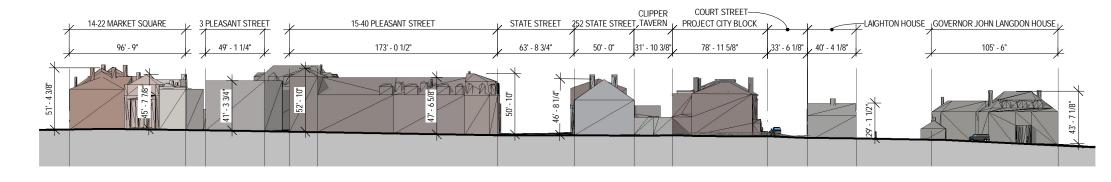




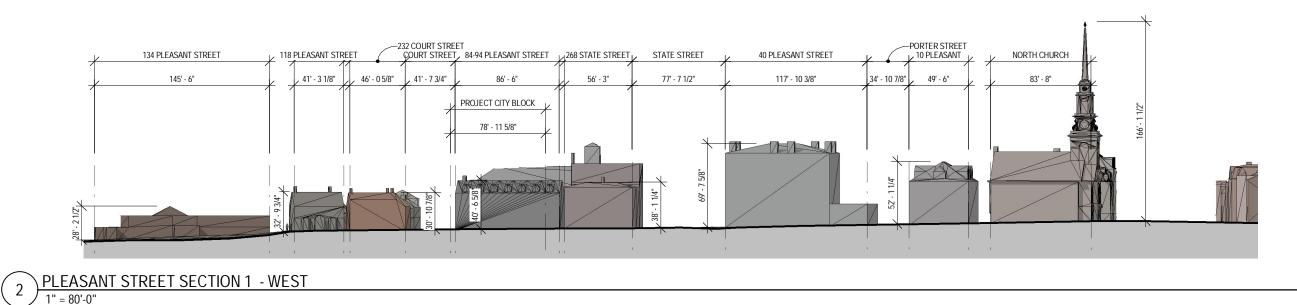






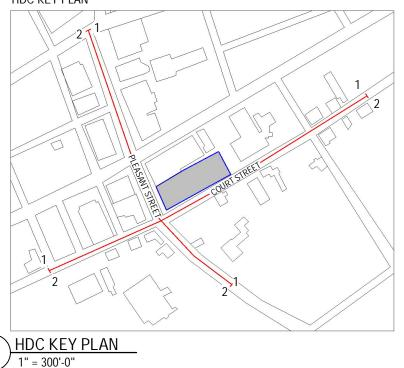






P1.9





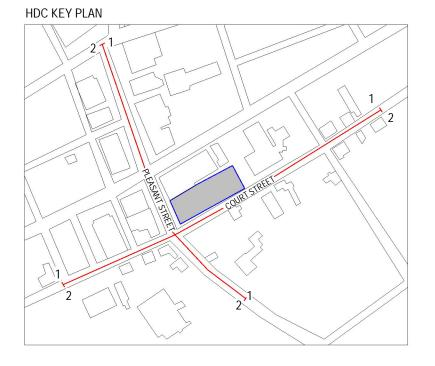


STREET SECTIONS

93 PLEASANT STREET

HDC WORK SESSION 2 - June 2, 2021

HDC KEY PLAN 1" = 300'-0"



COURT STREET SECTION 1 - NORTH

COURT STREET SECTION 2 - SOUTH

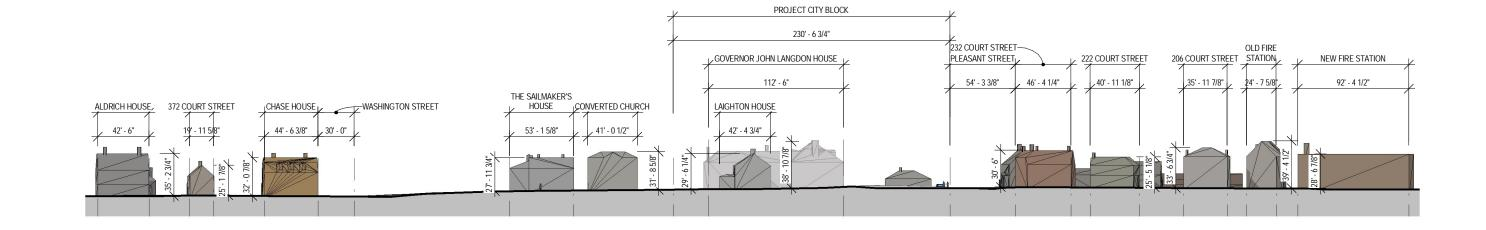
1

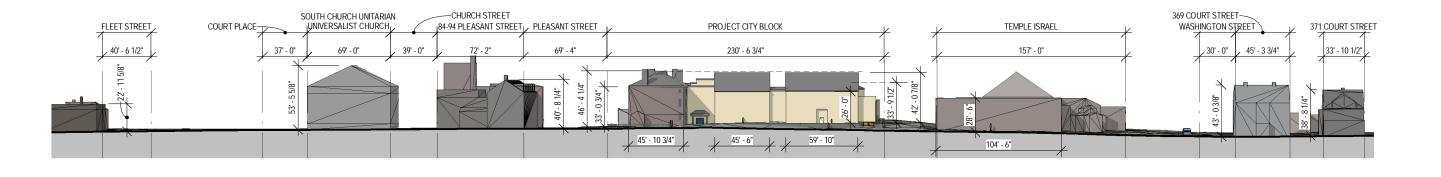
2

1" = 80'-0"

1" = 80'-0"

STREET SECTIONS P1.10 **93 PLEASANT STREET** HDC WORK SESSION 2 - June 2, 2021





93 PLEASANT ST










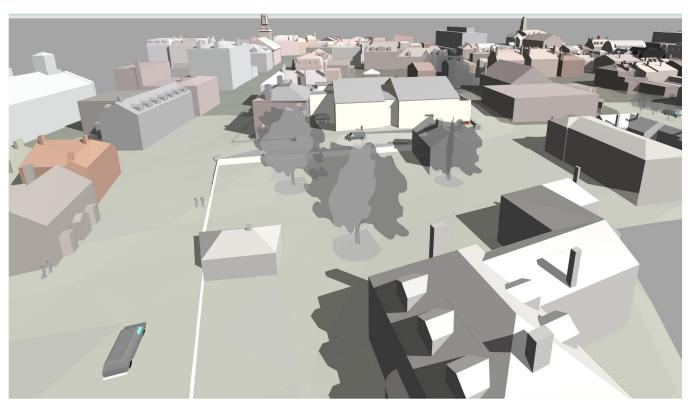
3D View A-high from Pleasant @ Citizens Bank

1











3D View C-high from Pleasant @ Langdon Mansion

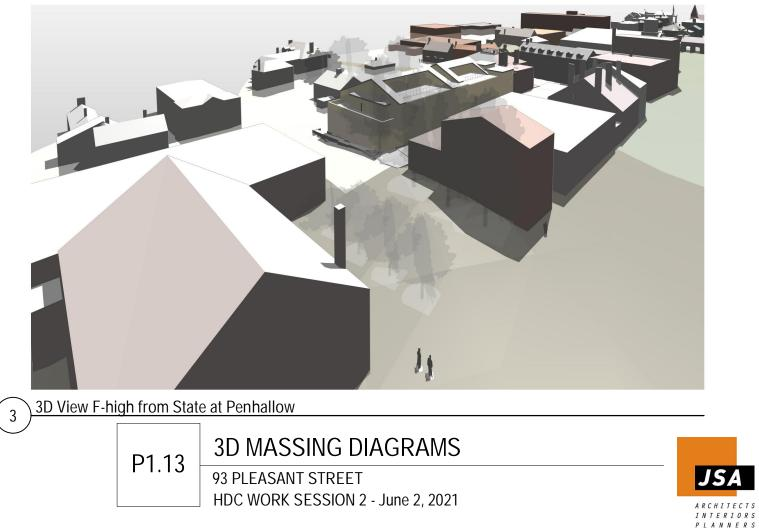
1

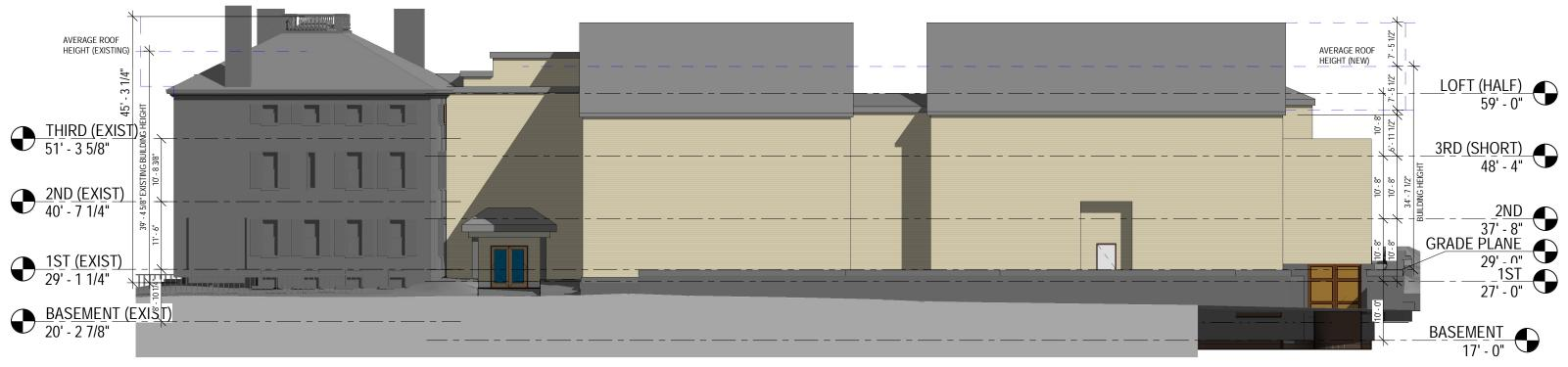












1 MASSING ELEVATION - COURT STREET 1/16" = 1'-0"





