ORDINANCE

THE CITY OF PORTSMOUTH ORDAINS

That the Ordinances of the City of Portsmouth, Chapter 10 – Zoning Ordinance, be amended as follows:

- A. Amend Article 4 Zoning Districts and Use Regulations Section 10.440 Table of Uses Residential, Mixed Residential, Business, and Industrial Districts, as follows:
 - (1) Change Use #3.512 Indoor performance facility with occupancy more than 500 to be allowed by Special Exception (S) in the Business (B) and Character 4W (CD4-W) Districts.
 - (2) Under use category 19 (Accessory Uses) Insert new use #19.50 as follows:
 - "19.50 Outdoor dining or drinking area, as accessory to a permitted principal use" as permitted (P) in CD5,CD4, GB, G1, and G2 and allowed by conditional use permit (CUP) in CD4-L2, B, and CD4-W. In all other districts this use would be prohibited.
- B. Amend Article 5A Character-Based Zoning Figure 10.5A41.10A Development Standards, as follows:
 - (1) Amend the table of building and facade types for Character District 4 Limited (CD4-L1/CD4-L2) as follows (additions to existing language **bolded**; remaining language unchanged from existing):

BUILDING TYPES

See Figure 10.5A43.60 for building type definitions		
permitted*		
permitted**		
CD4-L1: not permitted		
CD4-L2: permitted		
not permitted		
not permitted		
permitted*		
not permitted		
permitted**		
permitted		
permitted		

^{*}Not permitted in the Downtown Overlay District

**Residential uses are not permitted on the ground floor in the Downtown Overlay District

FAÇADE TYPES

Figure 10.5A43.10 for façade type definitions		
Except where required façade types are indicated on Map 10.5A21C, the		
below standards apply:		
Porch	permitted	
Stoop	permitted*	
Step	only permitted where indicated on	
	Map 10.5A21C	
Shopfront	CD4-L1: only permitted where	
	indicated on Map 10.5A21C	
	CD4-L2: permitted	
Officefront	only permitted where indicated on	
	Map 10.5A21C	
Forecourt	permitted*	
Recessed-entry	permitted	
Dooryard	permitted	
Terrace	not permitted	
Gallery	not permitted	
Arcade not permitted		

^{*}Not permitted in the Downtown Overlay District

(3) Amend the table of building and facade types for Character District 4 – West End (CD4-W) as follows (additions to existing language **bolded**; remaining language unchanged from existing):

BUILDING TYPES

See Figure 10.5A43.60 for building type definitions		
House	not permitted	
Duplex	not permitted	
Rowhouse	permitted	
Apartment building	permitted	
Live/work building	permitted*	
Small commercial building	permitted	
Large commercial building	permitted	
Cottage	not permitted	
Paired House	not permitted	
Gateway Townhouse	not permitted	
Mixed-Use Building	permitted*	
Flex Space Building	permitted	
Community Building	permitted	

^{*}Residential uses are not permitted on the ground floor

FAÇADE TYPES

Figure 10.5A43.10 for façade type definitions			
Except where required façade types are indicated on Map 10.5A21C, the			
below standards apply:			
Porch	not permitted		
Stoop	permitted		
Step	permitted		
Shopfront	permitted		
Officefront	permitted		
Forecourt	not permitted		
Recessed-entry	permitted		
Dooryard	permitted		
Terrace	not permitted		
Gallery	permitted		
Arcade	permitted		

(4) Amend the table of building and facade types for Character District 4 (CD4) as follows (additions to existing language **bolded**; remaining language unchanged from existing):

BUILDING TYPES

See Figure 10.5A43.60 for building type definitions		
House	not permitted	
Duplex	not permitted	
Rowhouse	permitted*	
Apartment building	permitted*	
Live/work building	permitted**	
Small commercial building	permitted	
Large commercial building	permitted	
Cottage	not permitted	
Paired House	not permitted	
Gateway Townhouses	not permitted	
Mixed-Use Building	permitted**	
Flex Space Building	permitted	
Community Building	permitted	

^{*}Not permitted in the Downtown Overlay District

FAÇADE TYPES

Figure 10.5A43.10 for façade type definitions		
Except where required façade types are indicated on Map 10.5A21C, the		
below standards apply:		
Porch not permitted		
Stoop	permitted	

^{**}Residential uses are not permitted on the ground floor in the Downtown Overlay District

Step	permitted	
Shopfront	permitted	
Officefront	permitted	
Forecourt	not permitted	
Recessed-entry	permitted	
Dooryard	permitted	
Terrace	not permitted	
Gallery	permitted	
Arcade	permitted	

(5) Amend the table of building and facade types for Character District 5 (CD5) as follows (additions to existing language **bolded**; remaining language unchanged from existing):

BUILDING TYPES

20:22::10 : : : 20		
See Figure 10.5A43.60 for building type definitions		
House	not permitted	
Duplex	not permitted	
Rowhouse	not permitted	
Apartment building	not permitted	
Live/work building	permitted*	
Small commercial building	permitted	
Large commercial building	permitted	
Cottage	not permitted	
Paired House	not permitted	
Gateway Townhouse	not permitted	
Mixed-Use Building	permitted*	
Flex Space Building	permitted	
Community Building	permitted	

^{*}Residential uses are not permitted on the ground floor in the Downtown Overlay District

FAÇADE TYPES

Figure 10.5A43.10 for façade type definitions			
Except where required façade types are indicated on Map 10.5A21C, the			
below standards apply:			
Porch	not permitted		
Stoop	permitted		
Step	permitted		
Shopfront	permitted		
Officefront	permitted		
Forecourt	not permitted		
Recessed-entry	permitted		
Dooryard not permitted			
Terrace not permitted			

DRAFT – 05/14/2018 4

Gallery	permitted
Arcade	permitted

C. Amend Article 5A Character Based Zoning – Section 10.5A42 Building Placement by inserting a new section as follows:

10.5A42.40 North Mill Pond Public View Corridors
All new buildings or structures located within 400' of the North Mill Pond shall be located in such a way as to maintain existing public views with a terminal vista of the North Mill Pond from the intersecting streets of Dover Street, Cabot Street, and Langdon Street. Except for existing obstructions, the public view corridor shall be maintained for a minimum width of the existing public right-of-way of the nearest intersecting street as listed above.

- C. Amend Article 5A Character-Based Zoning Figure 10.5A43.10 Façade Types, as follows:
 - (1) In the definition of Dooryard, add the following under permitted districts:

CD4-L1, CD4-L2, CD4-W, CD4. This façade type is not permitted in the Downtown Overlay District.

- (2) In the definition of Terrace, add CD4-W to permitted districts.
- (3) In the definition of Gallery, add CD4-W to permitted districts.
- (4) In the definition of Arcade, add CD4-W, CD4, and CD5 to permitted districts.
- D. Amend the table in Section 10.5A43.31 as follows (additions to existing language **bolded**; remaining language unchanged from existing):

DRAFT – 05/14/2018 5

Height Requirement Area	Minimum Height in Stories	Maximum Height in Stories	Maximum Height in Feet
1 story	1	1	20
1 story (short 2 nd)	1	1 + short 2 nd	20
2 stories	2	2	35
2 stories (short 3 rd)	2	2 + short 3 rd	35
2-3 stories	2	3	40
2-3 stories (short 4 th)	2	3 + short 4 th	45
2-4 stories	2	4	50
2-4 stories (short 5 th)	2	4 + short 5 th	60
2-5 stories	2	5	60

- E. Amend Article 5A Character-Based Zoning Figure 10.5A43.60 Building Types, as follows:
 - (1) Amend the definition of Duplex as follows (additions to existing language **bolded**; remaining language unchanged from existing):

A residential building with two vertically-separated units with separate entrances. The building may have yards/setbacks on all sides, or it may be divided along the party wall by a lot line where permitted by the standards of the Character district.

(2) Amend the definition of Rowhouse as follows (deletions from existing language striken; additions to existing language bolded; remaining language unchanged from existing):

A building that may occupy the full width of the lot and shares a party wall with one or more buildings of the same type, with a minimal front yard yard/setback along the front of the lot or development site.

(3) Amend the definition of Apartment Building as follows (additions to existing language **bolded**; remaining language unchanged from existing):

A building **designed for residential use** that has the appearance of a multifamily dwelling, with yards/**setbacks** on all sides.

(4) Amend the definition of Small Commercial Building as follows (deletions from existing language striken; additions to existing language bolded; remaining language unchanged from existing):

- A building **designed for non-residential use** with a shopfront or officefront façade type and minimal or no yard/setback along the front of the lot or development site front yard, and that is no more than 3 stories in height.
- (5) Amend the definition of Large Commercial Building as follows (deletions from existing language striken; additions to existing language bolded; remaining language unchanged from existing):
 - A building with a shopfront or officefront façade type and minimal or no **yard/setback along the front of the lot or development site** front yard, and that is 4 or more stories in height.
- (6) Amend the definition of Paired House as follows (deletions from existing language striken; additions to existing language bolded; remaining language unchanged from existing):

A residential building designed for residential use type with narrow massing and horizontally attached or semi-attached dwelling units generally perpendicular to the front of the lot or development site front lot line. These buildings contain up to 3 dwelling units and are often designed to resemble large farmhouses with attached carriage houses.

Permitted districts: G1, G2, CD4-L1, CD4-L2
This building type is not permitted in the Downtown Overlay District.

- (7) In the definition of Mixed Use Building, add CD4, CD4-W, and CD5.
- (8) In the definition of Flex Space / Fabrication Building, add CD4-W.
- (9) In the definition of Community Building, delete G1, G2 under permitted districts and add All Districts.
- F. Amend Article 5A Character-Based Zoning Figure 10.5A45.10 Community Spaces, as follows:
 - (1) Add Permitted Districts: All Districts to the definitions of all community space types except Outdoor Dining Café.
 - (2) Amend the definition of Wide Pedestrian Sidewalk by inserting "a minimum of 10" in width unless otherwise defined by the Ordinance" after sidewalk in the first sentence.
 - (3) Amend the definition of Outdoor Dining Café as follows (deletions from existing language striken; additions to existing language bolded; remaining language unchanged from existing):

DRAFT – 05/14/2018 7

An Ooutdoor dining cafes community space are is permitted as an ancillary activity of a any restaurant, pub, or other food and drink establishment where the principal use is otherwise allowed in the district. The operator of the outdoor dining cafe may be granted permission from the City for locations on the public sidewalk. The area must provide deeded public access to qualify as Community Space in the Character Districts.

- (4) Amend Permitted Districts for Outdoor Dining Café to include CD4-L2, CD4, CD4-W, CD-5.
- (5) Amend the definition of Courtyard by inserting "a landscaped park" after "enclosed".
- G. Amend the Table in Section 10.5A46.10 Incentives to Development Standards as follows (deletions to existing language striken; additions to existing language bolded; remaining language unchanged from existing):

	INCENTIVES		
DEVELOPMENT STANDARDS	North End Incentive Overlay District	West End Incentive Overlay District	
Maximum building coverage	No Change	80%	
Maximum building footprint	30,000 sf	30,000 sf ¹	
Maximum building block length	No Change	No Change ²	
Minimum lot area	No Change	2,000 sf	
Minimum lot area per dwelling unit	No Change	No minimum	
Maximum building height	Plus 1 story up to 10 ft ^{3,4}	Plus 1 story up to 10 ft ^{3,4,1,2}	
Minimum ground story height	No Change	9 feet	
Ground story parking	Permitted with a liner building ⁵	Permitted with a liner building ⁵	
Minimum off-street parking	Residential: 1 space per dwelling unit 0.5 space per micro-unit	Residential: 1 space per dwelling unit 0.5 space per microunit Non-residential: 25% reduction from underlying standard	

- ¹ Except for CD4-L2 where the maximum building footprint shall be 3,500 SF.
- ² Except for CD4-L2 where the maximum building block length shall be 100 feet.
- ^{4, 3} In order to receive the building height incentive, the sidewalk width in front of any façade shall be at least 10 feet plus two feet for each story of building height above three stories. Any property area needed to comply with this requirement shall count as open space as listedrequired in Figures 10.5A41.10A-D (Development Standards) and as community space; even if less than 15 feet in width.
- ^{2,4} For parcels over 80,000 sq. ft. in area that are located south of Islington Street, up to two stories or 20 feet may be added to the maximum building height provided both requirements listed under Section 10.5A46.22 (1) and (2) are met.
- ⁵ If ground floor parking is proposed, at least 50% of the ground story facing a public street shall include a liner building designed as a shopfront for commercial space.
- H. Amend Section 10.5A46.20 Requirements to Receive Incentives to the Development Standards as follows (deletions to existing language striken; additions to existing language **bolded**; remaining language unchanged from existing):
 - 10.5A46.21 For a lot located adjacent to, or within 100 feet of, North Mill Pond, Hodgson Brook or the Piscataqua River, the development shall include aprovide community space consisting of equal to 20% of the lot area that includes a continuous public greenway at least 20 feet in width with a multi-use path and that is parallel to and located within 50 feet of the waterfront for the entire length of the rear or side lot line. Trail connections to abutting streets and sidewalks shall be provided and there shall be no buildings between the waterfront and the greenway unless otherwise approved by the Planning Board. The greenway shall include legal and physical access to abutting lots or public ways. When access is not available due to current conditions on an abutting lot, provisions shall be made for future access in a location determined by the Planning Board.
- I. Amend Article 15 Definitions, Section 10.1530 Terms of General Applicability, as follows:
 - (1) In the definition of building block length revised as follows (deletions to existing language striken; additions to existing language bolded; remaining language unchanged from existing):

Measured along a street-or, public way, or public greenway, the building block length shall be the total length of a continuous building facade regardless of fire

separation, common walls, or property lines. Individual building blocks shall be separated by open space or community space areas of at least 15 feet in width.

J. Amend Map 105A21B Building Height Standards as set forth in document titled "Proposed Zoning Map (10.5A21B) Amendment for 105 Bartlett Street and the North Mill Pond" revised 4-10-18.

The City Clerk shall properly alphabetize and/or re-number the ordinances as necessary in accordance with this amendment.

All ordinances or parts of ordinances inconsistent herewith are hereby deleted.

This ordinance shall take effect upon its passage.

	APPROVED:
ADOPTED BY COUNCIL:	Jack Blalock, Mayor
Kelli L. Barnaby, City Clerk	

P = Permitted S = Special Exception CU = Conditional Use Permit N = Prohibited

Section 10.440 Table of Uses – Residential, Mixed Residential, Business and Industrial Districts

	Use	R		GRA GRB		GA/ MH	MRO CD4- L1	$(1)4_{-}$	MRB	CD5 CD4	GB	G1	G2	B CD4- W	WB	OR	I	WI	Supplemental Regulations
1. R	. Residential Uses																		
1.10	Single family dwelling	P	P	P	P	N	P	P	P	P	N	P	P	N	N	N	N	N	
1.20	Accessory dwelling unit																		10.814 (Accessory Dwelling Units)
	1.21 Attached	CU	CU	CU	CU	N	CU	CU	CU	CU	N	CU	CU	N	N	N	N	N	
	1.22 Detached	CU	CU	CU	N	N	N	N	N	N	N	N	N	N	N	N	N	N	
1.25	Garden Cottage	CU	CU	CU	CU	N	CU	CU	CU	CU	N	N	N	N	N	N	N	N	10.815 (Garden Cottages)
1.30	Two-family dwelling	N	N	P	P	P	P	P	P	P	N	P	P	N	N	N	N	N	10.640 (Downtown Overlay district)
1.40	Townhouse	N	N	S	P	P	P	P	P	P	N	P	P	P	N	N	N	N	10.640 (Downtown Overlay district)
1.50	Multifamily dwelling																		10.5A32 (Character district
	1.51 3 or 4 dwelling units	N	N	S	P	P	P	P	P	P	N	P	P	P	N	N	N	N	permitted uses) 10.640 (Downtown Overlay district)
	1.52 5 to 8 dwelling units	N	N	N	S	P	P	P	P	P	N	P	P	P	N	N	N	N	10.813 (Multifamily Dwellings in
	1.53 More than 8 dwelling units	N	N	N	N	P	N	N	N	P	N	P	P	P	N	N	N	N	the Business District)
1.60	Conversion of a building existing on January 1, 1980, with less than the required minimum lot area per dwelling unit specified in Article 5																		10.640 (Downtown Overlay District) 10.812 (Conversion of Existing Dwelling to Multifamily Dwelling)
	1.61 To 2 dwelling units	N	N	S	S	N	P	P	P	S	N	N	N	N	N	N	N	N	

As Amended Through December 4, 2017

P = Permitted $S = Special Exception$	CU = Conditional Use Permit	N = Prohibited
---------------------------------------	-----------------------------	----------------

Use	R		GRA GRB		GA/ MH	MRO CD4- L1	CD4- L2	MRB	CD5 CD4	GB	G1	G2	B CD4- W	WB	OR	I	WI	Supplemental Regulations
3. Educational, Religious, Charitable, Cultural and Public Uses																		
3.10 Place of assembly																		
3.11 Religious	S	S	S	N	N	S	S	S	S	S	S	S	S	N	N	N	N	
3.12 Other nonprofit	N	N	N	N	N	S	S	S	S	S	S	S	S	N	N	N	N	
3.20 School																		
3.21 Primary or secondary	N	N	N	N	N	S	S	P	P	P	S	S	P	P	N	N	N	
3.30 Post-secondary	N	N	N	N	N	S	S	P	P	P	S	S	P	N	P	P	N	
3.30 Historic preservation building	S	S	S	S	S	P	P	P	P	P	P	P	P	N	P	N	N	10.821 (Historic Preservation Buildings and Museums)
3.40 Museum	N	N	N	N	N	P	P	N	P	P	S	S	P	N	P	N	N	10.821 (Historic Preservation Buildings and Museums)
3.50 Performance facility																		
3.51 Indoor performance facility																		10.592 (location)
3.511 Occupancy up to 500 person s	N	N	N	N	N	N	N	N	P	P	S	S	<u>PS</u>	N	N	N	N	10.860 (hours of operation)
3.512 Occupancy more than 500	N	N	N	N	N	N	N	N	S	P	N	N	N	N	N	N	N	
3.52 Outdoor performance facility																		10.592 (location)
3.521 Occupancy up to 500 persons	N	N	N	N	N	N	N	N	S	S	S	S	N	N	N	N	N	10.822 (yards)
3.522 Occupancy more than 500	N	N	N	N	N	N	N	N	S	S	N	N	N	N	N	N	N	10.860 (hours of operation)

As Amended Through-December 4, 2017
4-9

P = Permitted	S = Special Exception	CU = Conditional Use Permit	N = Prohibited
I = I climitted	5 = Special Exception	CC = Conditional Osc 1 crimit	14 = 1 Tombited

	Use	R		GRA GRB		GA/ MH	MRO CD4- L1	CD4- L2	MRB	CD5 CD4	GB	G1	G2	B CD4- W	WB	OR	I	WI	Supplemental Regulations
							Т			1									
19.40	Drive-through facility, as accessory use to a permitted principal use	N	N	N	N	N	N	N	N	N	CU	CU	N	CU	N	CU	N	N	10.835 (accessory drive-through uses)
19.50	Outdoor dining or drinking area, as accessory to a permitted principal use	N	<u>N</u>	N	<u>N</u>	N	<u>N</u>	CU	<u>N</u>	<u>P</u>	<u>P</u>	<u>P</u>	<u>P</u>	<u>CU</u>	N	<u>N</u>	N	N	
20.	Accessory Storage																		
20.10	Indoor storage of motor vehicles or boats as an accessory use	P	P	P	P	P	P	P	P	P	P	P	P	P	P	P	P	P	
20.20	Outdoor storage of registered motor vehicles owned by residents of the premises or business. Such vehicles may include only one commercial vehicle, which shall be limited to no more than 2 axles and 6 wheels.	P	P	P	P	P	P	P	P	P	P	P	P	P	P	P	P	P	
20.30	Outdoor storage for not more than 9 consecutive months of boats owned by residents of the property:																		
	20.31 Not more than one motorboat or sailboat longer than 12 feet	P	P	P	P	P	P	P	P	P	P	P	P	P	P	P	P	P	
	20.32 Any number of (a) motorboats or sailboats up to 12 feet in length, or (b) hand-powered craft (canoes and kayaks) without restriction as to length	P	P	P	P	P	Р	P	P	P	P	P	P	P	P	P	P	P	

As Amended Through-December 4, 2017
4-24

Article 5A Character-Based Zoning

Section 10.5A10 General
Section 10.5A20 Regulating Plan
Section 10.5A30 Character District Use Standards
Section 10.5A40 Character District Development Standards
Section 10.5A50 Civic Districts
Section 10.5A60 Definitions

Section 10.5A10 General

10.5A11 Purpose and Intent

The purpose of Article 5A is to encourage **development** that is compatible with the established character of its surroundings and consistent with the City's goals for the preservation or enhancement of the area. This is accomplished by providing a range of standards for the elements of **development** and **building**s that define a place.

10.5A12 Applicability

- 10.5A12.10 Article 5A shall apply to the Character districts and Civic districts as shown on the **Regulating Plan**.
- 10.5A12.20 Municipal districts are shown on the **Regulating Plan** for reference but are governed by other sections of the Zoning Ordinance (specifically, Sections 10.460 and 10.560) and not by Article 5A.

10.5A13 Compliance with Regulating Plan

- 10.5A13.10 In the Character districts and Civic districts, all **lots**, **buildings**, **structures**, **uses**, and **development** shall comply with the requirements of Article 5A, as well as with all other provisions of this Zoning Ordinance that are not superseded by Article 5A.
- 10.5A13.20 No **development**, subdivision, re-subdivision or construction of or on any **building**, **lot** or parcel of land shall occur except pursuant to the **Regulating Plan** and in compliance with all standards and requirements for the district.

10.5A14 Relationship to Other Provisions of the Zoning Ordinance

- 10.5A14.10 The provisions of Article 5A shall take precedence over all other provisions of the Zoning Ordinance that are in conflict with Article 5A.
- 10.5A14.20 All provisions of the Zoning Ordinance that are not specifically modified or superseded by Article 5A, or that are not in conflict with Article 5A, shall apply to **lot**s, **building**s and **use**s in the Character districts and Civic districts.

10.5A15 Relationship to Other Regulations, Codes and Ordinances

- 10.5A15.10 Any proposed subdivision of land shall comply with the Subdivision Rules and Regulations, in addition to the requirements of Article 5A.
- 10.5A15.20 Any **development** that requires Site Plan Review under the Site Plan Review Regulations shall comply with such Regulations, in addition to the requirements of Article 5A.
- 10.5A15.30 The provisions of Article 5A do not modify or supersede any provision of the **Building Code**, other City ordinances or regulations, or State laws relating to the **development** of land.

10.5A16 Figures

10.5A16.10 The standards and definitions in the following figures are an integral part of Article 5A:

```
Figure 10.5A41.10A – Development Standards: Character District 4–
Limited (CD4-L1/CD4-L2)

Figure 10.5A41.10B – Development Standards: Character District 4–
West End (CD4-W)

Figure 10.5A41.10C – Development Standards: Character District 4
(CD4)

Figure 10.5A41.10D – Development Standards: Character District 5
(CD5)

Figure 10.5A43.10 – Façade Types

Figure 10.5A43.60 – Building Types

Figure 10.5A45.10 – Community Spaces
```

10.5A16.20 The diagrams, photographs and illustrations contained in the above figures are provided only to provide reference to certain regulating elements and indicate general character within the various districts and shall have regulatory force and effect only to that extent.

10.5A17 Definitions

Terms used throughout Article 5A may be defined in the figures (Façade Types, Building Types, and Community Spaces), in Section 10.5A60, in Article 15 or elsewhere in the Zoning Ordinance. Terms not so defined shall be accorded their commonly accepted meanings. In the event of any conflict between the definitions in Article 5A, those in Article 15, other sections of the Zoning Ordinance, the Subdivision Rules and Regulations, or any other local land use ordinances, rules or regulations, those of Article 5A shall take precedence unless the context clearly indicates otherwise.

Section 10.5A20 Regulating Plan

10.5A21 General

10.5A21.10 Contents of Regulating Plan

The **Regulating Plan** is the Zoning Map for the Character districts and Civic districts. The **Regulating Plan** consists of the following maps:

- Map 10.5A21A Character Districts and Civic Districts
- Map 10.5A21B Building Height Standards
- Map 10.5A21C Special Requirements for Façade Types, Front Lot Line Buildout, and Uses

10.5A21.20 Building Height Standards

- 10.5A21.21 Assignments for specific **building heights** require a **building** to have no more than the designated maximum number of **stories** or the maximum height in feet (whichever is lower) and no less than the designated minimum number of **stories**.
- 10.5A21.22 When a **lot** is assigned to more than one **building height** standard the **lot** shall be apportioned as follows:
 - (a) A **building height** standard designated along the **front lot line** or **street** shall apply to the portion of the **lot** that is 50 feet or less from such **lot line** or **street**.
 - (b) A **building height** standard designated along a water body shall apply to the portion of the **lot** that is 100 feet or less from the mean high water line.
 - (c) More than 50 feet from a **front lot line** or **street** and more than 100 feet from a water body, the **building height** may increase to the highest **building height** standard designated for the **lot**.
 - (d) Where a **lot** has less depth from the **front lot line**, **street** or water body than the required minimum distances stated above, the lowest **building height** standard for the **lot** shall be applied to the required linear distance from the **lot line**, **street** or water body.

10.5A21.30 Special Requirements for Façade Types, Front Lot Line Buildout, and Uses

The following standards shall apply when so designated by the **Regulating Plan**:

(a) Specific **façade** type requirements apply to designated properties at the **sidewalk** level. Where a permitted **building** type conflicts with a required **façade** type, the **façade** type shall supersede.

- (b) For waterfront **lots** on Ceres Street, the maximum **front lot line buildout** shall be 50%, and **buildings** shall have a wood-sided appearance.
- (c) Specific **use** requirements apply to designated properties along the waterfront area (see Sections 10.5A34-35).

10.5A22 Regulating Plan Amendment

10.5A22.10 General

The **Regulating Plan** may be amended in accordance with the provisions of Section 10.150 (Changes and Amendments), subject to the further provisions of Section 10.5A22.20.

10.5A22.20 Application Requirements

An application for a **Regulating Plan** amendment initiated by or on behalf of the owner of property shall be accompanied by a site plan for such property that complies with the requirements for a request for Design Review under the Site Plan Review Regulations.

Section 10.5A30 Character District Use Standards

- 10.5A31 **Buildings**, **structures** and land within a Character district shall comply with the **use** regulations set forth for the applicable district in Section 10.440, except as specified below:
- 10.5A32 A **lot** within the Downtown Overlay District shall comply with the requirements of Section 10.642 Ground Floor Uses.
- 10.5A33 In addition to the **uses** permitted in the underlying Character districts, **lot**s in the Waterfront Use Overlay as shown on Map 10.5A21C shall also permit **uses** 9.60, 12.20, 12.22 and 12.40 as set forth in Section 10.440 (Table of Uses).
- 10.5A34 In addition to the **use**s permitted in Character District 4, waterfront **lot**s on Ceres Street as shown on Map 10.5A21C shall also permit the **use**s permitted in the Waterfront Industrial district as set forth in Section 10.440.

Section 10.5A40 Character District Development Standards

10.5A41 Development Standards

Development, **structures** and **lot**s within Character districts shall comply with the applicable general description and standards set forth in Figures 10.5A41.10A-D (Development Standards) and elsewhere in Article 5A.

FIGURE 10.5A41.10A DEVELOPMENT STANDARDS CHARACTER DISTRICT 4—LIMITED (CD4-L1/CD4-L2)

These districts consist of medium density areas with a mix of medium to large **houses**. Upper floor **uses** are almost entirely residential. **Ground floors** include some commercial **office uses**; areas zoned CD4-L2 also allow some **restaurant** and retail **uses** on the **ground floor**. There are shallow **front yards** and shallow to medium **side yards**, with variable private **landscaping**, and on-site accessory parking. **Streets** have **sidewalks** and **street** trees, and define medium to large **blocks**.



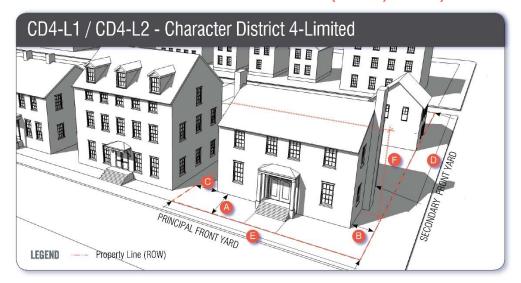








FIGURE 10.5A41.10A DEVELOPMENT STANDARDS CHARACTER DISTRICT 4—LIMITED (CD4-L1/CD4-L2)



BUILDING PLACEMENT – PRINCIPAL BUILDING

Maximum principal	15 ft						
front yard							
Maximum secondary	12 ft						
front yard	•						
Side yard	5 ft min. to 20 ft max.						
	Greater of 5 ft from						
Minimum rear yard	rear lot line or 10 ft 🕛						
	from center line of alley						
Front lot line buildout	60% min. to 80% max.						

BUILDING AND LOT OCCUPATION

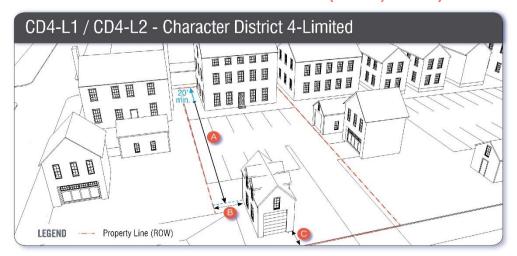
Maximum building block length	80 ft	•
Maximum façade	50 ft (see Section	
modulation length	10.5A43.20)	
Maximum entrance	NR	
spacing	NIX	
Maximum building	60%	
coverage	0070	
Maximum building	2,500 sf	
footprint	2,300 81	
Minimum lot area	3,000 sf	

Minimum lot area per dwelling unit	3,000 sf				
Minimum open space	25%				
Maximum ground floor	NR				
GFA per use	INK				

BUILDING FORM — PRINCIPAL BUILDING

Building height	See Map 10.5A21.B & Section 10.5A43.30							
Maximum finished floor surface of ground floor above sidewalk grade	36"							
Minimum ground story height	11 ft							
Façade glazing: Shopfront façade Other façade types	70% min. 20% min. to 40% max.							
Roof type	flat, gable, hip, gambrel, mansard							
Roof pitch, if any								
Gable	6:12 min. to 12:12 max							
Hip	3:12 min.							
Mansard/gambrel	6:12 min. to 30:12 max.							

FIGURE 10.5A41.10A DEVELOPMENT STANDARDS CHARACTER DISTRICT 4—LIMITED (CD4-L1/CD4-L2)



BUILDING PLACEMENT — OUTBUILDING

Minimum front yard	20 ft behind a of a principa	
Minimum side yard	3 ft	В
Minimum rear yard	3 ft	6

BUILDING TYPES

See Figure 10.5A43.60 for	building type definitions
House	permitted*
Duplex	permitted*
Rowhouse	permitted*
Apartment building	permitted*
Live/work building	permitted**
Small commercial	CD4-L1: not permitted
building	CD4-L2: permitted
Large commercial building	not permitted
Cottage	not permitted
Paired House	permitted*
Gateway Townhouse	not permitted
Mixed-Use Building	permitted**
Flex Space Building	<u>permitted</u>
Community Building	<u>Permitted</u>

^{*}Not permitted in the Downtown Overlay District
**Residential uses are not permitted on the ground
floor in the Downtown Overlay District
BUILDING & LOT USE

See Sections 10.5A30 and 10.440

FAÇADE TYPES

See Figure 10.5A43.10 for **façade** type definitions Except where required **façade** types are indicated on Map 10.5A21C, the below standards apply:

Porch	permitted
Stoop	permitted*
	only permitted where
Step	indicated on Map
	10.5A21C
	CD4-L1: only permitted
	where indicated on Map
Shopfront	10.5A21C
	CD4-L2: permitted
	only permitted where
Officefront	indicated on Map
	10.5A21C
Forecourt	permitted*
Recessed-entry	permitted
Dooryard	permitted
Terrace	not permitted
Gallery	not permitted
<u>Arcade</u>	not permitted
*Not permitted in the Do	wntown Overlay District

*Not permitted in the Downtown Overlay District PARKING

See Section 10.5A44.30	
COMMUNITY SPACE	
See Section 10.5A45	

FIGURE 10.5A41.10B DEVELOPMENT STANDARDS CHARACTER DISTRICT 4—WEST END (CD4-W)

This district consists of a medium-to-high density area with a mix of **building** types and residential, retail, and other commercial **uses**. There are shallow or no **front yards** and medium to no **side yards**, with variable private **landscaping** and on-site accessory parking. **Streets** have **sidewalks** and **street** trees or other pedestrian amenities, and define medium **blocks**.



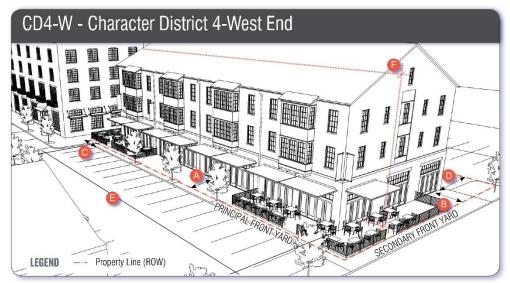








FIGURE 10.5A41.10B DEVELOPMENT STANDARDS CHARACTER DISTRICT 4—WEST END (CD4-W)



BUILDING PLACEMENT - PRINCIPAL BUILDING*

Maximum principal front yard	10 ft
Maximum secondary front yard	15 ft B
Side yard	NR (6)
Minimum rear yard	Greater of 5 ft from rear lot line or 10 ft from center line of alley
Minimum front lot line buildout	50%

^{*} Except for items listed under Section 10.5A42.12

BUILDING AND LOT OCCUPATION

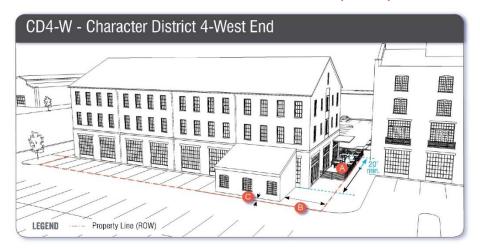
Maximum building	200 ft
block length	20011
Maximum façade	80 ft (see Section
modulation length	10.5A43.20)
Maximum entrance	50 ft
spacing	30 It
Maximum building	60%
coverage	00%
Maximum building	15,000 sf (or as allowed by
footprint	Section 10.5A43.40)

Minimum lot area	5,000 sf
Minimum lot area per	2.500 af
dwelling unit	2,500 sf
Minimum open space	15%
Maximum ground floor	15 000 of
GFA per use	15,000 sf

BUILDING FORM — PRINCIPAL BUILDING

Building height	See Map 10.5A21.B & Section 10.5A43.30
Maximum finished floor	
surface of ground floor	36"
above sidewalk grade	
Minimum ground story	12 ft
height	1211
Façade glazing:	
Shopfront façade	70% min.
Other façade types	20% min. to 50% max.
Poof type	flat, gable, hip, gambrel,
Roof type	mansard
Roof pitch, if any	
Gable	6:12 min. to 12:12 max
Hip	3:12 min.
Mansard/gambrel	6:12 min. to 30:12 max.

FIGURE 10.5A41.10B DEVELOPMENT STANDARDS CHARACTER DISTRICT 4—WEST END (CD4-W)



BUILDING PLACEMENT — OUTBUILDING

Minimum front yard	20 ft behind a	a façade 👝
	of a principa	l building
Minimum side yard	0 ft	В
Minimum rear yard	3 ft	0

BUILDING TYPES

See Figure 10.5A43.60 for	r building type definitions
House	not permitted
Duplex	not permitted
Rowhouse	permitted
Apartment building	permitted
Live/work building	permitted*
Small commercial	parmittad
building	permitted
Large commercial	permitted
building	permitted
<u>Cottage</u>	not permitted
Paired House	not permitted
Gateway Townhouses	not permitted
Mixed-Use Building	permitted*
Flex Space Building	<u>permitted</u>
Community Building	<u>Permitted</u>
*D '1 4' 1	' 1 1

^{*}Residential uses are not permitted on the ground floor

BUILDING & LOT USE

See Sections 10.5A30 and 10.440

FAÇADE TYPES

See Figure 10.5A43.10 for **façade** type definitions Except where required **façade** types are indicated on Map 10.5A21C, the below standards apply:

Porch	not permitted
Stoop	permitted
Step	permitted
Shopfront	permitted
Officefront	permitted
Forecourt	not permitted
Recessed-entry	permitted
Dooryard	<u>permitted</u>
<u>Terrace</u>	not permitted
Gallery	<u>permitted</u>
<u>Arcade</u>	<u>permitted</u>

PARKING

See Section 10.5A44.30

COMMUNITY SPACE

See Section 10.5A45

FIGURE 10.5A41.10C DEVELOPMENT STANDARDS CHARACTER DISTRICT 4 (CD4)

This district consists of a medium-to-high density transitional area with a mix of **building** types and residential, retail, and other commercial **uses**. There are shallow or no **front yards** and medium to no **side yards**, with variable private **landscaping**. **Streets** have **sidewalks** and **street** trees or other pedestrian amenities, and define small to medium **blocks**.



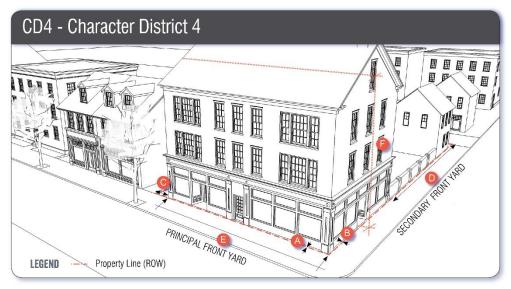








FIGURE 10.5A41.10C DEVELOPMENT STANDARDS CHARACTER DISTRICT 4 (CD4)



BUILDING PLACEMENT – PRINCIPAL BUILDING*

Maximum principal	10 ft
front yard	
Maximum secondary	15 ft
front yard	•
Side yard	NR 6
	Greater of 5 ft from
Minimum rear yard	rear lot line or 10 ft 🕛
	from center line of alley
Front lot line buildout	
On Ceres Street	50% max. (See Map
	10.5A21C)
Everywhere else	50% min.

^{*} Except for items listed under Section 10.5A42.12

BUILDING AND LOT OCCUPATION

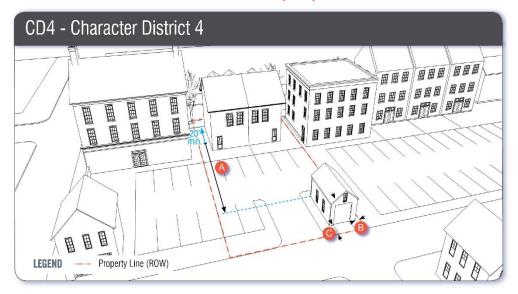
Maximum building block length	200 ft
Maximum façade modulation length	80 ft (see Section 10.5A43.20)
Maximum entrance spacing	50 ft
Maximum building coverage	90%
Maximum building footprint	15,000 sf (or as allowed by Section 10.5A43.40)

Minimum lot area	NR
Minimum lot area per	NR
dwelling unit	NK
Minimum open space	10%
Maximum ground floor	15,000 sf
GFA per use	13,000 SI

BUILDING FORM — PRINCIPAL BUILDING

Building height	See Map 10.5A21.B & Section 10.5A43.30
Maximum finished floor	
surface of ground floor	36"
above sidewalk grade	
Minimum ground story	12 ft
height	12 10
Minimum second story	10 ft
height	101t
Façade glazing:	
Shopfront façade	70% min.
Other façade types	20% min. to 50% max.
Poof type	flat, gable, hip,
Roof type	gambrel, mansard
Roof pitch, if any	
Gable	6:12 min. to 12:12 max
Hip	3:12 min.
Mansard/gambrel	6:12 min. to 30:12 max.

FIGURE 10.5A41.10C **DEVELOPMENT STANDARDS CHARACTER DISTRICT 4 (CD4)**



BUILDING PLACEMENT – OUTBUILDING

Minimum front yard	20 ft behind of a principa	
Minimum side yard	0 ft	В
Minimum rear yard	3 ft	0
BUILDING TYPES		
See Figure 10 5 \(\Delta 1 \) 60 f	or building type	a definitions

William real yard		
BUILDING TYPES		
See Figure 10.5A43.60 for building type definitions		
House	not permitted	
Duplex	not permitted	
Rowhouse	permitted*	
Apartment building	permitted*	
Live/work building	permitted**	
Small commercial	permitted	
building	permitted	
Large commercial	permitted	
building	permitted	
<u>Cottage</u>	not permitted	
Paired House	not permitted	
Gateway Townhouses	not permitted	
Mixed-Use Building	permitted**	
Flex Space Building	<u>permitted</u>	
Community Building	permitted	
*N-4		

^{*}Not permitted in the Downtown Overlay District

BUILDING & LOT USE

See Sections 10.5A30 and 10.440

FACADE TYPES

See Figure 10.5A43.10 for **façade** type definitions Except where required **façade** types are indicated on Map 10.5A21C, the below standards apply:

Porch	not permitted
Stoop	permitted
Step	permitted
Shopfront	permitted
Officefront	permitted
Forecourt	not permitted
Recessed-entry	permitted
Dooryard	<u>permitted</u>
<u>Terrace</u>	not permitted
Gallery	<u>permitted</u>
<u>Arcade</u>	<u>permitted</u>

PARKING

See Section 10.5A44.30

COMMUNITY SPACE

See Section 10.5A45

^{**}Residential uses are not permitted on the ground floor in the Downtown Overlay District

FIGURE 10.5A41.10D DEVELOPMENT STANDARDS CHARACTER DISTRICT 5 (CD5)

This district consists of a high density center with a mix of **building** types and residential, retail and other commercial **uses**. There are no **front yards** or **side yards**, and limited **landscaping** and public parking facilities. **Streets** have **sidewalks** and trees or other pedestrian amenities, and define small to medium **blocks**.



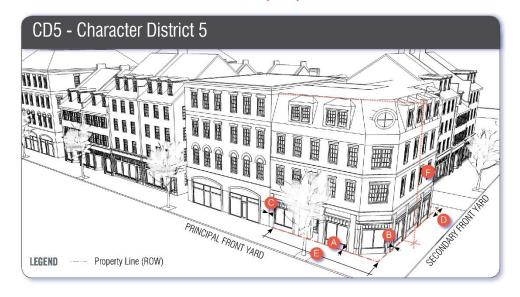








FIGURE 10.5A41.10D DEVELOPMENT STANDARDS CHARACTER DISTRICT 5 (CD5)



BUILDING PLACEMENT – PRINCIPAL BUILDING*

Maximum principal front yard	5 ft (A)
Maximum secondary front yard	5 ft B
Side yard	NR (i)
Minimum rear yard	Greater of 5 ft from rear lot line or 10 ft from center line of alley
Minimum front lot line buildout	80%

^{*} Except for items listed under Section 10.5A42.12

BUILDING AND LOT OCCUPATION

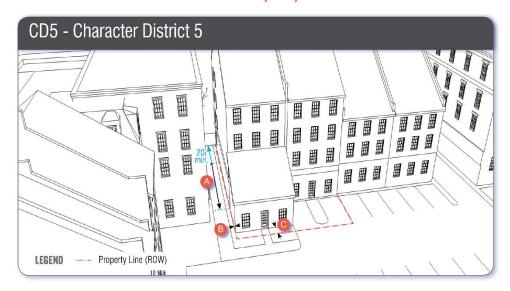
Maximum building	225 ft	A
block length		•
Maximum façade	100 ft (see Section	
modulation length	10.5A43.20)	
Maximum entrance	50 ft	
spacing	30 It	
Maximum building	95%	
coverage	93%	
Maximum building	20,000 sf (or as allowed	ed by
footprint	Section 10.5A43.40)	

Minimum lot area	NR
Minimum lot area per	NR
dwelling unit	NK
Minimum open space	5%
Maximum ground floor	15,000 sf
GFA per use	13,000 81

BUILDING FORM — PRINCIPAL BUILDING

Building height	See Map 10.5A21.B & Section 10.5A43.30
Maximum finished floor	
surface of ground floor	36"
above sidewalk grade	
Minimum ground story	12 ft
height	12 It
Minimum second story	10 ft
height	1011
Façade glazing:	
Shopfront façade	70% min.
Shophont raçade	7070 111111
Other façade types	20% min. to 50% max.
Other façade types	7 0 7 0 1111111
	20% min. to 50% max.
Other façade types	20% min. to 50% max. flat, gable, hip, gambrel,
Other façade types Roof type	20% min. to 50% max. flat, gable, hip, gambrel,
Other façade types Roof type Roof pitch, if any	20% min. to 50% max. flat, gable, hip, gambrel, mansard

FIGURE 10.5A41.10D DEVELOPMENT STANDARDS CHARACTER DISTRICT 5 (CD5)



BUILDING PLACEMENT – OUTBUILDING

Minimum front yard	20 ft behind a façade 🗥
	of a principal building
Minimum side yard	0 ft
Minimum rear yard	3 ft 6

BUILDING TYPES

See Figure 10.5A43.60 for	building type definitions
House	not permitted
Duplex	not permitted
Rowhouse	not permitted
Apartment building	not permitted
Live/work building	permitted*
Small commercial	narmittad
building	permitted
Large commercial	permitted
building	permitted
<u>Cottage</u>	not permitted
Paired House	not permitted
Gateway Townhouses	not permitted
Mixed-Use Building	permitted*
Flex Space Building	<u>permitted</u>
Community Building	<u>permitted</u>

^{*}Residential uses are not permitted on the ground floor in the Downtown Overlay District BUILDING & LOT USE

See Sections 10.5A30 and 10.440

FAÇADE TYPES

See Figure 10.5A43.10 for **façade** type definitions Except where required **façade** types are indicated on Map 10.5A21C, the below standards apply:

•	
Porch	not permitted
Stoop	permitted
Step	permitted
Shopfront	permitted
Officefront	permitted
Forecourt	not permitted
Recessed-entry	permitted
Dooryard	not permitted
Terrace	not permitted
Gallery	permitted
Arcade	permitted

PARKING

See Section 10.5A44.30

COMMUNITY SPACE

See Section 10.5A45

10.5A42 Building Placement

10.5A42.10 Yards

- 10.5A42.11 **Yard**s shall be as required in Figures 10.5A41.10A-D (Development Standards).
- 10.5A42.12 Yards may be increased above the maximum permitted for truncated corners or other subtractive massing techniques, alleys, vehicular accessways, increased sidewalk width or community spaces.

10.5A42.20 Façade Alignment

The façade facing the principal front yard shall be parallel to the front lot line. Where the front lot line is curved, the façade shall be parallel to a straight line connecting the points of intersection of the front lot line and the side lot lines.

10.5A42.30 Outbuildings and Backbuildings

A detached **outbuilding**, or an **outbuilding** attached to a **principal building** with a **backbuilding**, may be built on each **lot** to the rear of the **principal building**, as illustrated generally in Figure 10.5A42.10 (Principal Building/Backbuilding/Outbuilding).

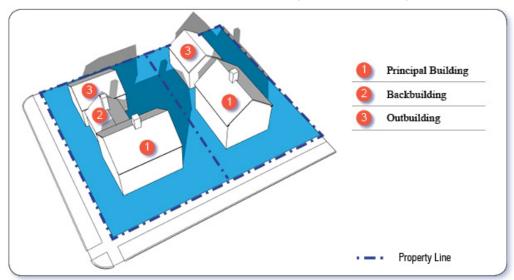


FIGURE 10.5A42.10 PRINCIPAL BUILDING/BACKBUILDING/OUTBUILDING

10.5A42.40 North Mill Pond Public View Corridors

All new **buildings** or structures located within 400' of the North Mill Pond shall be located in such a way as to maintain existing public views with a terminal vista of the North Mill Pond from the intersecting **streets** of Dover Street, Cabot Street, and Langdon Street. Except for existing obstructions, the public view corridor shall be maintained for a minimum width of the existing public right-of-way of the nearest intersecting **street** as listed above.

10.5A43 Building Form and Façades

10.5A43.10 Façade Types

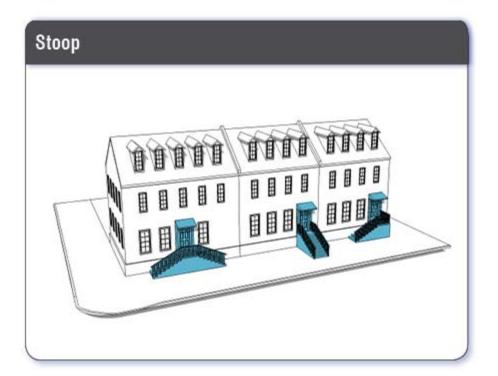
The **façade** facing the **principal front yard** shall conform to Figure 10.5A43.10 (Façade Types) and Figures 10.5A41.10A-D (Development Standards), and to any applicable **façade** type requirements indicated on the **Regulating Plan**. Permitted **building** form and **façade** types may be combined.

FIGURE 10.5A43.10 FAÇADE TYPES



The **façade** is set back from the **front lot line** with an attached porch or stoop permitted to **encroach**. This may be used with or without a fence to maintain **street** spatial definition.

Permitted districts: CD4-L1, CD4-L2, G1, G2

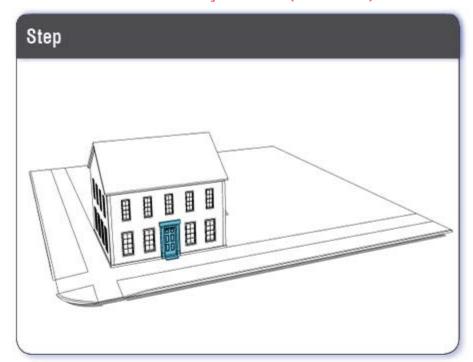


The **façade** is aligned close to the **front lot line** with the **ground floor** elevated from the **sidewalk** for privacy. The entrance has an exterior stair and landing.

This type is recommended for **ground floor** residential **use**.

Permitted districts: CD5, CD4, CD4-W, CD4-L1, CD4-L2, G1, G2

FIGURE 10.5A43.10 FAÇADE TYPES (CONTINUED)

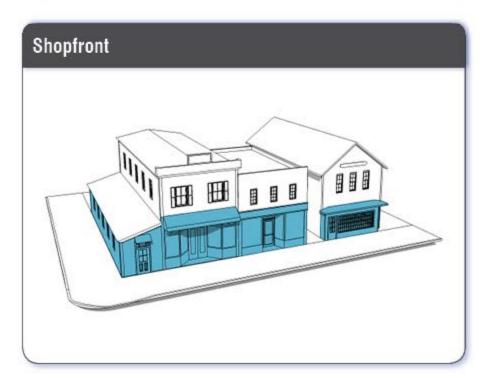


The **façade** is aligned close to the **front lot line** with the **ground floor** elevated from the **sidewalk** for privacy. The entrance has an exterior single step without a landing.

This type is recommended for **ground floor** residential, **office** or retail **use**.

Permitted districts:

CD5, CD4, CD4-W, G1, G2 Only permitted in CD4-L1 & CD4-L2 where indicated on Map 10.5A21C.



The **façade** is aligned close to the **front lot line** with the **building** entrance at **sidewalk** grade and with substantial glazing on the **ground floor**.


This type is conventional for retail, **office** or **restaurant use**.

Permitted districts:

CD5, CD4, CD4-W, CD4-L2, G1, G2
Only permitted in CD4-L1 where

Only permitted in CD4-L1 where indicated on Map 10.5A21C.

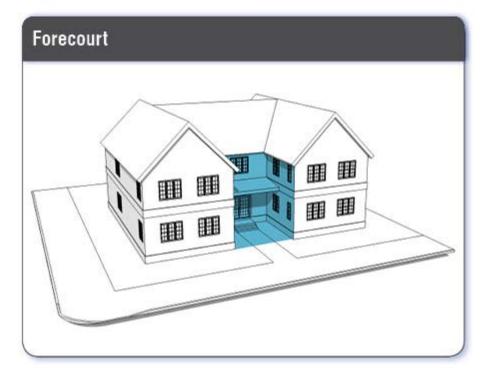
FIGURE 10.5A43.10 FAÇADE TYPES (CONTINUED)



The **façade** is aligned close to the **front lot line** with the building entrance at or elevated above **sidewalk** grade. It may have substantial glazing on the **sidewalk** level.

This type is conventional for **office use**.

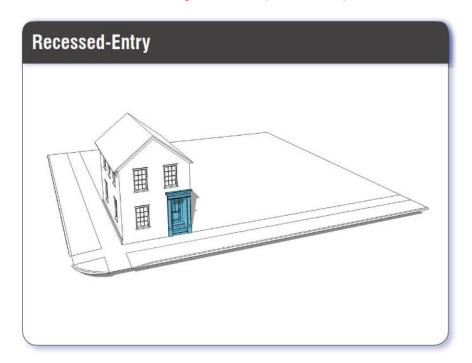
Permitted districts: CD5, CD4, CD4-W, G1, G2 Only permitted in CD4-L1 & CD4-L2 where indicated on Map 10.5A21C.



The two ends of the **façade** are close to the **front lot line** and the central portion is set back.

Permitted districts: CD4-L1, CD4-L2, G1, G2 This **façade** type is not permitted in the Downtown Overlay District.

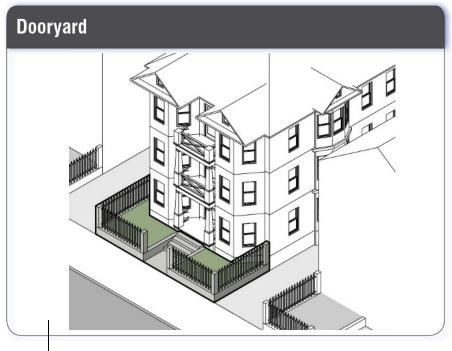
FIGURE 10.5A43.10 FAÇADE TYPES (CONTINUED)



The **façade** is aligned close to the **front lot line** and the primary **building** entrance is recessed within the **façade**.

This type is conventional for residential **use**.

Permitted districts: CD4-L1, CD4-L2, CD4, CD4-W, CD5, G1, G2

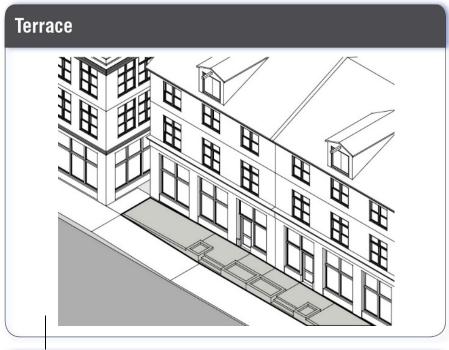


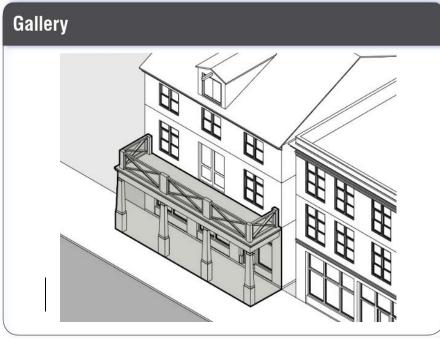
The **building** facade is aligned close to the street line, and the frontage is defined by a low wall, decorative fence or hedge providing a strong spatial definition from the public **sidewalk**. The result is a small semi-private yard containing the principal entrance. The yard may be slightly raised, sunken, or atgrade, and may be planted or landscaped. A paved walkway from the **sidewalk** to the front door is required. This type is commonly associated with ground floor residential use.

Permitted districts: G1, G2, CD4-L1, CD4-L2, CD4-W, CD4.

This **façade** type is not permitted in the Downtown Overlay District.

FIGURE 10.5A43.10 FAÇADE TYPES (CONTINUED)





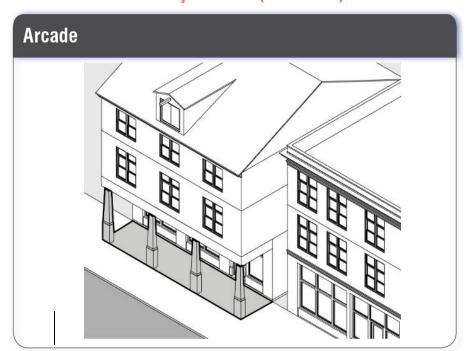
Building facade is at or near the street line with an elevated terrace that may encroach into the front yard or setback providing level or terraced public circulation along the façade. This type can be used to provide atgrade access while accommodating a grade change along a **street** line. Frequent steps up to the terrace are necessary to avoid dead walls and maximize access. This type is required to be used in conjunction with other facade types to define individual or shared entries facing the **street**.

Permitted districts: G1, G2, CD4-W

The **building** facade is set back from the **street** line with an attached one or two **story** cantilevered shed or a lightweight colonnade that is built to the **street** line. This type is intended for **buildings** with **ground floor** commercial, hospitality or retail uses. This facade type is required to be used in conjunction with other types to define individual or shared first floor entries facing the street.

Permitted districts: G1, G2, CD4-W

FIGURE 10.5A43.10 FAÇADE TYPES (CONTINUED)



Only the **ground floor** level of the **building** facade is set back from the **street** line. The **building** facade for the upper floors is at the **street** line and is supported by a colonnade with habitable space above. This façade type is intended for **buildings** with **ground floor** commercial, hospitality or retail uses. This type is required to be used in conjunction with other facade types to define individual or shared first floor entries facing the street.

Permitted districts: G1, G2, CD4-W, CD4, CD5

10.5A43.20 Façade Modulation

10.5A43.21 Except as listed in 10.5A43.22, a **façade** shall be modulated by major breaks in the **façade** plane and/or changes in exterior materials or rooflines. No individual section of a **façade** shall be longer than the maximum **façade** modulation length listed in Figures 10.5A41.10A-D (Development Standards).

10.5A43.22 In the Historic District, **Façade**s that have a high degree of fenestration, traditional masonry detailing, and traditional window styling (including windows recessed in the openings and with multiple panes) shall be exempt from the **façade** modulation requirements listed in Figures 10.5A41.10A-D (Development Standards).

10.5A43.30 Building and Story Heights

10.5A43.31 Specific height requirement areas are designated on Map 10.5A21B. The maximum **building height** in each height requirement area shall be as follows:

Height Requirement Area	Minimum Height in Stories	Maximum Height in Stories	Maximum Height in Feet
1 story	1	1	20
1 story (short 2 nd)	<u>1</u>	$1 + \text{short } 2^{\text{nd}}$	<u>205</u>
2 stories	2	2	35
2 stories (short 3 rd)	2	$2 + short 3^{rd}$	35
2-3 stories	2	3	40
2-3 stories (short 4 th)	2	$3 + short 4^{th}$	45
2-4 stories	2	4	50
2-4 stories (short 5 th)	2	$4 + \text{short } 5^{\text{th}}$	60
2-5 stories	2	5	60

- 10.5A43.32 A **roof appurtenance** may exceed the maximum allowed **building height** as specified on Map 10.5A21B (Building Height Standards) by 10
 feet, subject to the following:
 - (a) All **roof appurtenances** and other features that exceed the allowed **building height** for the zoning district shall not exceed 33 percent of the total roof area of the **structure** and, except for elevators and stair towers, shall be set back at least 10 feet from any edge of the roof.
 - (b) Solar energy panels shall not be subject to the 33 percent limitation provided that they are not visible from a point 20 feet above the edge of the **street** right-of-way on the opposite side of the **street**.
 - (c) The area of **roof appurtenance**s that comply with this section shall not be considered as part of the **building**'s **gross floor area** calculations.
- 10.5A43.33 A **development** that is not located in an incentive overlay district and that contains at least one acre of **lot area** shall be allowed an additional **story**

in height (up to 10 feet) if at least 20% of the property is assigned and improved as a **community space**. Such **community space** shall count toward the required **open space** listed in Figures 10.5A41.10A-D (Development Standards). The size, location and type of the **community space** shall be based on the size and location of the **development**, and the proposed and **adjacent uses**.

10.5A43.40 Maximum Building Footprint

- 10.5A43.41 No **building** or **structure** footprint shall exceed the applicable maximum **building footprint** listed in Figures 10.5A41.10A-D (Development Standards) except as provided in Sections 10.5A43.42-44 below.
- 10.5A43.42 In the CD5 district, a detached **liner building** may have a **building footprint** of up to 30,000 sq. ft. if it meets all other **development** standards and is integrated into a **parking structure** through the provision of **community space** or shared access.
- 10.5A43.43 For a **building** that contains **ground floor** parking, a **parking garage** or **underground parking levels**, and is not subject to Section 10.5A43.42, the Planning Board may grant a conditional use permit to allow a **building footprint** of up to 30,000 sq. ft. in the CD4 or CD4-W districts, and up to 40,000 sq. ft. in the CD5 district, if all of the following criteria are met:
 - (a) No **story** above the **ground floor** parking shall be greater than 20,000 sq. ft. in the CD4 or CD4-W districts or 30,000 sq. ft. in the CD5 district.
 - (b) All **ground floor** parking areas shall be separated from any public or private **street** by a **liner building**.
 - (c) At least 50% of **the gross floor area** of the **ground floor** shall be dedicated to parking.
 - (d) At least 30% of the property shall be assigned and improved as **community space**. Such **community space** shall count toward the required **open space** listed under Figures 10.5A41.10A-D (Development Standards) and **community space** required under Section 10.5A46.20. The size, location and type of the **community space** shall be determined by the Planning Board based on the size and location of the **development**, and the proposed and **adjacent uses**.
 - (e) The **development** shall comply with all applicable standards of the ordinance and the City's land use regulations.
- 10.5A43.44 The **building footprint** of a **parking structure** shall be no greater than 40,000 sq. ft., and the **façade** length shall be no greater than 300 feet.

10.5A43.50 Streetscreens

Any streetscreen in a front yard shall be built on the same plane as the façade of the principal building and shall be between 3.5 and 4.0 feet in height.

10.5A43.60 Building Types

Buildings in each Character district shall be of one or more of the **building** types specified for such Character district in Figure 10.5A43.60 (Building Types).

FIGURE 10.5A43.60 BUILDING TYPES

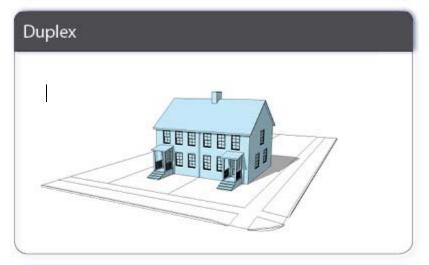


A residential **building** that has the appearance of a **single-family dwelling**, with **yard**s on all sides.

Permitted districts:

CD4-L1, CD4-L2

This **building** type is not permitted in the Downtown Overlay District.



A residential **building** with two vertically-separated units with separate entrances. The **building** may have **yards/setbacks** on all sides, or it may be divided along the party wall by a **lot line** where permitted by the standards of the Character district.

Permitted districts:

CD4-L1, CD4-L2

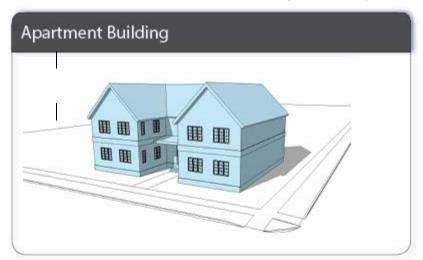
This **building** type is not permitted in the Downtown Overlay District.



A **building** that may occupy the full width of the **lot** and shares a party wall with one or more **building**s of the same type, with a minimal **front yard yard/setback** along the front of the lot or development site.

Permitted districts:

CD4, CD4-W, CD4-L1, CD4-L2 This **building** type is not permitted in the Downtown Overlay District.

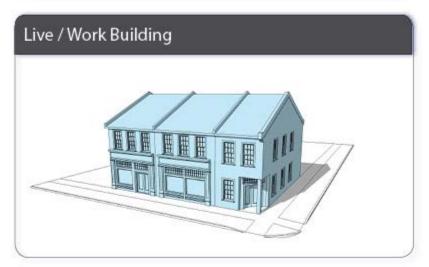


A building designed for residential use that has the appearance of a multifamily dwelling, with yards/setbacks on all sides.

Permitted districts:

CD4, CD4-W, CD4-L1, CD4-L2, G1, G2

This **building** type is not permitted in the Downtown Overlay District.

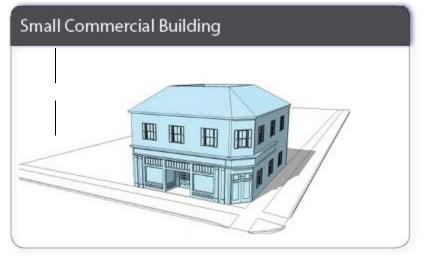


A **building** designed to accommodate a **ground floor** commercial **use** and a residential **use** above or beside.

Permitted districts:

CD5, CD4, CD4-W, CD4-L1, CD4-L2, G1, G2

Residential **use**s are not permitted on the **ground floor** in the Downtown Overlay District.

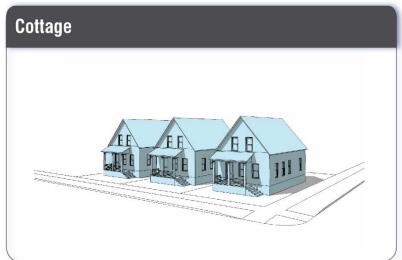


A building designed for non-residential use with a shopfront or officefront façade type and minimal or no yard/setback along the front of the lot or development site front yard, and that is no more than 3 stories in height.



A building with a shopfront or officefront façade type and minimal or no yard/setback along the front of the lot or development sitefront yard, and that is 4 or more stories in height.

Permitted districts: CD5, CD4, CD4-W, G1, G2



A small detached **single family dwelling** with narrow massing.

Permitted districts: G1, G2

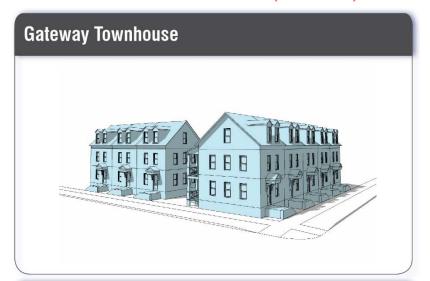


A residential building designed for residential usetype with narrow massing and horizontally attached or semi-attached dwelling units generally perpendicular to the front of the lot or development site front lot line. These buildings contain up to 3 dwelling units and are often designed to resemble large farmhouses with attached carriage houses.

Permitted districts: G1, G2, CD4-L1,

CD4-L2

This **building** type is not permitted in the Downtown Overlay District.



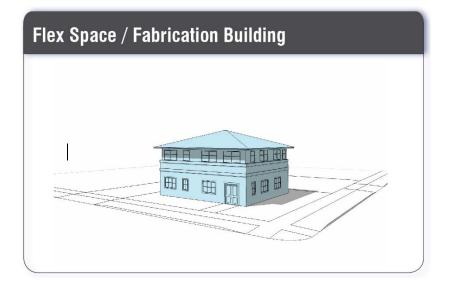
These small footprint attached **single family** residential **building**s have narrow massing and may be located on individual or common **lots**. Each unit is separated horizontally by a common wall and groups of buildings may be separated by a common driveway or **community space**.

Permitted districts: G1, G2



A variable footprint **building type** that typically accommodates a variety of **ground floor** commercial uses and upper residential and office uses at the scale that compliments the historic character of the neighborhood.

Permitted districts: G1, G2, <u>CD4</u>, CD4-W, CD5



A **building** located and designed to accommodate a small footprint for fabrication and light industrial uses. Flex buildings are also used to provide affordable space to small and creative business enterprises.

Permitted districts: G1, G2, CD-4W



A building located and designed to accommodate public or civic uses such as a neighborhood center and similar public gathering facilities and spaces. Community Buildings may be privately owned and operated as an accessory building and amenity for a residential and mixed use developments.

Permitted districts: G1, G2All Districts

10.5A44 Off-Street Parking and Loading Requirements

10.5A44.10 General

- 10.5A44.11 Except as otherwise provided in this Section, all **buildings**, **structures** and **uses** in the Character districts and Civic districts shall comply with the **off-street parking** requirements set forth in Section 10.1110.
- 10.5A44.12 **Buildings**, **structures** and **uses** in the Character districts and Civic districts that are also within the Downtown Overlay District shall comply with the additional standards in Section 10.643.

10.5A44.20 Number of Required Spaces

- 10.5A44.21 **Use**s in the Character districts and Civic districts that are not located in the Downtown Overlay District shall provide **off-street parking** in accordance with Section 10.1112.
- 10.5A44.22 **Uses** in the Character districts and Civic districts that are included in the Downtown Overlay District shall comply with the **off-street parking** requirements for the Downtown Overlay District in accordance with Section 10.1115.
- 10.5A44.23 Subject to approval by the Planning Board, any portion of the required **off-street parking** spaces may be dedicated to public use.

10.5A44.30 Parking, Loading, and Driveway Locations and Standards

- 10.5A44.31 All off-street parking spaces shall be located at least 20 feet behind any façade of a principal building, except when in an underground parking level. This restriction shall not apply to off-street parking for a single-family or two-family dwelling.
- 10.5A44.32 Parking lots and loading areas shall be screened from the street by a building or streetscreen except for any driveway.
- 10.5A44.33 **Driveway**s at the **street** and within a required **front yard** shall be no wider than 24 feet.
- 10.5A44.34 All parking lots, garages, and parking structures shall include a pedestrian exit directly to a front lot line.
- 10.5A44.35 The above-ground portion of a **parking structure** or **garage** shall have a **liner building** at least the height of the **ground floor** along the entire width of any **front yard** except for **driveway**s and pedestrian entrances.
- 10.5A44.36 A **parking lot** containing more than 75 parking spaces shall have least one internal pedestrian walkway at least 8 feet wide that is paved differently from the parking spaces with respect to texture, material, style, and/or color.

10.5A44.40 Parking Lot Landscaping

Parking lots that contain 10 or more spaces shall conform to the following:

10.5A44.41 Landscape islands:

- (a) **Parking lot**s shall contain one landscaped island for every 10 parking spaces.
- (b) A **parking lot** with more than one landscaped island shall have such islands distributed throughout the **parking lot**.
- (c) Each landscaped island shall be a minimum of 325 square feet.

10.5A44.42 Trees:

- (a) **Parking lot**s shall contain at least one tree for every 7 parking spaces.
- (b) No parking space shall be more than 75 feet from a tree within the **lot**, as measured from the center of the tree to the nearest line demarcating the space.
- (c) All trees shall be separated from paved surfaces by at least 3 feet.
- 10.5A44.43 All **landscaping** required pursuant to this Section 10.5A44.40 shall be located and designed in a manner to protect the vegetation from vehicular damage.

10.5A44.50 Loading Docks, Storage and Service Areas

Loading docks, storage and service areas shall not be permitted between the **principal** building and any **front lot line**.

10.5A45 Community Spaces

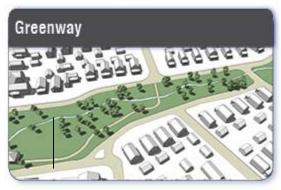
- 10.5A45.10 Figure 10.5A45.10 (Community Spaces) describes the types of **community spaces** that may be provided as part of a **development** in accordance with Sections 10.5A42, 10.5A43 or 10.5A46.10.
- 10.5A45.20 A **community space** that is provided on site and otherwise qualifies as **open space** shall count towards the **open space** requirement for the **development**.

FIGURE 10.5A45.10 COMMUNITY SPACES



An area of natural, semi-natural, or planted space set aside for human enjoyment and recreation or for the protection of wildlife or natural habitats. A **park** may consist of grassy areas, trees and other natural or planted landscape features, and may also contain walking **path**s and trails, monuments, fountains, playground equipment, benches, picnic tables and similar amenities.

Permitted Districts: All Districts



A linear **community space** that may follow natural corridors providing unstructured and limited amounts of structured recreation. A **greenway** may be spatially defined by **landscaping** rather than buildings. Its landscape shall consist of **path**s and trails, waterbodies, and trees, naturalistically disposed.

Permitted Districts: All Districts



A paved/brick pedestrian connector between buildings. **Pedestrian alley**s provide shortcuts through long blocks and connect **community spaces** and parking areas with **streets**. **Pedestrian alleys** may be covered by a roof and/or lined by **shopfronts**. The minimum width shall be 15 feet.

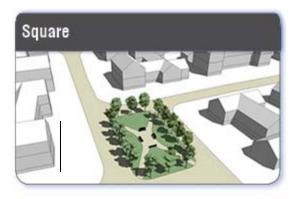
Permitted Districts: All Districts



A wide pedestrian **sidewalk** (a minimum of 10' in width unless otherwise defined by the Ordinance) located between the building façade and the public right of way. Wide pedestrian **sidewalk**s provide space between the **façade** and the curbline for comfortable pedestrian movement, **street** trees and **street** furniture.

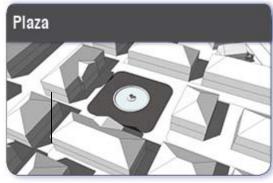
Permitted Districts: All Districts

FIGURE 10.5A45.10 COMMUNITY SPACES (CONTINUED)



A **community space** available for unstructured recreation and community purposes. A **square** is spatially defined by buildings. Its landscape shall consist of **paths**, ground cover and trees, formally disposed. **Squares** shall be located at the intersection of important **streets**. The minimum size shall be 1/8 acre.

Permitted Districts: All Districts



A **community space** available for community purposes and commercial activities. A **plaza** should be spatially defined by buildings. Its landscape should consist primarily of pavement. Trees are optional. Plazas should be located at the intersection of important **streets**. The minimum size shall be 1/8 acre.

Permitted Districts: All Districts



A **community space** available for informal activities in close proximity to neighborhood residences. A **pocket park** is spatially defined by buildings. Its landscape shall consist of **path**s, lawns and trees, formally disposed. The minimum size shall be 500 sq. ft.

Permitted Districts: All Districts



A **community space** designed and equipped for the recreation of children. A **playground** should be fenced and may include an open shelter. Playgrounds shall be interspersed within residential areas and may be placed within a block. **Playground**s may be included within **parks** and greens. The minimum size shall be 500 sq. ft.

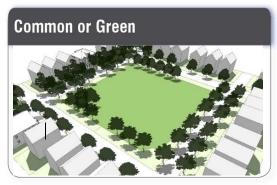
Permitted Districts: All Districts

FIGURE 10.5A45.10 COMMUNITY SPACES (CONTINUED)



A publicly accessible **open space** designed and equipped for active recreation and organized sports. Playing fields and courts may include grass, artificial turf, clay, dirt, stone dust, concrete, asphalt, ice or other pervious or impervious materials to support various sporting events.

Permitted districts: G1, G2 All Districts



A space for active and passive recreation and gathering purposes. A common or green is a free-standing site with thoroughfares on all sides and landscape consisting of naturally disposed lawns, paths, and trees.

Permitted districts: G1, G2All Districts



A space designed as individual garden plots available to residents for urban agriculture purposes, including storage facilities for necessary equipment. Community gardens may be freestanding or incorporated as a subordinate feature of a community park, neighborhood park, or pocket park.

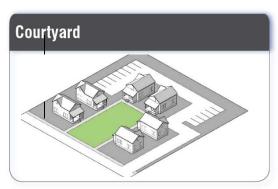
Permitted districts: G1, G2 All Districts



An Ooutdoor dining cafes community space are is permitted as an ancillary activity of any restaurant, pub, or other food and drink establishment where the principal use is otherwise allowed in the district. The operator of the outdoor dining cafe may be granted permission from the City for locations on the public sidewalk. The area must provide deeded public access to qualify as Community Space in the Character Districts.

Permitted districts: G1, G2, CD4-L2, CD4, CD4-W, CD-5.

FIGURE 10.5A45.10 COMMUNITY SPACES (CONTINUED)



A courtyard or court is an enclosed <u>and landscaped park</u> area, often surrounded by a **building** or complex that is open to the sky.

Permitted districts: G1, G2All Districts

10.5A46 Incentive Overlay Districts

The Incentive Overlay Districts are designated on Map 10.5A21B. In such areas, certain specified **development** standards may be modified as set forth in Section 10.5A46.10 below, if the **development** provides **community space** or **workforce housing** in accordance with Section 10.5A46.20, as applicable:

10.5A46.10 Incentives to Development Standards

DEVELOPMENT	INCENTIVES		
STANDARDS	North End Incentive	West End Incentive	
	Overlay District	Overlay District	
Maximum building coverage	No Change	80%	
Maximum building footprint	30,000 sf	$30,000 \text{ sf}^{\underline{1}}$	
Maximum building block	No Change	No Change ²	
<u>length</u>	<u>110 Change</u>	<u> </u>	
Minimum lot area	No Change	2,000 sf	
Minimum lot area	No Changa	No minimum	
per dwelling unit	No Change	NO IIIIIIIIIIIII	
Maximum building height	Plus 1 story	Plus 1 story	
	up to 10 ft ¹³	up to $10 \text{ ft}^{\frac{3}{4},\frac{1}{2}}$	
Minimum ground story	No Change	O foot	
<u>height</u>	No Change	9 feet	
Ground story parking	Permitted with a	Permitted with a liner	
	<u>liner building</u> ⁵	<u>building</u> ⁵	
Minimum off-street parking	Residential:	Residential:	
	1 space per	1 space per dwelling unit	
	dwelling unit	0.5 space per micro-unit	
	0.5 space per micro-	Non-residential:	
	unit	25% reduction from	
		underlying standard	

¹ Except for CD4-L2 where the maximum **building footprint** shall be 3,500 SF.

² Except for CD4-L2 where the maximum **building block length** shall be 100 feet.

⁴³ In order to receive the **building height** incentive, the **sidewalk** width in front of any **façade** shall be at least 10 feet plus two feet for each story of **building height** above three stories. Any property area needed to comply with this requirement shall count as

open space as <u>listed required</u> in Figures 10.5A41.10A-D (Development Standards) <u>and</u> as **community space**; even if less than 15 feet in width.

For parcels over 80,000 sq. ft. in area that are located south of Islington Street, up to two stories or 20 feet may be added to the maximum **building height** provided both requirements listed under Section 10.5A46.22 (1) and (2) are met.

⁵ If ground floor parking is proposed in the CD4-W, at least 50% of the **ground story** facing a public **street** shall include a **liner building** designed as a **shopfront** shopfront for commercial space.

10.5A46.20 Requirements to Receive Incentives to the Development Standards

- 10.5A46.21 For a lot located adjacent to, or within 100 feet of, North Mill Pond, Hodgson Brook or the Piscataqua River, the development shall include aprovide community space consisting of equal to 20% of the lot area that includes a continuous public greenway at least 20 feet in width with a multi-use path and that is parallel and located within 50 feet of the waterfront for the entire length of the roar or side lot line. Trail connections to abutting street(s) and sidewalks shall be provided and there shall be no buildings between the waterfront and the greenway unless otherwise approved by the Planning Board. The greenway shall include legal and physical access to abutting lots or public ways. When access is not available due to current conditions on an abutting lot, provisions shall be made for future access in a location determined by the Planning Board.
- 10.5A46.22 For a **lot** that is more than 100 feet from North Mill Pond, Hodgson Brook or the Piscataqua River, the **development** shall include either a **community space** or **workforce housing** as specified below:
 - (1) **Community space** option All of the following criteria shall be met:
 - (a) The **community space** shall be a **community space** type that is permitted within the applicable Character district.
 - (b) The **community space** shall constitute at least 20% of the gross area of the **lot** and shall not have any dimension less than 15 feet.
 - (c) The **community space** shall adjoin the public **sidewalk** and shall be open on one or more sides to the **sidewalk**.
 - (d) The **community space** shall include trees and other **landscaping** to provide shade and reduce noise, and pedestrian amenities such as overlooks, benches, lighting and other **street** furniture.
 - (e) The **community space** shall be located on or **adjacent** to the same **lot** as the **development**, except as provided in (f) below.
 - (f) The Planning Board may grant a conditional use permit to allow a proposed **community space** to be located on a different **lot**

than the **development** if it finds that all of the following criteria will be met:

- (i) An appropriate **community space** cannot feasibly be provided on the same **lot** as the **development**.
- (ii) The proposed **community space** is within the same Incentive Overlay District as the **development**.
- (iii) The proposed **community space** is suited to the scale, density, **use**s and character of the surrounding properties.
- (2) **Workforce housing** option One or more of the following criteria shall be met:
 - (a) At least 30% of the dwelling units within a building, but no less than three units, shall be workforce housing units for sale (affordable to a household with an income of no more than 100 percent of the area median income for a 4-person household). Such units shall be at least the average gross floor area of the proposed units in the building or 1,000 sq. ft., whichever is greater. The workforce housing units shall be distributed throughout the building wherever dwelling units are located; or
 - (b) At least 10% of the dwelling units within a building, or at least two units, shall be workforce housing units for rent (affordable to a household with an income of no more than 60 percent of the area median income for a 3-person household). Such units shall be at least the average gross floor area of the proposed units in the building or 800 sq. ft., whichever is greater. The workforce housing units shall be distributed throughout the building wherever dwelling units are located.
- 10.5A46.23 When a proposed **development** in an Incentive Overlay District includes **community space** in excess of the amount required to support a proposed incentive under Section 10.5A43.43 or Sections 10.5A46.10 through 10.5A46.22, the Planning Board may grant a conditional use permit to allow the excess **community space** to be credited to the developer or its assigns for use in another **development** in the same Incentive Overlay District.
 - (1) The conditional use permit shall specify the total amount of **community space** provided, the portion of such **community space** to be credited toward incentives in the proposed **development**, and the amount of excess **community space** that may be credited toward a future project in accordance with the standards set forth in Section 10.5A43.43 or Sections 10.5A46.10 through 10.5A46.22.
 - (2) The conditional use permit may allow for conveyance to the City of unimproved land in lieu of **community space** that conforms to the types shown in Figure 10.5A45.10, subject to the following:
 - (a) The application for a conditional use permit to credit unimproved land in lieu of **community space** shall include a

- complete site plan and design for the proposed **community space**.
- (b) In order for a future **development** to receive incentive credit for the excess unimproved land, the future developer will be required to improve the land to be a conforming **community space** as determined by the Planning Board at the time of site plan approval, except as provided in (c) below.
- (c) At any time after receiving title to such unimproved land, the City may, at its option, improve such land to be a conforming **community space**. If the City exercises this option, in order for a future **development** to receive the incentive credit, the future developer shall pay to the City an amount representing the cost to the City of carrying out the improvements that were required to improve the land to be a conforming **community space**.
- (3) The terms of the conditional use permit shall be documented in a Prospective Development Incentive Agreement (PDIA) to be entered into between the developer and the Planning Department. The maximum term of a PDIA shall not exceed fifteen (15) years, following which the rights to any unused incentive shall become null and void.
- (4) The only effect of a conditional use permit and PDIA under this section shall be to increase the allowable **building footprint** or **building height**, or to reduce the required **off-street parking**, in accordance with Section 10.5A43.43 or Sections 10.5A46.10 through 10.5A46.22.
- (5) The granting of a conditional use permit and the execution of a PDIA under this Section 10.5A46.23 shall not be deemed to supersede or waive any of the other provisions of this Article 5A or other applicable provisions of this Ordinance, nor shall such approval be considered to represent the granting of land use approval for any future development.
- (6) Future use of the excess **community space** to support a future project shall require the granting of a conditional use permit by the Planning Board, whether or not the **community space** is on the same parcel as the future project.

Section 10.5A50 Civic Districts

10.5A51 Purpose

10.5A51.10 Civic districts are designated to preserve existing **building**s and **uses** which are open to the general public and owned and operated by a not-for-profit organization or entity other than the City of Portsmouth.

10.5A52 Standards 10.5A52.10 Permitted uses in the Civic district are uses open to the general public and dedicated to arts, culture, education, religion, recreation, government, transit, gardening, horticulture, public gathering, assembly or meeting. 10.5A52.20 Structures may be converted to other civic uses permitted under 10.5A52.10. 10.5A52.30 When specified in the Site Plan Review Regulations, Site Plan approval is required for changes made to existing structures or the lot. 10.5A52.40 New structures, alterations and expansions of existing structures in the Civic district are exempt from the requirements of 10.5A42 and 10.5A43 provided that all uses remain civic. 10.5A52.50 Structures in the Civic district that are proposed for and/or converted to

Section 10.5A60 Definitions

This Section provides definitions for certain terms in Article 5A and Article 5B that are not otherwise defined in Article 5A, Article 5B, or Article 15:

amendment as set forth in Section 10.5A22.

Backbuilding

A single-story structure connecting a principal building to an outbuilding. See Figure 10.5A42.10 (Principal Building/Backbuilding/Outbuilding).

non-civic uses permitted under 10.5A30 shall require Regulating Plan

Block

The aggregate of private **lot**s, service streets/rear alleys and rear lanes, circumscribed by **streets**, **paths** or **pedestrian alleys**.

Building Stepback

The step-like recession in the profile of a **building** from the **street** right-of-way line to control the enclosure of the **street** and allow light to reach the **public realm**. Where **height** limitation requires, buildings must be **setback** or stepbacked from the **street** right-of-way line a specified distance for every added **height** interval.

Community space

As applicable to Article 5B, an area that is privately-owned and oriented and accessible to the public, or as applicable to Article 5A, an area dedicated for public **use** with permanent deeded access to the City of Portsmouth. Such areas must conform to the types shown in Figure 10.5A45.10.

Development Site

Any **lot** or group of **contiguous lot**s owned or controlled by the same person or entity, assembled for the purpose of a single **development**.

Development Site Area

The cumulative area of all **contiguous lot**s that the site is composed of. Site area does not include existing or proposed right-of-way, whether dedicated or not dedicated to public uentse.

Entrance spacing

The distance between any two publicly accessible pedestrian entrances to a **building** along a **façade**.

Façade

The side of a building facing a front yard.

Façade glazing

The portion of a **façade** that consists of transparent windows and doors.

Front lot line buildout

The portion of the width of the required **front yard** or front building setback that is occupied by a **building**.

Liner building

A building that is at least 20 feet deep measured from the façade and is specifically designed to mask a parking lot or a parking structure from the street. A liner building may be separated from a parking structure by community space if directly integrated with subsurface parking or vehicular access to a parking structure.

Outbuilding

A building, usually located toward the rear of the same lot as a principal building, and sometimes connected to the principal building by a backbuilding. See Figure 10.5A42.10 (Principal Building/Backbuilding/Outbuilding).

Path

A pedestrian way traversing a **park**, **square** or other **open space**, or otherwise separated from **street**s by landscaped areas, and ideally connecting directly with the urban **sidewalk** network.

Public Realm

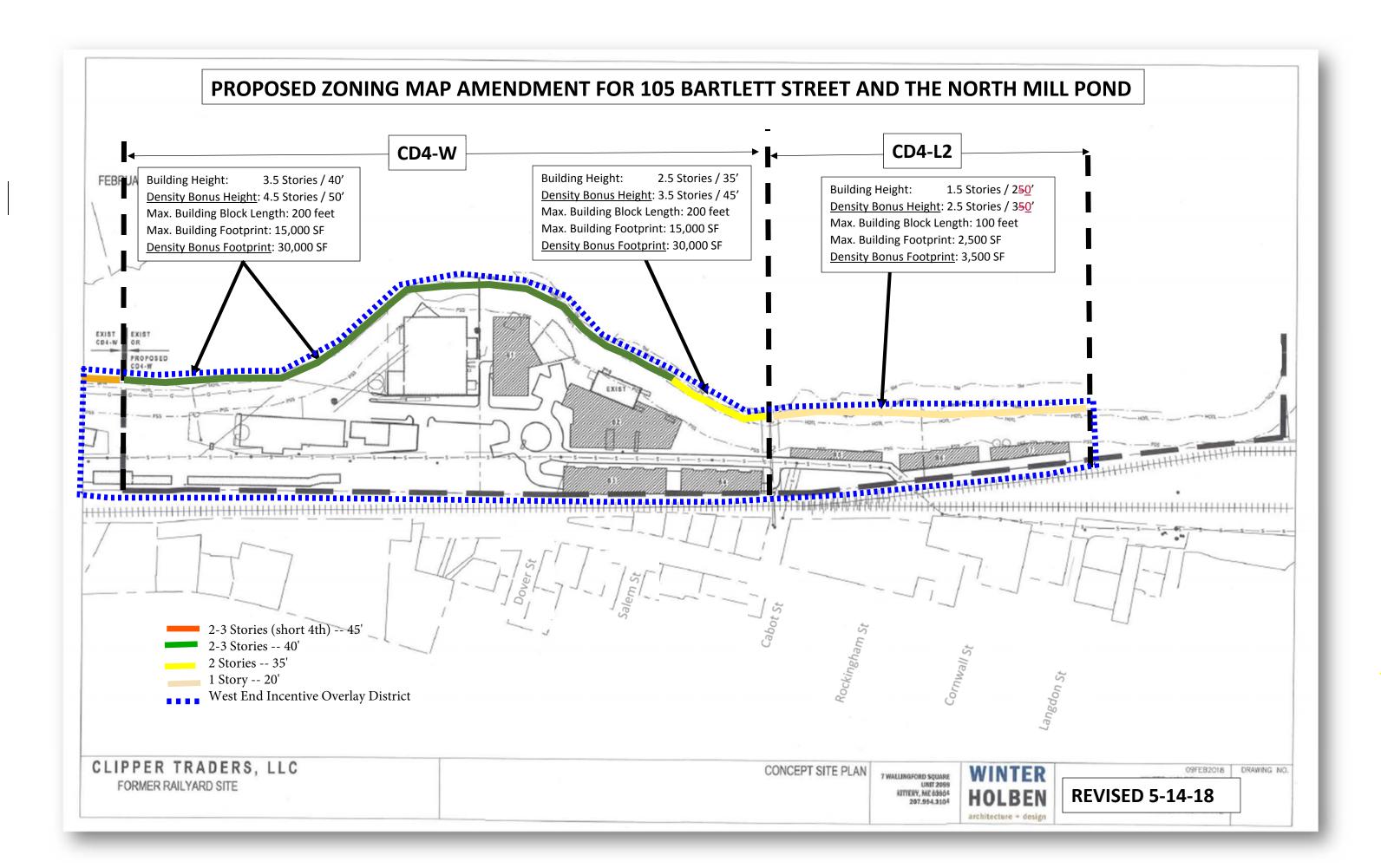
Includes exterior **open space**s and linkages that are physically and/or visually accessible to the general public, during all business hours, or the majority of the day for residential buildings, regardless of ownership.

Regulating Plan

The zoning map or set of maps that shows the Character districts, Municipal districts, Civic districts and any additional requirements of areas subject to, or potentially subject to, regulation by Article 5A.

Streetscreen

A freestanding wall or fence built on the same plane as a **façade** to mask a **parking lot**, **structure** or **use** from the **street**, provide privacy to a **side yard**, and/or strengthen the spatial definition of the **public realm**.



Article 15 Definitions

Section 10.1510 Rules of Construction

Terms With Specialized Applications Section 10.1520

Section 10.1530 Terms of General Applicability

Section 10.1510 Rules of Construction

10.1511 Unless otherwise expressly stated, the following words and terms shall have the meanings shown in this Article.

10.1512 When a term is defined both in this Article 15 and in another Article of this Ordinance, the definition in the other Article shall supersede the definition in Article 15. Examples include the definitions relating to Sexually-Oriented Businesses and Telecommunications Facilities in Article 5, and to the Flood Plain District and Airport Approach Overlay District in Article 6.

10.1513 Where terms are not defined in this Ordinance and are defined in the Building Code, such terms shall have the meanings ascribed to them therein.

10.1514 Where terms are not defined in this Ordinance or in the **Building Code**, such terms shall have ordinarily accepted meanings such as the context implies.

Section 10.1520 Terms With Specialized Applications

10.1521 Terms that are used primarily in Section 10.620, Flood Plain District, are defined in Section 10.622, including:

> 100-year flood Flood proofing Base flood **Floodway**

Highest adjacent grade **Base flood elevation (BFE)**

Basement Lowest floor

Breakaway wall Manufactured home **Building** * Mean sea level **Development New construction FEMA** Regulatory floodway Special flood hazard area **FIRM** Start of construction Flood insurance rate map

Structure *

Flood insurance study

Flood or flooding Substantial damage

Substantial improvement * Flood plain Water surface elevation Flood-prone area

^{*} These terms are defined differently for Section 10.622 than for other sections of this Ordinance.

Building

Any **structure** having a roof supported by columns or walls and intended for the shelter, housing or enclosure of **persons**, animals or chattel. Each portion of a **building** separated either horizontally or vertically from other portions by a fire wall shall be considered as a separate **structure**. (See also: **structure**.)

Building block length

Measured along a **street**-or, public way, or public greenway, the **building block length** shall be the total length of a continuous **building** façade regardless of fire separation, common walls, or property lines. Individual **building** blocks shall be separated by **open space** or **community space** areas of at least 15 feet in width.

Building Code

The International Building Code and/or the International Residential Code, as applicable to the particular structure type.

International Building Code (IBC)

The **International Building Code**, published by the International Code Council, Inc., as adopted with amendments, additions and deletions as Chapter 12, Part I, of the Ordinances of the City of Portsmouth, and as amended from time to time by the City.

International Residential Code (IRC)

The **International Residential Code**, published by the International Code Council, Inc., as adopted with amendments, additions and deletions as Chapter 12, Part II, of the Ordinances of the City of Portsmouth, and as amended from time to time by the City.

Building coverage

The aggregate horizontal area or percentage (depending on context) of a **lot** or **development site** covered by all **buildings** and **structures** on the **lot**, excluding

- (a) gutters, **cornice**s and eaves projecting not more than 30 inches from a vertical wall, and
- (b) **structure**s less than 18 inches above ground level (such as decks and patios);
- (c) balconies, bay windows or awnings projecting not more than 2 feet from a vertical wall, not exceeding 4 feet in width, and cumulatively not exceeding 50% of the width of the **building** face;
- (d) fences: and
- (e) mechanical system (i.e. HVAC, power generator, etc.) that is less than 36 inches above the ground level with a mounting pad not exceeding 10 square feet.

Building footprint

The total area at or above 18 inches in elevation as measured from the outside walls at the **grade plane** of a detached **building**, or of two or more **building**s separated only by fire walls, common walls or property lines.