

Welcome and Introduction of Project Team

City Planning and Public Works Staff



City of Portsmouth

Juliet Walker

Planning Director and Project Manager

David Moore

Assistant City Manager and Director of Community Development

Eric Eby

Parking and Transportation Engineer

Dave Desfosses

Public Works Project Manager

Deputy Fire Chief James Heinz

Fire Department



Design Team

SEBAGO TECHNICS - Traffic and Roadway Engineers

Stephen S. Sawyer, Jr.

Consultant Project Manager

Bradley Lyon

Project Transportation Engineer



Steven G. Cecil

Lead Designer

Howard Snyder

Landscape Architect



HARRIMAN

ALTA PLANNING + DESIGN - Bicycle and Pedestrian

Phil Goff

ALTUS ENGINEERING - Utility and Permitting **Eric Weinrieb**



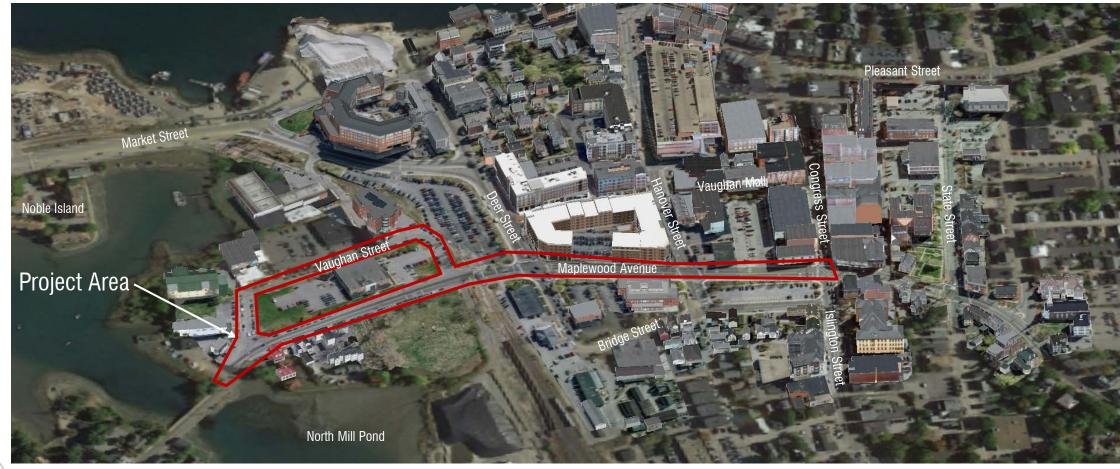
Agenda

- Introduction and Project Overview
- Findings of Initial Public Meeting
- Transportation
 - Alternative Roadway Alignments
- Streetscape Design
 - Character Themes
 - Design Alternatives
- Breakout Groups Discussion and Feedback
- Project Schedule and Next Steps





Project Area







Project Area and Context








Other Municipal Transportation Initiatives

- Portsmouth Bicycle and Pedestrian Plan, 2014
- Complete Streets Design Guidelines, 2017
- Vaughan, Worth, Bridge Strategic Planning Study, 2017





Vaughan-Worth-Bridge Strategic Planning Study



Exercise #1 - Value of Maplewood Avenue

Ways participants saw value in improving Maplewood Avenue:

- Gateway and first impression Pride of the City
- Extension of Downtown
- Smart growth
- Relationship with Mill Pond and historic cemetery
- Area's industrial past
- Quality of life







Exercise #1 - Priorities for Maplewood Avenue

Participants stated the need for:

- Safety for all modes of transportation
- Connectivity
 - Waterfront
 - Current urban fabric
 - Future developments
- Coherent thinking
 - Pleasurable environment
 - Accommodates increased pedestrian volumes
- Public safety and operations of emergency services



Bicycle and pedestrian routes and circulation



Exercise #2 - Opportunities

Participants spoke of changes that would:

- Reconnect Vaughan Mall
- Make pedestrians more important
- Continue Market Street streetscape
- Bicycle and pedestrian routes and circulation
- Connection to water
- Green infrastructure and stormwater engineering
- Generational storytelling







Exercise #2 - Challenges

Attendees then considered the following difficulties:

- Bicycle and pedestrian routes and circulation
 - Future parking garage
- Management of traffic speeds and volumes
- Pedestrian and vehicular conflicts
- Sense of change as drivers enter area
- Street width
- Overcoming Maplewood Avenue as a barrier







Exercise #3 - Streetscape Elements

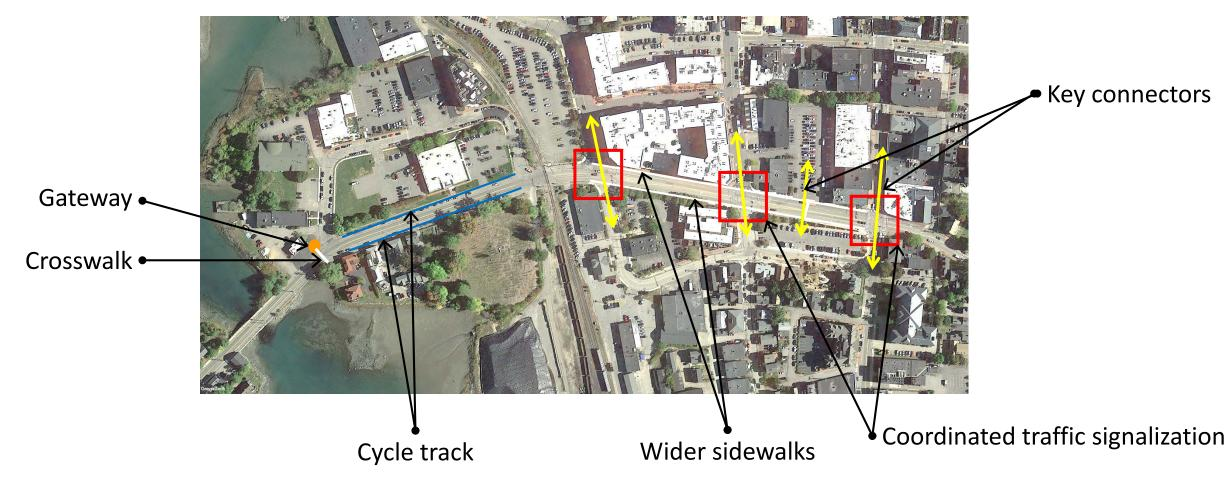
Participants described the following amenities:

- Site furnishings
 - Bench seating
 - Trash and recycling receptacles
 - Bicycle parking
- Public art
 - Interpretative
 - Water feature
- Brick sidewalks
- Wayfinding and signage





Exercise #3 - Considerations for Streetscape Improvements



Developing a Balance

Design Parameters and Needs

- Vehicular traffic 25% increase expected from new development
- Transit COAST and Wildcat
- Bicycle routes City wide network
- Pedestrian circulation Walking to and between destinations
- Historic District Regulatory requirements

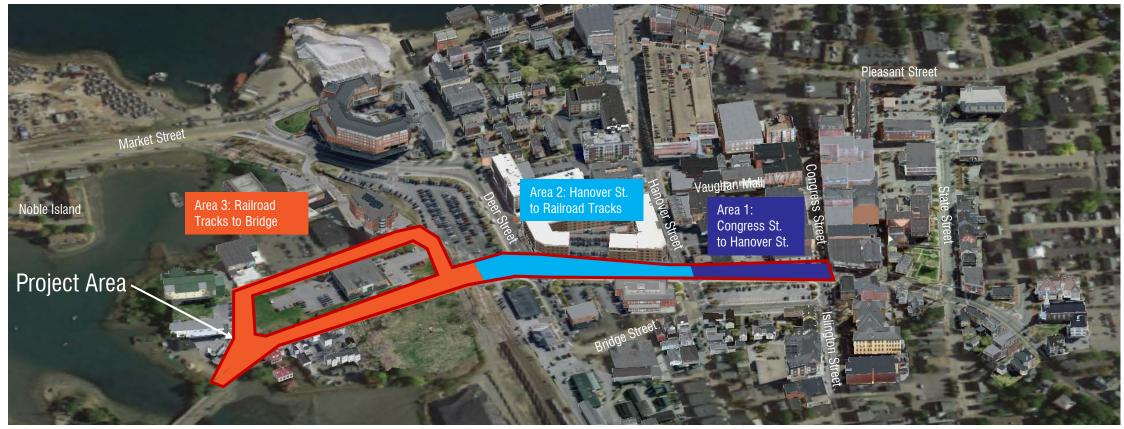






Transportation

Improvement Areas





- Improvements within the public right-of-way
- Coordination with adjacent parcels and projects



Transportation

Roadway Features

Maplewood Avenue:

- All thru lanes 11' wide
- All turning lanes 10' wide
- All bike lanes 5' wide
- Bike lane buffers 2' wide
- Parking spaces 8' x 20'

Vaughan / Raynes Loop:

- Travel lanes 10' wide (2-way alternative)
- Travel lane 20' wide (1-way alternative)
- Parking spaces 8' x 20'

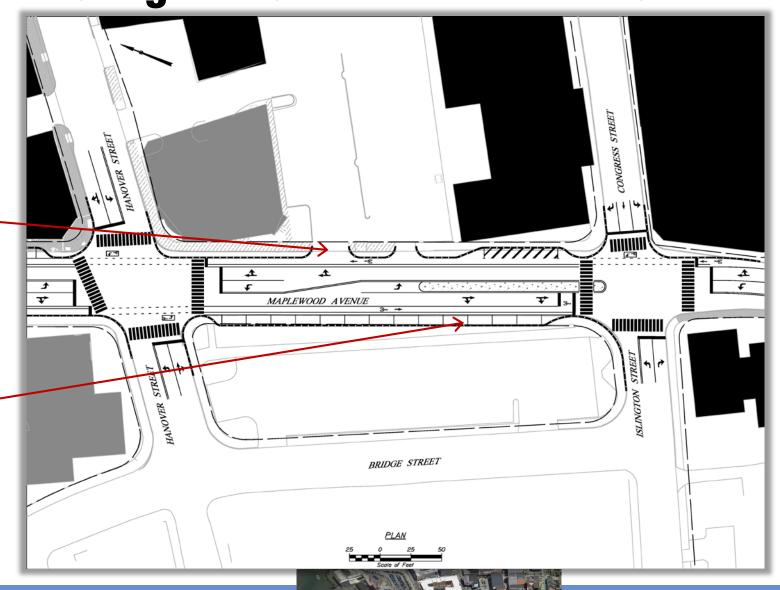


Transportation: Area 1 - Congress Street to Hanover Street

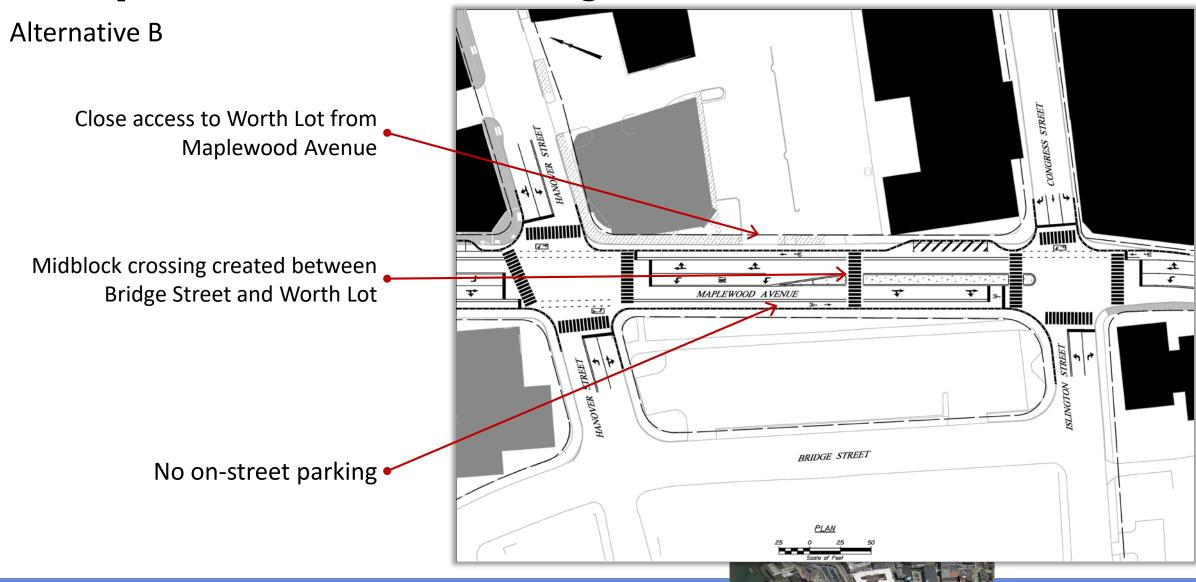
Alternative A

Maintain access to Worth Lot with left turn pocket on Maplewood for uninterrupted flow

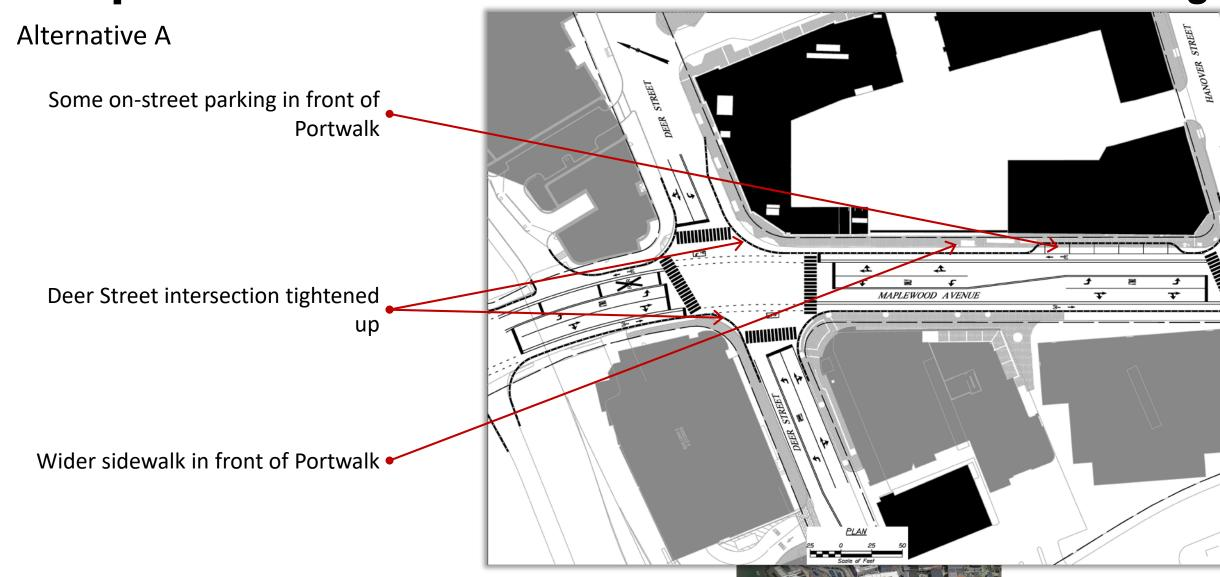
On-street parking or relocated Market Square bus stop on Bridge • Street side



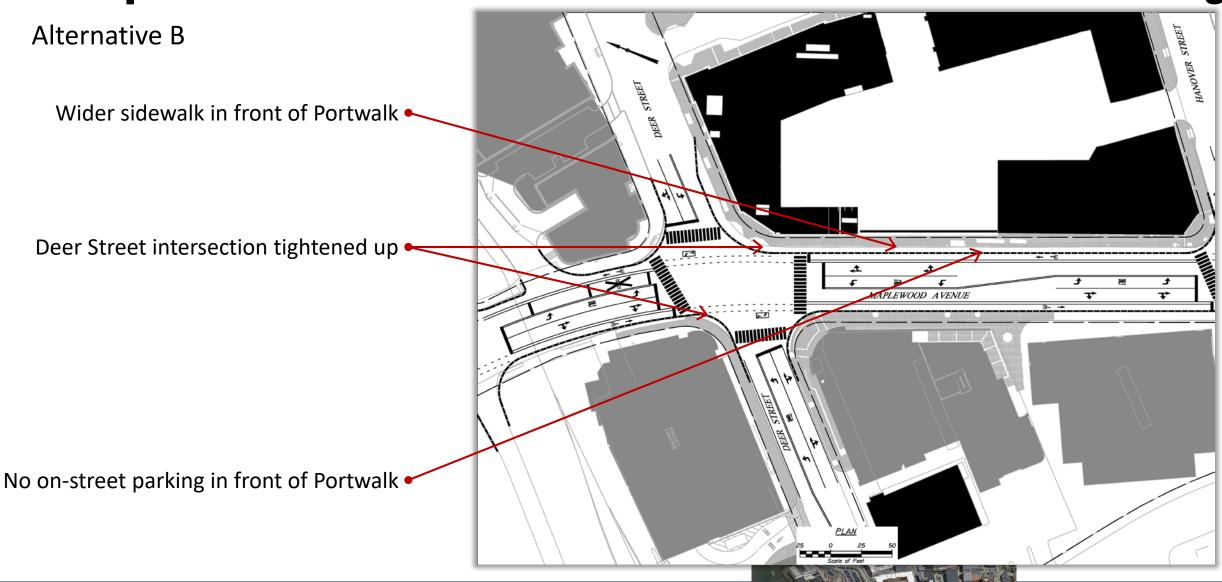
Transportation: Area 1 - Congress Street to Hanover Street



Transportation: Area 2: Hanover Street to Railroad Crossing



Transportation: Area 2 - Hanover Street to Railroad Crossing



Transportation: Area 3 - Railroad Crossing to Bridge

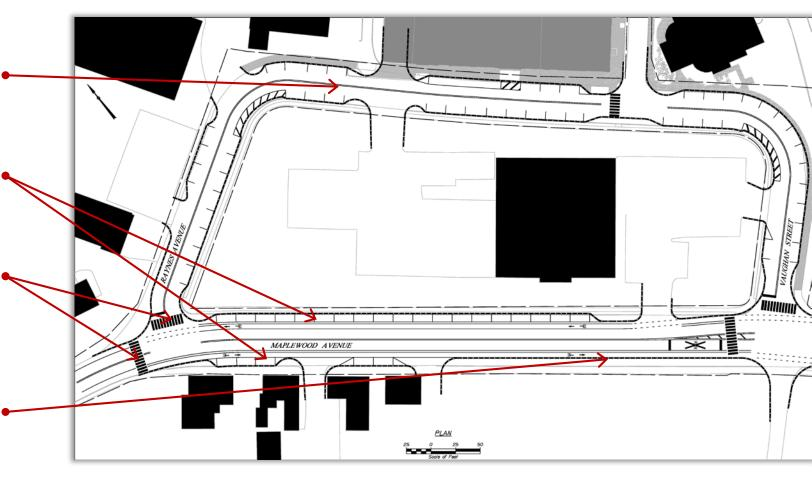
Alternative A

Two-way traffic pattern maintained on Vaughan Street

On-street parking on both sides of Maplewood Avenue

Raynes Avenue intersection tightened up and new crosswalk added

On-street parking removed in front of cemetery





Transportation: Area 3 - Railroad Crossing to Bridge

Alternative B

Two-way traffic pattern maintained on Vaughan Street On-street parking on Northerly side only of Maplewood Avenue Raynes Avenue intersection tightened up and new crosswalks added



Transportation: Area 3 - Railroad Crossing to Bridge

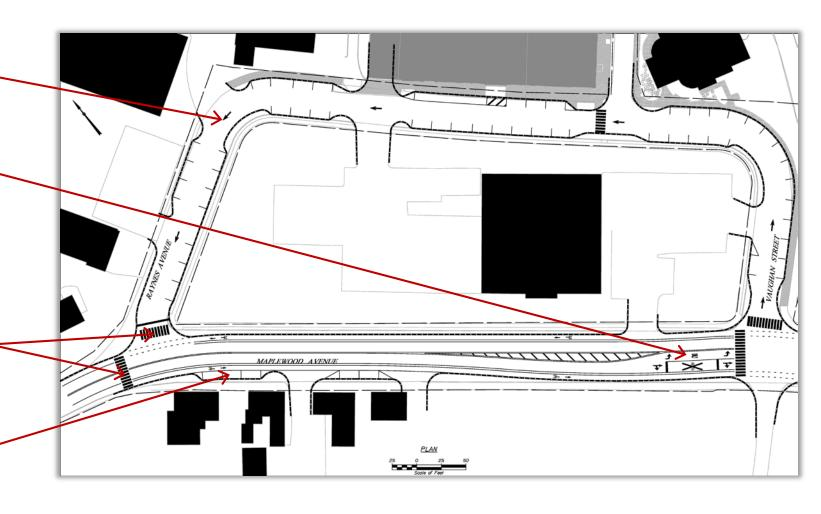
Alternative C

One-way traffic pattern on Vaughan Street / Raynes Avenue loop

Entry at Vaughan Street with dedicated left turn lane

Raynes Avenue intersection tightened up and new crosswalks added

On-street parking on Southerly side only of Maplewood Avenue





Character Theme – Standard Elements





Wayfinding and signage



Bicycle parking racks



Parking kiosk



Trash and recycling receptacles



Character Theme – Portsmouth Downtown

- Broad and narrow sidewalks
- Limited street trees
- Modest relationship of materials
- Brick pavement in simple pattern










Character Theme – Portsmouth Downtown

Paving

- Granite bands in wide areas
- Brick in simple pattern









Character Theme – Portsmouth Downtown

Landscape

- Mix of native and non-native plant species
- Raised tree pits with grating
- Flush tree pits with granite border









Character Theme – Portsmouth Downtown

Lighting: Colonial Style



Street Furniture

- Steel Bench
- Granite seating
- Granite bollards









Character Theme – Portsmouth Downtown



Character Theme – Portsmouth Downtown



Character Theme – Modified Downtown

- Less hardscape, more landscape
- Simple application of materials









Character Theme – Modified Downtown

Paving

- Brick bands with concrete sidewalk
- Simple pattern of brick paving in accent areas
- Concrete sidewalk with uniform scoring pattern









Character Theme – Modified Downtown

Landscape

- Informal plantings of native plant material
- Raised planters with granite curb
- Flush tree pits with brick surround









Character Theme – Modified Downtown

Lighting: Shepard's Crook



Street Furniture

- Wood bench similar to other downtown benches
- Seating incorporates granite and wood







Character Theme – Modified Downtown



Character Theme – Modified Downtown



Character Theme – Sustainable / Natural

- Emphasis on native materials
- Emphasis on diverse plantings









Character Theme – Sustainable / Natural

Paving

- Concrete sidewalk with stone or brick accent areas
- Brick paving in special areas
- Concrete sidewalk with uniform scoring pattern










Character Theme – Sustainable / Natural

Landscape

- Informal plantings of native plant material
- Green infrastructure / stormwater management
- Flush tree pits with brick surround










Character Theme – Sustainable / Natural

Lighting: Capped acorn



Street Furniture

- Natural materials
- Possible use of reclaimed wood and stone







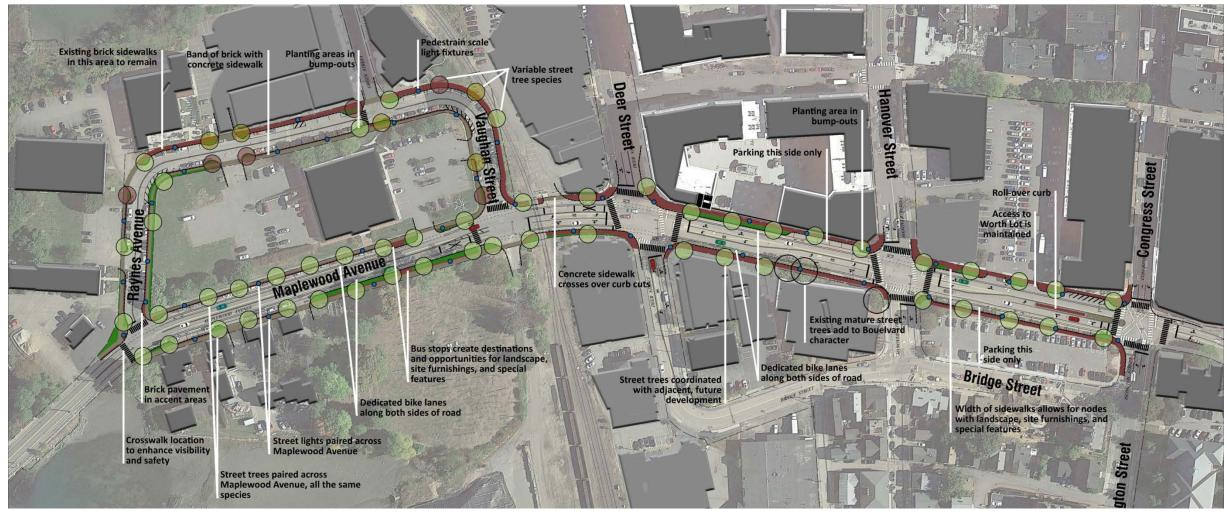
Character Theme – Natural and Sustainable



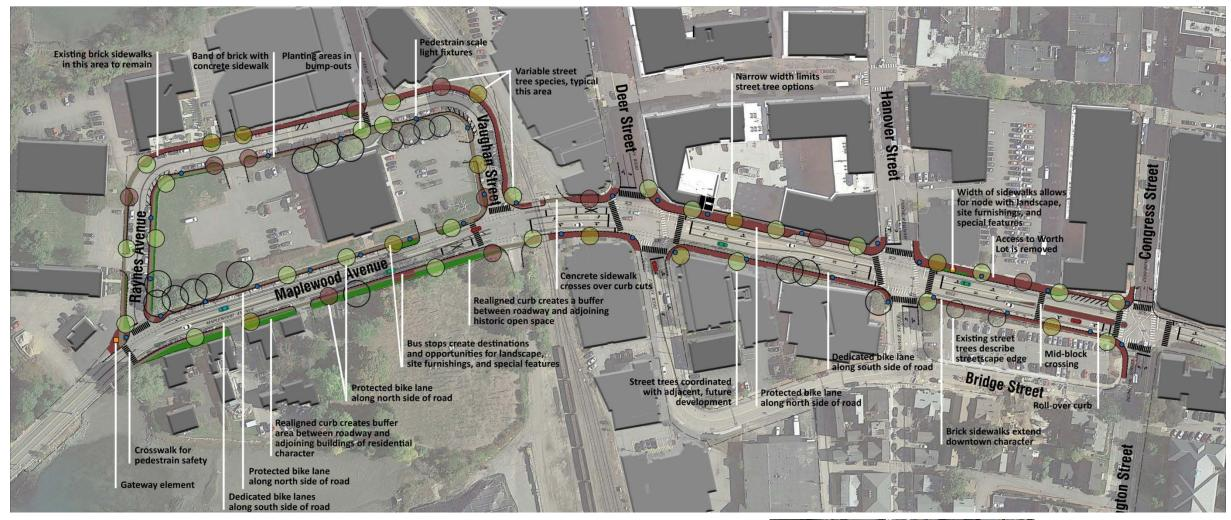
Character Theme – Sustainable / Natural



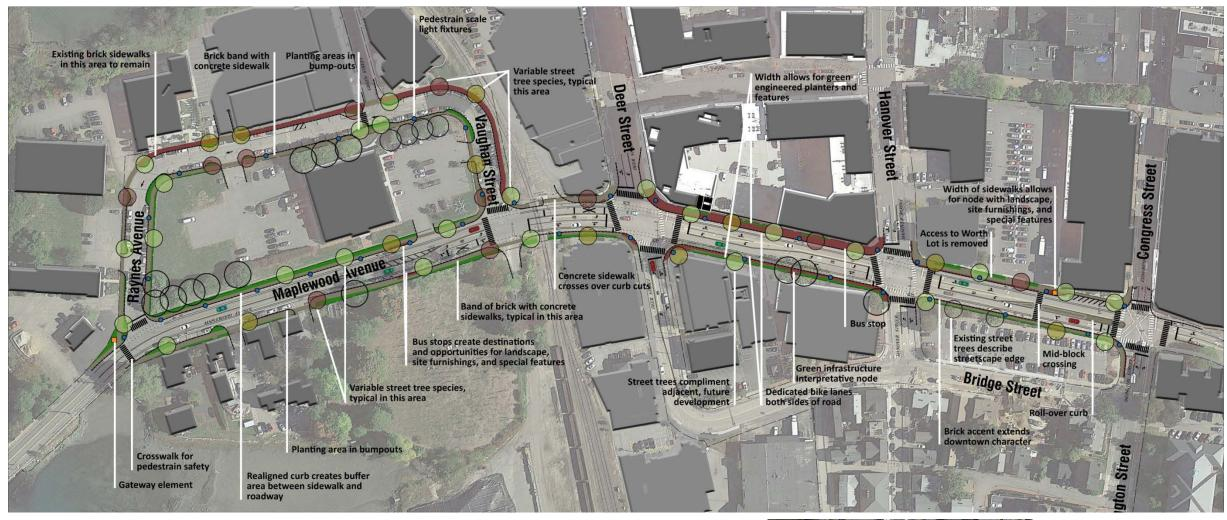
Alternative 1 – Streetscape as Boulevard



Alternative 2 – Streetscape as Urban Transition



Alternative 3 - Natural Transition

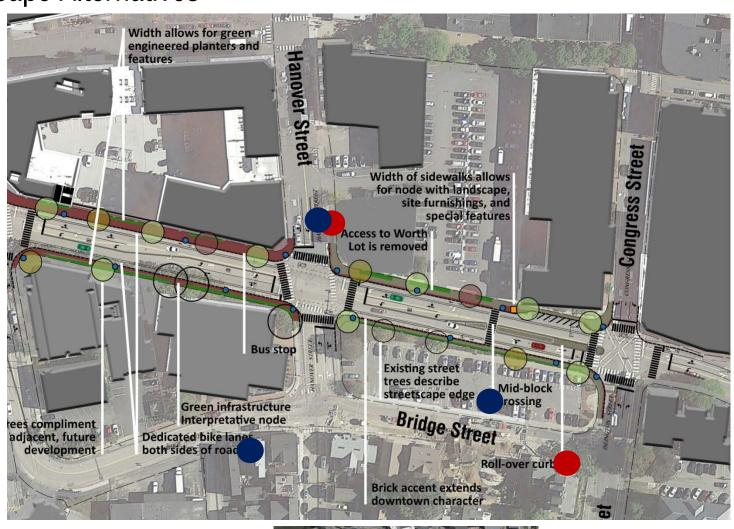


Breakout Groups

Discussion and Feedback on Streetscape Alternatives

Provide us with your thoughts and insights for each alternative:

- One station for each alternative
- On each alternative, cast your votes using eight colored dots:
 - Use a RED dot to designate a dislike
 - Use a Blue dot to designate a like
- Talk to us about each choice you made





Project Schedule

Process and Next Steps

- Project Start September, 2017
- Stakeholder and Public Data Gathering October and November
- Assessment and Development of Alternatives -November / December
- City and Public Review December / January,
 2018
- Preferred Streetscape Concept February

