

HDC MEETING COMMENTS - MAY 22, 2018



PORTSMOUTH PRECEDENTS

- ONE-STORY STOREFRONTS
- Neighborhood Scale
- BRICK / GRANITE
- WOOD CLAPBOARD
- Roof Dormers
- BAY WINDOWS













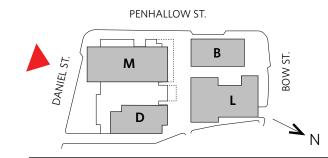




JUNE 13, 2018



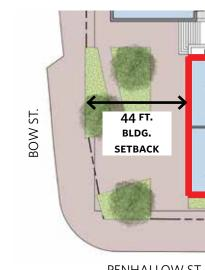
DANIEL STREET ELEVATION



0 25 50 SCALE: 1" = 50'-0"

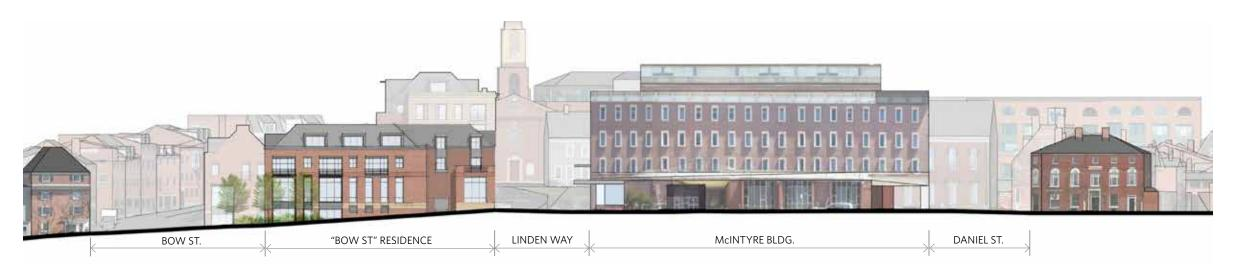
HISTORIC DISTRICT COMMISSION SUBMISSION JUNE 13,2018





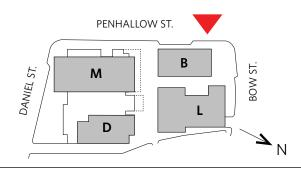
PENHALLOW ST.

Bow Plaza



MAY 22, 2018

PENHALLOW STREET ELEVATION



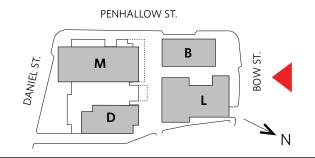
25 SCALE: 1" = 50'-0"

HISTORIC DISTRICT COMMISSION SUBMISSION JUNE 13,2018



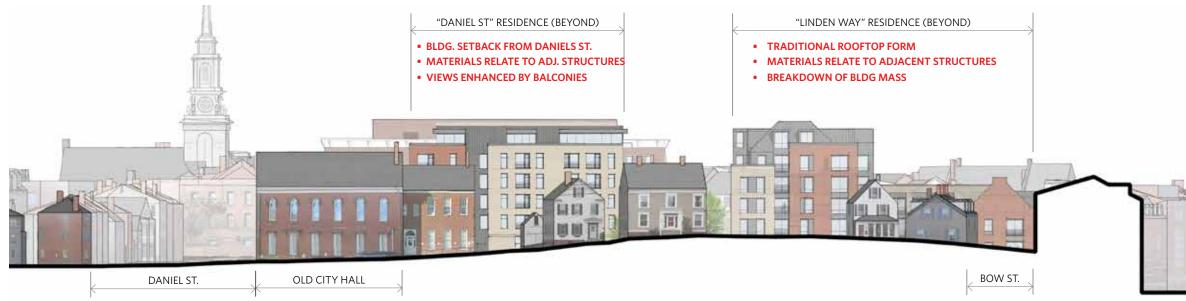


Bow Street Elevation

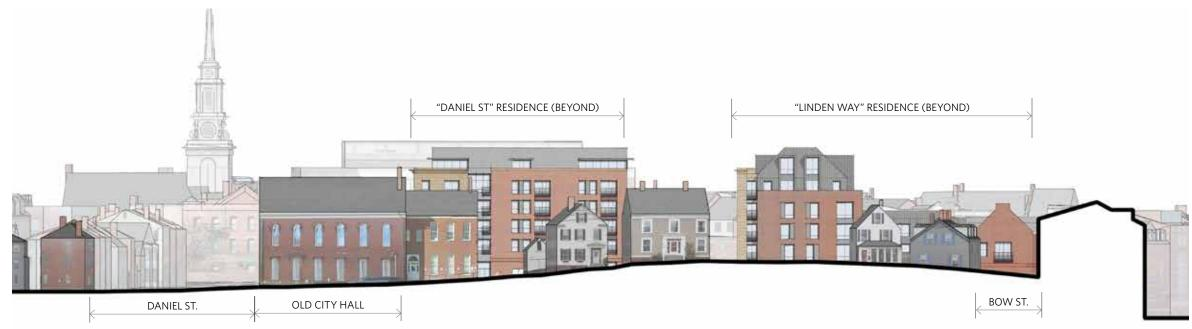


0 25 50 SCALE: 1" = 50'-0"

HISTORIC DISTRICT COMMISSION SUBMISSION JUNE 13,2018

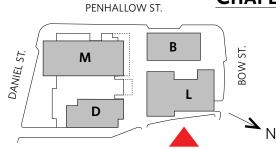


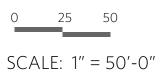
JUNE 13, 2018



MAY 22, 2018

CHAPEL STREET ELEVATION





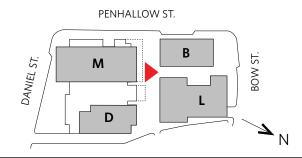
HISTORIC DISTRICT COMMISSION SUBMISSION JUNE 13,2018





MAY 22, 2018

"LINDEN WAY" SOUTH ELEVATION



0 25 50 SCALE: 1" = 50'-0"

HISTORIC DISTRICT COMMISSION SUBMISSION JUNE 13,2018


MATERIAL PALETTE



METAL PANEL AND/OR FIBER CEMENT




PRECAST MASONRY



BRICK MASONRY





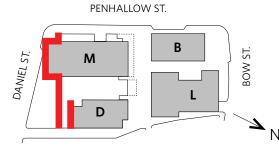








DANIEL STREET ELEVATION



PROPOSED WINDOW



MCINTYRE



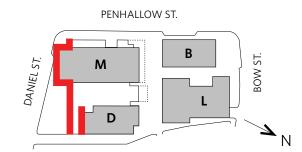
JOSEP LLUIS SERT HOUSE c. 1957

SCALE: 1/32'' = 1'-0''

HISTORIC DISTRICT COMMISSION SUBMISSION JUNE 13,2018



DANIEL STREET ELEVATION



• BRICK FACADE + INSET WINDOW RELATES TO EX. McINTYRE

ALE 1/1/1 1/0/

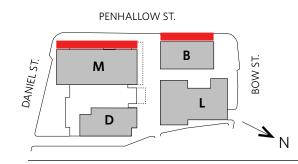
SCALE: 1/16" = 1'-0"

HISTORIC DISTRICT COMMISSION SUBMISSION JUNE 13,2018





PENHALLOW STREET ELEVATION



HISTORIC DISTRICT COMMISSION SUBMISSION JUNE 13,2018



TRADITIONAL ROOFTOP FORM / FEATURES



ONE-STORY STOREFRONT

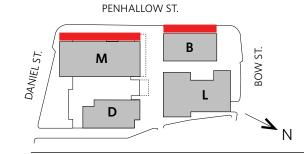


SCALE: 1/32'' = 1'-0''



PENHALLOW STREET ELEVATION

- TRANSPARENCY AT STREET LEVEL
- FACE OF BLDG. SET BACK FURTHER FROM BOW ST.
- TRADITIONAL ROOFTOP FORM + FEATURES



0 5 10 20

SCALE: 1/16" = 1'-0"

HISTORIC DISTRICT COMMISSION SUBMISSION JUNE 13,2018



JUNE 13, 2018



MAY 22, 2018

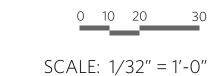




PEDESTRIAN CONNECTION THRU SITE



SITE PERMEABILITY

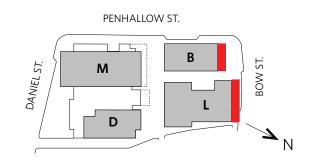


HISTORIC DISTRICT COMMISSION SUBMISSION JUNE 13,2018

PENHALLOW ST.



BOW STREET ELEVATION



- APPROPRIATE SCALE AT STREET LEVEL
- TRANSPARENCY
- ACTIVE STREET LEVEL
- PEDESTRIAN CONNECTION



SCALE: 1/16" = 1'-0"

HISTORIC DISTRICT COMMISSION SUBMISSION JUNE 13,2018



JUNE 13, 2018



MAY 22, 2018





MATERIAL RELATE TO ADJ. STRUCTURE

DANIEL ST.

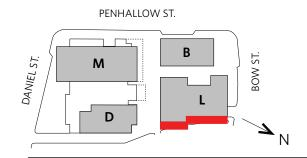
BOW ST.

PENHALLOW ST.

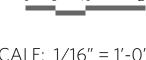
0 10 20 30 SCALE: 1/32" = 1'-0"



"LINDEN WAY" RESIDENCE - NORTH ELEVATION



- TRADITIONAL ROOFTOP FORM
- MATERIALS RELATE TO ADJACENT STRUCTURES
- BREAKDOWN OF BLDG MASS



SCALE: 1/16" = 1'-0"

HISTORIC DISTRICT COMMISSION SUBMISSION JUNE 13,2018



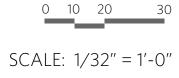
JUNE 13, 2018



MAY 22, 2018



"DANIEL STREET" RESIDENCE - NORTH ELEVATION



HISTORIC DISTRICT COMMISSION SUBMISSION JUNE 13,2018

PENHALLOW ST.



"DANIEL STREET" RESIDENCE - NORTH ELEVATION

PENHALLOW ST.

B

B

N

- BLDG. SETBACK FROM DANIELS ST.
- MATERIALS RELATE TO ADJ. STRUCTURES
- VIEWS ENHANCED BY BALCONIES



HISTORIC DISTRICT COMMISSION SUBMISSION JUNE 13,2018



JUNE 13, 2018



"LINDEN WAY" - NORTH ELEVATION





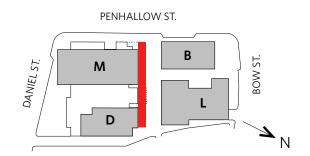
0 10 20 30

SCALE: 1/32'' = 1'-0''

HISTORIC DISTRICT COMMISSION SUBMISSION JUNE 13,2018



"LINDEN WAY" - NORTH ELEVATION



0 5 10 20

SCALE: 1/16'' = 1'-0''

HISTORIC DISTRICT COMMISSION SUBMISSION JUNE 13,2018



JUNE 13, 2018

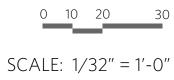


PENHALLOW ST.

BOW ST.

MAY 22, 2018

"LINDEN WAY" SOUTH ELEVATION

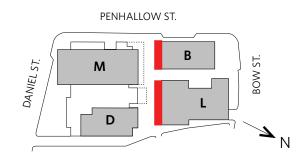


HISTORIC DISTRICT COMMISSION SUBMISSION JUNE 13,2018



"LINDEN WAY" SOUTH ELEVATION

• TRADITIONAL ROOFTOP FORM + FEATURES



• BREAKDOWN OF BLDG MASS

0 5 10 20

SCALE: 1/16" = 1'-0"

HISTORIC DISTRICT COMMISSION SUBMISSION JUNE 13,2018

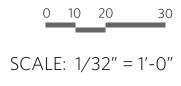


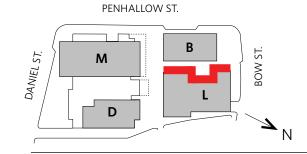
JUNE 13, 2018



MAY 22, 2018

"LINDEN WAY" WEST ELEVATION

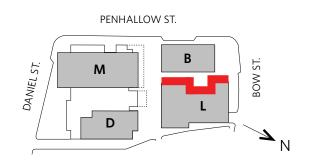




HISTORIC DISTRICT COMMISSION SUBMISSION JUNE 13,2018



"LINDEN WAY" WEST ELEVATION



0 5 10 20

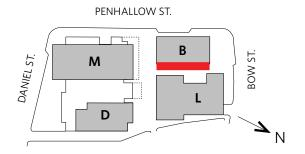
SCALE: 1/16'' = 1'-0''

HISTORIC DISTRICT COMMISSION SUBMISSION JUNE 13,2018



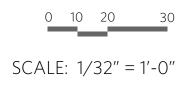
JUNE 13, 2018





MAY 22, 2018

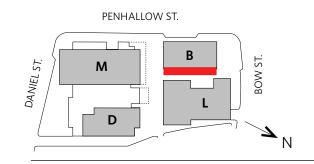
"Bow Street" Residence - East Elevation



HISTORIC DISTRICT COMMISSION SUBMISSION JUNE 13,2018



"Bow Street" Residence - East Elevation

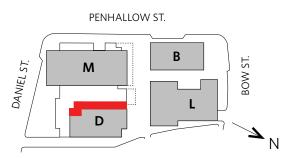


0 5 10 20 SCALE: 1/16" = 1'-0"

HISTORIC DISTRICT COMMISSION SUBMISSION JUNE 13,2018





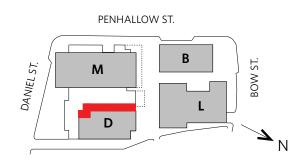


"Daniel Street Residence - South Elevation Above McIntyre

0 10 20 30 SCALE: 1/32" = 1'-0"

HISTORIC DISTRICT COMMISSION SUBMISSION JUNE 13,2018





0 5 10 20

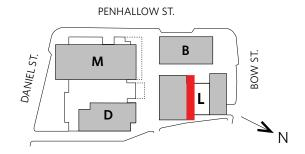
SCALE: 1/16" = 1'-0"

HISTORIC DISTRICT COMMISSION SUBMISSION JUNE 13,2018



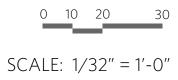
JUNE 13, 2018





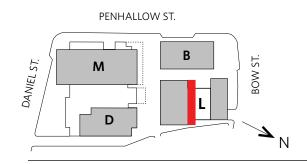
MAY 22, 2018

"LINDEN WAY" RESIDENCE - NORTH ELEVATION (INTERIOR)





"LINDEN WAY" RESIDENCE - NORTH ELEVATION (INTERIOR)



0 10 20 30 SCALE: 1/32" = 1'-0"

HISTORIC DISTRICT COMMISSION SUBMISSION JUNE 13,2018